Beaver Valley Power Station Radiological Emergency Response Plan



Columbiana County, Ohio

Rev 37 2025 Detailed Record of Changes

| PLAN REFERENCE | DESCRIPTION OF CHANGE | PAGE |
|-----------------------|--|----------------------|
| Global | Changed Revision to 37 2025 | ALL |
| Global | Added ESF Classifications | |
| Table of Contents | Adjusted per revisions below | ALL |
| Global | Updated Energy Harbor to Beaver Valley | |
| | Power Station | |
| Global | Updated The State of Ohio Radiological | |
| | Emergency Preparedness (REP) Plan to | |
| | The State of Ohio Radiological | |
| | Emergency Preparedness (REP) Plan | |
| Section I-General 4 f | Updated wording from RRR to RRRR | I-6 |
| Section II Part A | II. A. 1. e Updated wording for American | II-A-1 |
| | Red Cross coordination | |
| Section II Part A | M.2.k. Added CERT to ARC Concept of | II-A-11 |
| | Operations | |
| Section II Part A | Added Response Agencies and | II-A-18 |
| Enclosure 1 | Oganizations | |
| Section II Part C II | Added I. CERT Resources | II-C-1 |
| Section II Part C III | Added I. CERT Tasks and Responsibilities | II-C-2 |
| Section II Part F VII | Communication with Medical units, added | II-F-2 |
| | wording or cellular phones | |
| Section II Part H | Added CERT under 2. Alert | II-H-12 |
| Enclosure 5 | | |
| Section II Part J | Updated Census 2020 ETE information | II-J-3, 4,13, and 17 |
| Section II Part J | Updated EPA-400-R-92-001 for more | II-J-23 |
| Enclosure 7 | documentation, Added Child Thyroid dose | |
| Section II Part J | E. Protective Action Guides, Added 5 rem | II-J-25 |
| Enclosure 7 | CDE Child Thyroid | |
| Section II Part J | Added State EOC-ESF-10 under Guidance | II-J-31 & 32 |
| Enclosure 7 | for Controlling dose | |
| Section II Part J | Added new support ambulance services | II-J-47 |
| Enclosure 15 | | |
| Section II Part L | Updated bed capacity | II-L-1 |
| Section II Part N | Updated Drill Table | II-N-7 |
| Section II Part O | Added CERT to Support organizations for | II-O-7 |
| | training | |
| Section II Part P | Updated ARC Titles | II-P-3 |
| | | |
| | | |
| | | |
| | | |
| | | |
| | ı | |

CERTIFICATION

This, the Columbiana County, Beaver Valley Power Station Radiological Emergency Response Plan, will be activated, in the event an Incident/Emergency occurs at BVPS.

This plan is certified as being current as of December 18, 2024, and is supported by related Standard Operating Guidelines (SOGs). The plan and its attendant SOG's are reviewed on an annual basis and have been revised as necessary.

All plan holders of record will be provided with copies of any revisions as they are compiled and made available for distribution.

In witness whereof, we have hereunto set our hands this <u>18th</u> day of, December 2024 A.D.

Mike Halleck, President

Som Weisle

Columbiana County Commissioner

Tim Weigle

Columbiana County Commissioner

Roy Paparodis

Columbiana County Commissioner

Director, Columbiana County Emergency Management Agency

| TAB I. | | CONTENTS ERAL | I-1 |
|-----------|----------|--|--------------------|
| ١. | A. | Background | I-1 |
| | Д. В. | Assumptions | I-2 |
| | C. | Scope | I-2 |
| | D. | Purpose | l-2 |
| | | Methods of Accomplishment | l-2 |
| | F. | Authority | I-6 |
| II. | | RGENCY RESPONSE ORGANIZATIONS | |
| | A. | Emergency Response Organizations | II-A-1 |
| | | I. Purpose | II-A-1 |
| | | II. County Organizations | II-A-1 |
| | | A. County EMA Director | II-A-1 II-A-3 |
| | | B. Sheriff's DepartmentC. County Engineer | II-A-3 II-A-4 |
| | | D. Agriculture Services | II-A-4 II-A-5 |
| | | E. Department of Job and Family Services | II-A-5 |
| | | F. County Commissioners | II-A-6 |
| | | G. City of East Liverpool | II-A-7 |
| | | H. General Health District | II-A-7 |
| | | I. Fire Departments | II-A-8 |
| | | J. Public Information Officer | II-A-9 |
| | | K. Transportation Officer | II-A-9 |
| | | L. Mental Health & Recovery Board | II-A-10 |
| | | M. American Red Cross | II-A-10 |
| | | N. Columbiana County School Services | II-A-11 |
| | | O. Radiological Officer | II-A-11 |
| | | P. Law Enforcement Services Officer | II-A-12 |
| | | Q. Emergency Medical Services Officer | II-A-12 |
| | | III. State Organizations | II A 40 |
| | | A. Department of Public Safety | II-A-13 II-A-13 |
| | | B. Adjutant General's DepartmentC. Department of Health | II-A-13 |
| | | D. Environmental Protection Agency | II-A-13 |
| | | E. Ohio Department of Agriculture | II-A-14 |
| | | F. Department of Transportation | II-A-14 |
| | | G. Department of Natural Resources | II-A-14 |
| | | H. Department of Job and Family Services | II-A-14 |
| | | Public Utilities Commission | II-A-15 |
| | | J. Department of Insurance | II-A-15 |
| | | K. Attorney General's Office | II-A-15 |
| | | L. Department of Mental Health | II-A-15 |
| | | | |

| | IV. Federal Organizations A. Federal Emergency Management Agency B. U.S. Department of Agriculture C. U.S. Environmental Protection Agency D. U.S. Department of Energy E. U.S. Nuclear Regulatory Commission F. U.S. Department of Health and Human Services G. U.S. Department of Commerce (DOC) H. U.S. Dept. of Defense (DOD) I. U.S. Depart. of Housing /Urban Dev. J. U.S. Department of Interior K. U.S. Department of Transportation L. National Communications System M. U.S. Department of Homeland Security | II-A-15 II-A-15 II-A-16 II-A-16 II-A-16 II-A-16 II-A-16 II-A-17 II-A-17 |
|----|--|--|
| | V. Utility | II-A-17 |
| | Enclosure 1 Response Agencies and Responsibility Chart Basic State Plan Summary Enclosure 2 Emergency Response Agency Interrelations | II-A-18 II-A-20 |
| B. | On-Site Emergency Organization I. Purposes of BVPS emergency response facilities II. Emergency response facilities | II-B-1 II-B-1 |
| C. | Emergency Response Support and Resources I. Purpose II. Resources III. Tasks and Responsibilities A. Local Fire Departments B. Local Police Departments C. Local Hospitals D. Local Schools E. Ambulance Services F. Special Facilities G. American Red Cross H. Amateur Radio I. Comm. Emer. Response Team (CERT) IV. Sources of Additional Assistance V. Representation at the Emergency Operations Facility VI. Resources in Support of Federal Response Map of Facilities Supporting Response Agencies | II-C-1 II-C-1 II-C-1 II-C-2 II-C-2 II-C-2 II-C-2 II-C-2 II-C-3 II-C-3 II-C-3 II-C-3 |
| D. | Emergency Classification System I. Purpose II. Classification (Description) | II-D-1 II-D-1 |

| | III. Action Levels/StepsIV. Response Agency Actions | II-D-1 II-D-2 |
|----|---|--|
| E. | Emergency Notification Methods and Procedures I. Purpose II. Tasks and Responsibilities III. Methods of Notification IV. Public Warning Enclosure 1 Initial Notification Form Enclosure 2 Follow-up Notification Form Enclosure 3 Nuclear Incident Notification Flow | II-E-1 II-E-1 II-E-2 II-E-3 II-E-5 II-E-6 II-E-9 |
| | Enclosure 4 EAS Messages Message A Test Message B Limited Precautionary Action Message C Sheltering Required Message D Evacuation Required Message F Inadvertent Siren Activation Message I School Evacuation Message J Situation Specific Information Enclosure 5 ENS/IPAWS Concept of Operations | II-E-10 II-E-11 II-E-12 II-E-16 II-E-17 II-E-18 |
| F. | Emergency Communications I. Purpose II. EOC Communications Center III. Communications System IV. Twenty-Four (24)-Hour Notification/ Communication V. Communication with Contiguous Counties VI. Communications with Federal Agencies VII. Communications with Medical Units | II-F-1 II-F-1 II-F-1 II-F-2 II-F-2 II-F-2 |
| | VIII Communications System Augmentation IX. Testing of Communications Systems X. Activation and Manning of EOC XI. Communications among Response Organization XII. Communications among Medical Providers Enclosure 1 Communications Chart Enclosure 2 Notification Chart Enclosure 3 Communications Equipment List | II-F-3 II-F-3 II-F-3 II-F-3 II-F-4 II-F-5 II-F-6 |
| G. | Public Information I. Purpose II. Tasks and Responsibilities III. Procedures IV. Facilities V. News Releases VI. General Public Information and Education | II-G-1 II-G-1 II-G-1 II-G-3 II-G-3 |

| | Enclosure 1 Annual EPI Mailer Enclosure 2 Transient Brochure/Sign | II-G-6 II-G-8 |
|----|---|---|
| H. | I. Purpose II. Emergency Operations Center III. Radiological Equipment IV. Field Monitoring Enclosure 1 EOC Organization Enclosure 2 EOC Floor Plan Enclosure 3 Radiological Monitoring Stations and Equipment Enclosure 4 Emergency Supplies and Equipment Enclosure 5 Activation & Manning of County EOC Enclosure 6 EOC Equipment, Displays & Functions Enclosure 7 Reception Center, EWDC Inventory | II-H-1 II-H-4 II-H-5 II-H-6 II-H-7 II-H-8 II-H-10 II-H-11 II-H-13 |
| I. | Accident Assessment I. Purpose II. Objectives III. Responsibilities IV. Procedures | - -1 - -1 - -1 - -3 |
| J. | Protective Response I. Purpose II. Responsibilities III. Methods of Accomplishment IV. Protective Actions - Implementation V. Additional Support Enclosure 1 Evacuation Routes Enclosure 2 Reception Centers Enclosure 3 Available Care Centers Enclosure 4 Medical Facilities Enclosure 5 Evacuation Subareas Enclosure 6 Sources of Information Enclosure 7 Protective Action Guidance Enclosure 8 Siren Locations Enclosure 9 Emergency Worker Assignment Dose Enclosure 10 reserved for future use Enclosure 11 Siren Locations Columbiana County Enclosure 12 Traffic Evacuation Routes Enclosure 13 School Location and Population Enclosure 14 Hospital and Nursing Home Location Enclosure 15 Evacuation resources for schools Enclosure 16 Access Control Points Enclosure 18 10 Mile Monitoring Locations Enclosure 19 KI Distribution | II-J-1 II-J-1 II-J-1 II-J-5 II-J-10 II-J-11 II-J-14 II-J-16 II-J-18 II-J-19 II-J-22 II-J-23 II-J-35 II-J-36 II-J-37 II-J-38 II-J-39 II-J-44 II-J-44 II-J-44 II-J-45 II-J-53 II-J-53 II-J-54 II-J-57 |

| | Enclosure 20 Ability to monitor 20% population | II-J-58 |
|----|---|--|
| K. | Radiological Exposure Control I. Purpose II. Responsibilities III. Dosimetry Equipment IV. Monitoring Equipment V. Methods of Accomplishment VI. Guidelines for Contamination Screening VII. Threshold doses for health effects Enclosure 1 Dosimetry Report Form Enclosure 2 Decontamination Stations Enclosure 3 Evacuee Registration Form Enclosure 4 Radiation Decontamination Records Personnel Monitoring Record Equipment Decontamination Record Property Receipt Form Enclosure 5 Monitoring Equipment Check Enclosure 6 Surveying and Decon Procedures VIII. General Public Vehicle Mon/Dec Post Accident IX. Procedure For Emergency Vehicle Mon/Dec X. Vehicle Screening Guidance | II-K-1 II-K-1 II-K-2 II-K-2 II-K-4 II-K-7 II-K-8 II-K-14 II-K-15 II-K-16 II-K-17 II-K-18 II-K-19 II-K-23 II-K-23 II-K-28 II-K-29 |
| L. | Medical and Public Health Support I. Purpose II. Medical Facilities III. Evaluation of Radiation Exposure IV. Transportation V. Nursing Homes and Health Care Facilities | II-L-1 II-L-1 II-L-2 II-L-2 II-L-2 |
| M. | Recovery/Re-Entry and Post Accident Operations I. Purpose II. Overview III. Relocation, Re-entry, Return, Recovery | II-M-1 II-M-1 II-M-2 |
| N. | Exercises and Drills I. Purpose II. Criteria III. Drills IV. Evaluation Enclosure 1 Test Exercise Checklist Enclosure 2 Test Exercise Scenario Enclosure 3 Drill Frequency Requirements | II-N-1 II-N-2 II-N-3 II-N-4 II-N-6 II-N-7 |
| O. | Radiological Response Training I. Purpose | II-O-1 |

| | II. Tasks and Responsibilities III. Procedures IV. State Training Programs V. BVPS Training VI. Types of Training Enclosure 1 Training Requirements | II-O-1 II-O-1 II-O-2 II-O-2 II-O-5 |
|------|---|--|
| | P. Planning, Development, Review and Distribution I. Purpose II. Authority III. Responsibility IV. Organization for Emergency Response Planners V. Plan Update and Distribution VI. Training of Planner Personnel Enclosure 1 Distribution List | II-P-1 II-P-1 II-P-1 II-P-1 II-P-2 II-P-3 |
| III. | LETTERS OF AGREEMENT | III-1 |
| IV. | COLUMBIANA COUNTY AGENCY SUMMARY | IV-1 |
| V. | NUREG 0654 CROSS REFERENCE INDEX | V-1 |
| VI. | SUPPORTING PROCEDURES AND DOCUMENTS | VI-1 |

A. BACKGROUND

- The Beaver Valley Power Station (BVPS) is located in Northwestern Beaver County, Pennsylvania, immediately on the Ohio River and within five miles of the Ohio-Pennsylvania border.
- 2. The primary hazard consideration for this facility lies in the potential release of radioactive materials from an incident within the power station.
- 3. The total number of reactor hours of experience in the United States provides data showing a radioactive material release that would endanger the civil populace has:
 - a. Not occurred.
 - b. Has a very low probability of occurrence.
 - c. Could cause protective actions to be taken that would include access control, sheltering, respiratory protection, and/or evacuation.
- 4. Local government in Columbiana County has had experience in various types of emergency response actions over the years to include evacuation of residents during floods, landslides, heavy blizzards, and hazmat incidents. This experience factor forms a realistic basis for response plans should an incident occur at the BVPS that would force the evacuation of local residents.
- 5. The Deputy Director may perform all functions of the EMA Director in their absence or if directed.

B. ASSUMPTIONS

- 1. A radiological emergency can arise from the conduct of operations at the Beaver Valley Power Station ranging from a minor release of radioactive material within the station site to a major release of material in the worst possible scenario.
- 2. Ohio State governmental agencies will respond to assist the Columbiana County government on an "on-call basis," to perform responsibilities assigned in "The Ohio Radiological Emergency Preparedness Plan".
- 3. Local governmental agencies will respond as required to fulfill responsibilities for public safety.
- 4. The BVPS will comply with the notification process including the provision of essential information to local governments as to magnitude of release; areas affected, and recommended actions.

I-1 Rev 37

C. SCOPE

- 1. This plan will embrace all involved agencies that are capable of responding to radiation incidents involving BVPS.
- 2. It designates the tasks, responsibilities, and methods of accomplishment required for these agencies to fulfill their assignments.

D. PURPOSE

Columbiana County governmental agencies (county, city, village, and township) will act to insure the public health and safety of the populace in the event of an emergency at the Beaver Valley Power Station.

E. <u>METHODS OF ACCOMPLISHMENT</u>

1. Notification

- a. In the event of an incident at the BVPS, which may involve an offsite radiation hazard, the Columbiana County Sheriff's Dispatcher will be notified by the BVPS Control Room. The Sheriff's Dispatcher will then notify the County EMA Director who will begin notification procedures for all other agencies of government with emergency responsibilities. The County Sheriff's Dispatcher is manned 24 hours located at 8473 County Home Road, Lisbon and is the County's primary notification point.
- b. Minimum information for primary response agencies must include an estimate of the areas which may be affected. Additionally, alerting and notification information should provide primary response agencies with enough information to permit assessment of the magnitude, nature, and consequences of the incident.

2. Direction and Control

- a. In the event of an emergency involving the BVPS, which may require governmental participation, the following "chain of command" will be observed:
 - 1) President, Columbiana County Board of Commissioners.
 - 2) Remainder, Columbiana County Board of Commissioners.
 - 3) Columbiana County EMA Director.
 - 4) Sheriff, Columbiana County.
- b. The Columbiana County direction and control of emergency operations during an accident associated with Beaver Valley Power Station will be

I-2 Rev 37

- maintained from the Columbiana County Emergency Operations Center (EOC) located at 215 South Market St. Lisbon, Ohio.
- c. The Columbiana County EOC is capable of operating on a 24-hour-per-day basis for an extended period of time during an emergency.
- d. The President of the Columbiana County Board of Commissioners has the overall responsibility for the protection of the health, safety, and welfare of residents of the County. The Board of Commissioners has appointed an Emergency Management Agency Director to coordinate the emergency operations of the County government. The Director serves as the Chief of Staff for emergency operations for the Columbiana County Board of Commissioners.

3. Concept of Operations

- Initial and subsequent notification will be made to Columbiana County by the Beaver Valley Power Station according to procedures detailed in Section II E, Emergency Notification of this Plan.
- b. The President of the Columbiana County Board of Commissioners is responsible by law for emergency preparedness operations. The County Emergency Management Agency Director has been designated to serve as the chief of staff in all emergency situations.
- c. Recommendations for protective response will be made by the licensee and the Governor of Ohio to the President of the Board of Commissioners. Columbiana County will evaluate these recommendations and will formulate the Protective Action Decision to be taken and method for implementation.
- d. Prior to their implementation the Protective Action Decisions will be coordinated between Columbiana, Beaver, and Hancock Counties to ensure that actions are consistent and workable for the entire affected area.
- e. County EOC operations specific to emergency action levels is reviewed annually and agreed upon with BVPS. A summary of actions taken:

(See SOG-1)

1) UNUSUAL EVENT

- a) Incoming message is received and logged at the County Sheriff's Dispatcher.
- b) EMA Director is notified by the Sheriff's Dispatcher.
- c) Columbiana County EOC receives a fax copy of the Initial Notification Form.

I-3 Rev 37

- d) EMA Director makes confirmation call to Ohio EMA and the Sheriff's Dispatcher.
- e) The Sheriff's dispatcher or EMA Director notifies Commissioners, Sheriff, and the East Liverpool Dispatch.

2) **ALERT**

- a) Incoming message is received and logged at the County Sheriff's Dispatcher.
- b) EMA Director is notified by the Sheriff's Dispatcher.
- c) Columbiana County EOC receives a fax copy of the Initial Notification Form.
- d) EMA Director notifies Ohio EMA and confirms with the Sheriff's Dispatcher.
- e) The Sheriff's dispatcher or EMA Director notifies Commissioners, Sheriff, and the East Liverpool Dispatch. The EOC staff are notified and mobilized as appropriate to the situation.
- f) When representatives from the following emergency response organizations arrive: EMA Director, Sheriff/ <u>ESF-13</u>, Fire Services/ <u>ESF-4</u>, and <u>Health Medical/ ESF-8</u>, arrive the EOC is considered Operational.
- g) Schools, hospitals, nursing homes, registered daycare, and industries in the affected areas are notified and requested to implement emergency procedures appropriate to the situation. If school is not in session, consideration should be given to canceling school in the county for the following day.
- h) The public alert/notification system is brought to a standby status.
- i) The notification of support organizations is confirmed.

3) SITE AREA EMERGENCY

- a) Incoming message is received and logged at the County Sheriff's Dispatcher.
- b) EMA Director is notified by the Sheriff's Dispatcher.
- c) Columbiana County EOC receives a fax copy of the Initial Notification Form.
- d) EMA Director notifies Ohio EMA and confirms with the Sheriff's Dispatcher.
- e) The Sheriff's Dispatcher notifies East Liverpool Dispatcher and County Officials (if not already notified).
- f) EMA Director calls East Liverpool Safety Services Director with initial and follow-up information.
- g) The County Board of Commissioners and all EOC staff personnel are notified or updated.
- h) County EOC is Fully Activated along with communications.

I-4 Rev 37

- Representatives of emergency response organizations including fire departments/<u>ESF-4</u>, ambulance associations/<u>ESF-8</u> and transportation/<u>ESF-1</u> providers are notified and requested to mobilize and brief their emergency forces.
- j) Schools, hospitals, nursing homes, registered daycare, and industries in the affected areas are notified and requested to implement emergency procedures appropriate to the situation. If school is not in session, consideration should be given to canceling school in the county for the following day.
- k) If determined to be necessary, the public alert/notification system is activated. This will include supplementary alert/notification coverage and broadcast of emergency messages to the public.
- Notification of support organizations and the activation of their facilities are confirmed.
- m) Resource requirements are reported to the County EOC. County resource requirements will be reported to the State.

4) **GENERAL EMERGENCY**

- a) Incoming message is received and logged at the County Sheriff's Dispatcher.
- b) EMA Director is notified by the Sheriff's Dispatcher.
- c) Columbiana County EOC receives a fax copy of the Initial Notification Form.
- d) EMA Director notifies Ohio EMA and confirms with the Sheriff's Dispatcher.
- e) The Sheriff's Dispatcher notifies East Liverpool Dispatcher and County Officials (if not already notified).
- f) EMA Director calls East Liverpool Safety Services Director with initial and follow-up information.
- g) County EOC is fully activated along with all communications.
- h) The County Board of Commissioners and all EOC staff personnel are notified or updated.
- Representatives of emergency response organizations including fire departments/<u>ESF-4</u>, ambulance associations/<u>ESF-8</u> and transportation/<u>ESF-1</u> providers are notified and requested to implement SOG and brief their emergency forces.
- j) Schools (if in session), hospitals, nursing homes and industries in the affected areas are notified and requested to implement emergency procedures appropriate to the situation. If school is not in session, consideration should be given to canceling school in the county for the following day.

I-5 Rev 37

- k) If determined to be necessary, the public alert/notification system is activated. This will include supplementary alert/notification coverage and broadcast of emergency messages to the public.
- Notification of support organizations and the activation of their support facilities are confirmed.
- m) Traffic Control Points begin operation.
- n) If determined to be necessary, implement protective actions, which could include access control, sheltering and/or evacuation.
- o) Resource requirements are reported to the County EOC. County resource requirements will be reported to the State.
- f. Reentry, Return, Reoccupancy and Recovery activities will be initiated when the State Ingestion Zone Recovery Reentry Assessment Group (IZRRAG) and Columbiana County have established a restricted zone following deposition of radiological materials. Activities will begin once the County and State have assurance of stable plant conditions. (See Section II-M "Relocation, Reentry and Post-Accident Operations".)

F. AUTHORITY

Authority for the Columbiana County Radiological Emergency Response Plan for the Beaver Valley Power Station (BVPS).

1. Sources of Authority

Authorities for the Radiological Emergency Response Plan of Columbiana County are contained in the following Federal, State, and Columbiana County sources:

2. Federal Authority

- a. Title V. Public Law 93-288.
- b. Rules and Regulations, NRC: 10 CFR Part 50 Appendix E.
- c. Environmental Protection Agency-EPA-400-R-92-001, Manual of "Protective Action Guides and Protective Actions for Nuclear Incidents", May 1992.
- d. NUREG-0396 EPA 520/1-78-016 "Planning Basis for the Development of State and Local Government Radiological Emergency Response Plans in Support of Light Water Nuclear Power Plants", December 1978.
- e. NRC / FEMA NUREG-0654 / FEMA-REP-1 Rev-2, December 23, 2019.
- f. Department of Homeland Security/Federal Emergency Management Agency. Docket ID FEMA-2004-004. Federal Registry-Vol.73, No.149-2008.

3. State of Ohio Authority

Executive Order of the Governor, June 17, 1978, pertaining to State agencies, Ohio Revised Code Sections: 5502.21 through 5502.99.

I-6 Rev 37

Section 3 of Article XVIII of the Ohio Constitution.

4. Columbiana County Authority

Columbiana County Board of County Commissioners Resolution authorizing the Columbiana County Disaster Services Agency (now Columbiana County Emergency Management Agency) to act in and for the County as the lead agency for the development and implementation of the Columbiana County Emergency Response Plan in support of the Beaver Valley Power Station.

I-7 Rev 37

I-8 Rev 37

EMERGENCY RESPONSE ORGANIZATION

I. <u>Purpose</u>

This Section will identify primary organizations participating in a response to a radiological emergency at the Beaver Valley Power Station (BVPS). It will summarize the individual responsibilities for specific emergency response functions and the basic structure for the County's emergency response effort, Ref: Enclosure 2, this section. All incoming emergency response and resources will incorporate according to this plan and all operating guides or according to direction from Columbiana County EMA.

NOTE: Anywhere in this document when referencing the Senior Official in an organization it is also implied the Subordinate Official or Designee.

II. Organizations (County)

- A. Columbiana County Emergency Management Director
 - 1. TASKS AND RESPONSIBILITIES
 - a. Maintains readiness of the County Emergency Operations Center and recruits and trains primary and backup staff members to ensure 24-hour operations capability. Refer to County Resource Manual.
 - b. Will conduct end-of-shift briefings for incoming staff.
 - c. Coordinate emergency planning with all county agencies to ensure an integrated effort.
 - d. Ensure that a sufficient degree of preparatory training courses is programmed in planning, radiological monitoring and decontamination, and operational procedures for local officials.
 - e. <u>Coordinate with the American Red Cross to predesignate appropriate Care</u> Centers that could be activated in the event of an emergency.
 - f. <u>Coordinate with the Red Cross to</u> maintain a complete list of Care Centers and their capacities to house evacuees via agreements.
 - g. Make prior arrangements with the Red Cross/<u>ESF-6</u>, County School Boards/<u>ESF-1</u>, Department of Job and Family Services/<u>ESF-6</u>, and Health Department/<u>ESF-10</u> for support of evacuees in the Care Centers.
 - h. Assist local authorities in the evacuation of residents within the Emergency Planning Zone of BVPS.
 - Coordinate EMA Emergency Public Information in the 10-mile EPZ to ensure that a complete evacuation information program is available for all residents affected by an incident at BVPS.
 - j. Work with State and local authorities to complete, test, and improve upon County-wide Emergency Warning Plan, Communications Plan.
 - k. Assist local agencies in procuring supplies of required equipment.
 - I. MOUs are reissued on a biennial basis with all Off-Site Response Organizations (ORO)
 - m. Ensure availability of information documents to local residents, transients, and summer residents.

II-A-1 REV. 37

2. CONCEPT OF OPERATIONS

- a. Under guidance of the Columbiana County Commissioners, the Emergency Management Agency is responsible for coordination of county activities during an incident at the BVPS. Using data made available by BVPS, State, and local agencies, the EMA Director will provide the County Commissioners with information necessary for evaluating protective action recommendations. In addition, the EMA Director is responsible for maintenance of the County Radiological Emergency Response Plan and all supportive documents. The Plan and associated SOG's will be reviewed, and necessary changes made annually. The reissued documents along with a Record of Change are submitted to the State of Ohio and FEMA.
- b. The EMA Director will receive initial notification from the Sheriff's Dispatch. When conditions warrant EOC activation, the county agencies listed in Section II-E ENCL. 3 will be notified by telephone.
- c. The responsibility to implement protective actions rests with the Columbiana County Emergency Management Agency Director. The EMA Director will implement the recommendations of the County Board of Commissioners, which would be based upon the recommendations of BVPS and the Governor of Ohio as time permits. If the recommendations of the State, BVPS and/or the County Board of Commissioners, EMA Director or alternate cannot be obtained in a reasonable period, or if BVPS has recommended immediate action, the Sheriff's Dispatcher may order the implementation of protective actions in the affected area. For precautionary evacuations, in which there is sufficient lead-time, it is preferable to have the Governor recommend an evacuation.
- d. Coordination and integration between all principal organizations will be conducted under normal CCEMA communications and Incident Command System (ICS).

3. ADDITIONAL SUPPORT

If requirements cannot be satisfied with resources from within the county, the EMA Director will request additional assistance from the OEMA. These requests include resources of the Federal and State government, and counties around other Vistra plants that have radiological emergency response capabilities.

4. DIRECTION AND CONTROL

- a. The Columbiana County Commissioners have primary Direction and Control responsibilities. The Commissioners have delegated this responsibility to the EMA Director.
- b. Should the EMA Director be unavailable, his/her Alternate will be the EMA Deputy Director.
- c. The EMA Director will act as advisor or Director to county government and will assist in major decisions during emergency and recovery periods.

II-A-2 REV. 37

d. The EMA Director will submit reports required by the State government.

5. AUTHORITY

Guidelines to perform duties come from the Columbiana County Board of Commissioners.

B. COLUMBIANA COUNTY SHERIFF'S DEPARTMENT

TASKS AND RESPONSIBILITIES

- a. Provide 24-hour operation to serve as notification point of contact by BVPS to receive warning related to radiological incidents.
- b. Provide the required notification and warning. (See II-E)
- c. Assist in rescue activities, if required.
- d. Assist with staffing Traffic/Access Control Points on County/State roads in coordination with Ohio Highway Patrol/<u>ESF-13</u>. Will, assistance with other civil authorities, limit access into the affected area as requested by the County EMA to personnel performing the following:
 - 1) Accident assessment
 - 2) Rescue of endangered or injured personnel
 - 3) Lifesaving activities
 - 4) Evacuation of population
 - 5) Care of livestock
- e. Provide escort and traffic control for evacuating residents.
- f. Provide security in evacuated areas.
- g. Will assure that volunteers and individuals falling under his/her operational functional jurisdictions are:
 - 1) Familiar with hazards and risks of radiation exposure.
 - 2) Familiar with protective measures to be observed while operating within the controlled area.
 - 3) Updated on status of the incident.
- h. Provide access of re-entry into EPZ for requested resources from BVPS and Beaver County Pa.

2. CONCEPT OF OPERATIONS

The Columbiana County Sheriff's Dispatcher will receive the initial notification of a radiological incident at the BVPS. The primary means of notification is by telephone with radio as an alternate method. Upon receipt of notification the Sheriff's Dispatcher will contact the EMA Director, who will in turn confirm the emergency and provide guidance to the County Commissioners in the recommendations of necessary protective actions. Based on protective action recommendations, the Sheriff shall establish Traffic and Access Control Points (See Section II-J ENCL 16) and provide security for the Emergency Operations Center and evacuated areas.

3. ADDITIONAL SUPPORT

a. Signs and barricades from County Engineer for roadblocks.

II-A-3 REV. 37

b. Local police/<u>ESF-13</u>, the Ohio Highway Patrol/<u>EFS-13</u>, and Ohio National Guard/ESF-13.

4. DIRECTION AND CONTROL

Sheriff will operate from the County EOC during an emergency as a member of the Executive Group.

5. AUTHORITY

Ohio Revised Code, Chapter 5502.28.

C. COLUMBIANA COUNTY ENGINEER

TASKS AND RESPONSIBILITIES

- a. Support the evacuation of residents of the affected areas of the county by providing barriers and signs for controlling access to affected areas.
- b. Furnish equipment and manpower, as available, to assist in emergency conditions.
- c. Coordinate with the County Sheriff/<u>ESF-13</u> on re-entry control to affected areas.
- d. Make recommendations to the Sheriff pertaining to the use of roadways, routes, bridges, and service areas based upon assessment of traffic ability, capacities and weather conditions.
- e. Assist county officials in evaluation of information received concerning the situation as it pertains to engineering problems.
- f. Provide input to Executive Group decisions.
- g. Provide equipment and personnel and coordinate with other support agencies to remove impediments to evacuation routes.
- h. All operations performed within the confines of Ohio Revised and Administrative Codes.

2. CONCEPT OF OPERATIONS

The Columbiana County Engineer will receive notification of an incident at BVPS via telephone from the EMA Director.

3. ADDITIONAL SUPPORT

- a. Ohio Department of Transportation/ESF-3
 - 1) Trucks
 - 2) Road barricades
- b. Township Trustees and Road Department/ESF-3
 - 1) Trucks
 - 2) Road barriers
- c. Ohio Department of Natural Resources/ESF-3
 - 1) Vehicles
 - 2) Boats and watercraft
- d. Federal Agencies/ESF-3
 - 1) Federal Highway Administration

II-A-4 REV. 37

- 2) Federal Emergency Management Agency
- 3) U.S. Department of Transportation

4. DIRECTION AND CONTROL

A County Engineer/ESF-3 representative will operate from the County EOC.

5. AUTHORITY

Ohio Revised Code, Chapter 5502.28.

D. COLUMBIANA COUNTY AGRICULTURE SERVICES (USDA-FSA/CCSWCD)/ESF-11

TASKS AND RESPONSIBILITIES

- a. To provide information to the agricultural community on:
 - 1) Immediate actions for the protection of livestock and crops.
 - 2) Possible agricultural problems, which may occur in the county to include animal feed availability and donor programs.
- b. Make recommendations consistent with State and Federal emergency preparedness planning and guidance to local authorities concerning the agricultural aspects of a radiological emergency.

2. CONCEPT OF OPERATIONS

The agriculture services agent will work with local government officials to coordinate the output of information and guidance to public safety officials and the agricultural community. Information, in general, will be directed toward security, decontamination, and protective measures to be taken in a radiological environment and released to the public by the County Public Information Officer.

3. ADDITIONAL SUPPORT

If needed, will be obtained from the following sources:

- a. The Ohio State University Extension, Columbus, Ohio.
- b. The Ohio and U.S. Departments of Agriculture agents and administrators.

4. DIRECTION AND CONTROL

The County Agent will operate from the County EOC; the staff may operate from the field in compliance with the requirements of the situation.

5. AUTHORITY

Authorities to act as an educational arm of the USDA are assumed by the provisions of the Smith-Lever Act of 1914 and amendments thereto.

E. COLUMBIANA COUNTY DEPARTMENT OF JOB AND FAMILY SERVICES

- 1. TASKS AND RESPONSIBILITIES
 - a. Assist Red Cross/<u>ESF-6</u> in the operations of Care Centers.
 - b. Plan for long-term assistance to disaster victims.

II-A-5 REV. 37

- c. Assist the Red Cross/<u>ESF-6</u> in providing shelter, clothing, and meals for evacuees.
- d. Assist the Columbiana County Mental Health and Recovery Board/<u>ESF-8</u> in coordinating counseling services.
- e. Assist the County Health District/<u>ESF-8</u> in coordinating nursing services.
- f. Assist in finding housing for evacuees.
- g. Provide financial assistance.
- h. May operate from the County EOC as required.
- i. Notify county licensed Day-Care providers of accidents at BVPS, and any Protective Action Decisions issued by the Executive Group.

2. CONCEPT OF OPERATIONS

The Columbiana County Department of Job and Family Services'/<u>ESF-6</u> primary responsibilities lie in the area of assistance to evacuated persons and recovery efforts. Through coordination with other EOC staff members, the department representative will determine the assistance required by evacuees and take actions to provide needed services. The department may provide food stamps, emergency funds for housing and clothing, provide childcare services, and assist in health and medical care.

3. DIRECTION AND CONTROL

The Director of the Department may conduct operations from EOC, as required.

4. AUTHORITY

Chapter 329, Ohio Revised Code.

F. COLUMBIANA COUNTY COMMISSIONERS

TASKS AND RESPONSIBILITIES

- a. Serve as members of the Executive Group.
- b. Declare a "County State of Emergency" when local resources have been exhausted or upon declaration of a SITE AREA EMERGENCY and enact all necessary actions that such declaration allows.
- c. Manage all government activities.
- d. Approve protective actions, if necessary.
- e. Provide for continuity of government.
- f. Authorize the issuance of all incident-related information.
- g. Establish curfews, policies, and other controls.
- h. Request necessary assistance from the State government.
- i. Request military support assistance.

2. CONCEPT OF OPERATIONS

The Columbiana County Commissioners have overall command of emergency operations in the event of an incident at the BVPS, which affects Columbiana County. They have the authority to utilize county funds, make command

II-A-6 REV. 37

decisions for implementing PADs (Protective Action Decisions) and ensure that all possible actions are taken to protect the residents of Columbiana County. They will receive recommendations from the Emergency Operations Center Staff, the State of Ohio and BVPS pertaining to public impact and available solutions. In addition, the Commissioners will be responsible for providing information to the public through the County Public Information Officer and through the Emergency Alert System and other electronic notifications.

3. DIRECTION AND CONTROL

Should the President of the Columbiana County Board of Commissioners be unavailable in person or via phone the following shall be designated as alternates:

- a. Remainder of the County Commissioners.
- b. EMA Director or designee.
- c. Sheriff.

4. AUTHORITY

The primary command authority of the Columbiana County Commissioners is provided for by the Ohio Revised Code, Chapters 307 and 5502.21 to 5502.51.

G. CITY OF EAST LIVERPOOL

TASKS AND RESPONSIBILITIES

- a. Manage all city government activities.
- b. Evaluate all emergency-related data.
- c. Determine necessary assistance from county government.

2. CONCEPT OF OPERATIONS

The City of East Liverpool has committed to participate under the Columbiana County Emergency Operations Plan (see ORC 5502.26 and 5502.271). They have the authority to utilize city funds, implement county PADs and ensure that all possible actions are taken to protect the residents of East Liverpool. They will receive recommendations from the Columbiana County Emergency Operations Center Staff pertaining to public impact and available solutions.

3. AUTHORITY

The primary command authority of the City of East Liverpool City Council is provided for by the City Charter.

H. COLUMBIANA COUNTY GENERAL HEALTH DISTRICT

TASKS AND RESPONSIBILITIES

- a. The General Health District may be represented in the EOC.
- b. Provide health advisory to the general public on non-radiological measures of health, safety, and evacuation procedures. All information will be released by the County Public Information Officer/ESF-15.

II-A-7 REV. 37

- c. Review special needs forms and verify special needs for residences that still require special assistance coordinating with other EOC Health/Medical Staff/ESF-8.
- d. Perform sanitary surveys to determine adequate environments for health protection in the evacuation centers.
- e. Coordinate public health services/<u>ESF-8</u> with surrounding counties receiving evacuated persons if required.
- f. Will make available Potassium Iodine (KI) to the General Public.
- g. Will store, transport, and administer KI to the evacuees at Reception Centers, as needed.

2. CONCEPT OF OPERATIONS

A department representative may be at the County EOC to insure coordination with the Ohio Department of Health's/<u>ESF-8</u> Radiological Health and Safety Section. Information received from the State EOC will be used to issue instructions regarding the use of KI to the public, institutionalized, and emergency workers.

3. ADDITIONAL SUPPORT

Coordination with the Ohio Department of Health's/<u>ESF-8</u> Radiological Health and Safety Section.

4. DIRECTION AND CONTROL

A General Health District/ESF-8 representative may be in the EOC.

AUTHORITY

- a. ORC Chapter 3701.01.
- b. Attorney General's Opinion #1531 of 1964.

I. COLUMBIANA COUNTY FIRE DEPARTMENTS

TASKS AND RESPONSIBILITIES

The Fire Services/<u>ESF-4</u> Officer will represent County Fire Departments at the County EOC. Tasks and responsibilities assigned to the Fire Services/<u>ESF-4</u> Officer include:

- a. Notification to County Fire Departments of an incident at the BVPS.
- b. Relay of information to County Fire Departments.
- c. Contact point for County Fire Departments resources.

2. CONCEPT OF OPERATIONS

The County Fire Services/<u>ESF-4</u> Officer will report to the County EOC to represent the fire departments located within the County. The Fire Services/<u>ESF-4</u> Officer will notify and brief fire departments and will be the point of contact for all fire departments reporting information or requesting assistance. Fire Services personnel will operate and perform monitoring and decontamination services as needed at Reception Centers and Emergency

II-A-8 REV. 37

Worker Decon Centers. Fire Services personnel may perform Back-Up Route Alerting and other duties as needed.

3. DIRECTION AND CONTROL

The Fire Services/<u>ESF-4</u> Officer will be located in the County EOC to coordinate fire services.

J. COLUMBIANA COUNTY PUBLIC INFORMATION/ESF-15 OFFICER

TASKS AND RESPONSIBILITIES

a. The PIO/<u>ESF-15</u> may report to the Joint Information Center (JIC) to represent Columbiana County in coordination of emergency public information.

NOTE: The state PIO may act as the County PIO at the JIC.

- b. Coordinate with the County Executive Group at the EOC regarding the development and distribution of emergency public information.
- c. Coordinate with the Public Information Officers representing BVPS, Hancock and Beaver Counties and the States of Ohio, Pennsylvania, West Virginia, and any Federal Agencies.
- d. The PIO will establish and maintain communications with the State PIO, concerning county issues, for media briefings and news releases.

2. CONCEPT OF OPERATIONS

In order to increase the credibility of emergency public information and decrease the number of conflicting reports, a Joint Information Center will be established with representation from BVPS, States, Counties and Federal Agencies. The various Public Information Officers will coordinate all news releases before distribution to the media. Media briefings may take place at a county facility or the JIC, which shall be activated at no later than Site Area Emergency declaration.

3. DIRECTION AND CONTROL

The position of Public Information Officer will be filled by staff under control of the County Commissioners. County Public Information Officer reports to the EOC at ALERT or higher emergency classification.

K. COLUMBIANA COUNTY TRANSPORTATION STAGING OFFICER/ESF-1

1. TASKS AND RESPONSIBILITIES

- a. The Columbiana County Transportation Staging/<u>ESF-1</u> Officer will report to the Columbiana County Career and Technical Center and manage transportation resources.
- b. The County Transportation Staging/<u>ESF-1</u> Officer will coordinate with the County School Services and EMS to provide transportation.

2. CONCEPT OF OPERATIONS

II-A-9 REV. 37

The County Transportation Staging/<u>ESF-1</u> Officer should be knowledgeable in the availability of vehicles and potential evacuation routes.

L. COLUMBIANA COUNTY MENTAL HEALTH AND RECOVERY BOARD/ESF-8

1. TASKS AND RESPONSIBILITIES

- a. The Mental Health Services Rep should have access to lists of the psychiatrists, psychologists, social workers, and clergy.
- b. The Mental Health Services Rep will ensure that such potential counselors receive instruction in the field of radiation effects and trauma counseling.
- c. Should such counseling assistance be required at the Care Centers, the Mental Health Services Rep will contact and dispatch counselors.
- d. The Mental Health Services Rep will assist in recovery planning and efforts.

CONCEPT OF OPERATIONS

The County Mental Health and Recovery Services Board/<u>ESF-8</u> possesses the expertise to provide psychological support and counseling to victims of disasters. In addition, County clergy have the expertise in providing the religious and moral support often needed by such victims. These two groups will be available to provide counseling services should they be required.

3. DIRECTION AND CONTROL

The Director of the Columbiana County Mental Health and Recovery Board/<u>ESF-8</u> or designee will provide services as needed.

M. AMERICAN RED CROSS/ESF-6

TASKS AND RESPONSIBILITIES

- a. The Director of the local Red Cross will report to the County EOC and will function as the Red Cross Representative.
- b. The Red Cross Representative will develop and maintain plans and procedures for the activation and operation of Care Centers.
- c. The Red Cross Representative will provide Care Center managers and sufficient support staff to operate the Care Centers.
- d. The Red Cross Representative will coordinate with the County Job and Family Services in the operation of Care Centers.
- e. Conduct registration and reunification of evacuees and families.

2. CONCEPT OF OPERATIONS

The American Red Cross frequently activates and operates Care Centers to care for victims of natural and man-made disasters. This expertise will be extremely valuable should a serious emergency ever occur at the Beaver Valley Power Station. Several county departments and organizations would be available to assist the American Red Cross in the activation and operation of Care Centers:

a. Local Fire Departments/ESF-4

II-A-10 REV. 37

- b. County School Boards/ESF-1
- c. County EMA
- d. County Sheriff/ESF-13
- e. Local Police Departments ESF-13
- f. County Health District/ESF-8
- g. County Mental Health and Recovery Board/ESF-8
- h. County Department of Job and Family Services/ESF-8
- i. Local Clergy
- j. Amateur Radio Operators/<u>ESF-2</u>
- k. Community Emergency Response Team/ESF-9
- **ALL requests for assistance will be made through the County EOC.

3. DIRECTION AND CONTROL

A representative of the American Red Cross/<u>ESF-6</u> will operate from the County EOC during an emergency.

N. COLUMBIANA COUNTY SCHOOLS SERVICES/ESF-1

- 1. TASKS AND RESPONSIBILITIES
 - a. The County School Services/<u>ESF-1</u> Officer will report to the County EOC.
 - b. The County School Services/<u>ESF-1</u> Officer will coordinate extensively with the East Liverpool City School Superintendent, Beaver Local School Superintendent, and East Liverpool Christian.
 - c. The County School Service/<u>ESF-1</u> Officer will maintain a resource list of school buses available in the County and will coordinate the provision of school buses with the Transportation Officer should the evacuation of school students and/or the general public is required.
 - d. The School Services <u>/ESF-1</u> Officer serves as the Transportation Co-coordinator with the Health/Medical representative within the EOC.

2. CONCEPT OF OPERATIONS

The affected EPZ School Superintendent(s) will coordinate the retention/relocation of students with the County School Service <u>ESF-1</u> Officer. The County School Services/<u>ESF-1</u> Officer will be responsible for coordinating the provision of additional buses to assist in the relocation of school students and/or the general public.

3. DIRECTION AND CONTROL

The County School Service/<u>ESF1</u> Officer will operate from the County EOC during an emergency.

O. COLUMBIANA COUNTY RADIOLOGICAL OFFICER

- TASKS AND RESPONSIBILITIES
 - a. Report to the County EOC to function as the County Radiological Officer.
 - b. Ensure the establishment and activation of Decontamination Centers.

II-A-11 REV. 37

- c. Identify and pre-stage radiological equipment and record forms to those emergency response organizations that could be expected to perform activities within the affected area.
- d. Gather and maintain radiological exposure records of emergency workers.
- e. The County Radiological Officer, in conjunction with the State Radiological Analyst, will provide technical information to the Executive Group.

2. CONCEPT OF OPERATIONS

The County Radiological Officer will monitor exposure to and dose from radiological materials during the event.

3. DIRECTION AND CONTROL

The Radiological Officer will operate from the County EOC during an emergency.

P. COLUMBIANA COUNTY LAW ENFORCEMENT SERVICES/ESF-13 OFFICER

- 1. TASKS AND RESPONSIBILITIES
 - a. Report to the County EOC to function as the County Law Enforcement Services/<u>ESF-13</u> Officer.
 - b. Serve as liaison between the County EOC and county and/or local law enforcement agencies.

2. CONCEPT OF OPERATIONS

Since the County Sheriff will function as a member of the Executive Group, a separate Law Enforcement Services/<u>ESF-13</u> Officer should function within the Operations Room of the County EOC. This position coordinates delivery of needed law enforcement services and support.

3. DIRECTION AND CONTROL

The County Law Enforcement Officer/<u>ESF-13</u> or designee will operate from the County EOC during an emergency.

Q. COLUMBIANA COUNTY EMS SERVICES OFFICER

- 1. TASKS AND RESPONSIBILITIES
 - a. The County EMS Services will be represented in the EOC.
 - b. The County EMS Services Officer will maintain a resource list of ambulances available in the County and will coordinate the provision of ambulances with the Transportation Staging/<u>ESF-1</u> Officer should the evacuation of Special Facilities / Special Needs be needed.

2. CONCEPT OF OPERATIONS

The County Emergency Medical Services will:

- a. Assist with the evacuation of Special Facilities/Special Needs individuals.
- b. Provide treatment for contaminated/injured persons and provide assistance to assure patients are transported to an appropriate facility.

II-A-12 REV. 37

c. The County EMS Services Officer will be responsible for coordinating the provision of ambulances to assist in the evacuation of Special Facilities / Special Needs.

3. DIRECTION AND CONTROL

County EMS Services Officer or designee will operate from the County EOC during an emergency.

III. Organizations (State)

A. OHIO DEPARTMENT OF PUBLIC SAFETY

1. OHIO EMA/ESF-5

The Ohio EMA has primary responsibility for the development and maintenance of "The Ohio Radiological Emergency Preparedness Plan". During a radiological emergency, the agency will provide prompt field radiological measurements and assist in the development of and recommendation of protective responses (including working with appropriate jurisdictions on restrictions of river and rail traffic), and recovery, reentry, return and relocation actions. Coordination with local agencies is accomplished through the Ohio EMA Resident Radiological Analyst (RRA) that works full time in Columbiana County. The RRA is also responsible for coordinating county dose assessment activities in the event of an incident. The Ohio EMA shall coordinate requests for Federal assistance through FEMA Region V.

2. OHIO STATE HIGHWAY PATROL (OSHP)/ESF-13

The local posts of the OSHP will staff access control points and assist in traffic control and law enforcement activities. These actions are coordinated with the OSHP Commander by the local post commander and the OSHP representative in the Columbiana County EOC. (See Section II-J Enclosure 16) The Aviation Section shall serve as a backup to ODOT-Aviation for aerial transport of the initial response team.

B. ADJUTANT GENERAL'S DEPARTMENT OHIO NATIONAL GUARD/ESF-13

The Ohio National Guard (ONG) will provide logistical support and assist in area patrol, traffic control activities, notification, evacuation efforts, and public information, if needed. If requested, ONG can provide ambulances and drivers for transporting contaminated individuals to designated medical facilities. The ONG may dispatch a liaison to the State and Columbiana County EOCs to coordinate these activities.

C. OHIO DEPARTMENT OF HEALTH (ODH)/ESF-8

The ODH serves as the primary source of direction and control in the areas of accident assessment (as a member of the State Dose Assessment

II-A-13 REV. 37

Team); recovery, reentry, relocation, and return guidance; and the determination of protective responses for the public. ODH supplies, maintains, and monitors the use of Potassium Iodide (KI) as a thyroid-blocking agent by emergency workers, institutionalized personnel, and the general public. ODH will issue a recommendation for persons to take KI, if necessary. Upon declaration of an Alert at BVPS, as per procedure a radiological health officer and team shall be dispatched to the State EOC and a liaison to the Columbiana County EOC. ODH also provides personnel to the affected area to screen and prepare samples for transport.

D. OHIO ENVIRONMENTAL PROTECTION AGENCY (OEPA)/ESF-3

The OEPA has primary responsibility for field radiological sampling (water, vegetation, and soil) and coordination with local, regional, and Federal counterparts. As per procedure, OEPA shall dispatch a response team to the State EOC to serve as a member of the State Dose Assessment Team upon declaration of an Alert. A district representative of Ohio EPA may be present in the Columbiana County EOC to serve as a member of the County Dose Assessment Group.

E. OHIO DEPARTMENT OF AGRICULTURE (ODA)/ESF-11

The ODA shall assist the Ohio EMA and other State agencies in planning and directing a statewide program for protection against radiological damage to livestock, foodstuffs, and crops. Issues advisories for poultry and livestock as necessary. Control actions issued by ODA may include quarantine, isolation, and confiscation or destruction of crops, livestock and foodstuffs that might have been contaminated.

F. OHIO DEPARTMENT OF TRANSPORTATION (ODOT)/ESF-3

The ODOT will provide a representative to the Columbiana County EOC to assist the County Engineer in determining routes of travel and impediment removal operations in the affected area. Other assistance will include emergency personnel, equipment, and supplies to help support the traffic control efforts on State highways. The Division of Aviation will provide aerial transportation for the initial response team.

G. OHIO DEPARTMENT OF NATURAL RESOURCES (ODNR)/ESF-3

The ODNR will provide for the sampling of fish and wildlife within the ingestion pathway zone. ODNR also maintains information on primary and secondary sources of water and will prescribe methods of use for such sources in areas affected by radiological incidents.

H. OHIO DEPARTMENT OF JOB AND FAMILY SERVICES (ODJFS)/ESF-6

The ODJFS will coordinate with local counterparts and other public agencies and private relief organizations for the operation of reception and care centers.

II-A-14 REV. 37

I. PUBLIC UTILITIES COMMISSION OF OHIO (PUCO)/ESF-12

The PUCO will coordinate the overall information flow on status of public utilities in the affected area and ensure that appropriate actions are taken to restore services.

J. OHIO DEPARTMENT OF INSURANCE (ODI)

The ODI will dispatch a representative to the State EOC to address public concerns regarding insurance.

K. ATTORNEY GENERAL'S OFFICE

The Assistant Attorney General representing Ohio EMA will address legal questions and provide assistance in matters that pertain or may arise regarding state EMA operations.

L. OHIO DEPARTMENT OF MENTAL HEALTH and ADDICTION SERVICES (Ohio MHAS)/<u>ESF-8</u>

The Ohio MHAS will dispatch a representative to the State EOC to coordinate mental health operations with the overall activities of the center and the activities necessary to provide staff, supplies, and facilities to treat victims suffering from disaster related mental disorders. If necessary, the department will assist ODJFS in staffing and providing appropriate services to reception and care centers. Access to facilities under direct control of the department may be provided for use as shelters, non-medical mass care centers, and as possible locations for temporary mobile shelters, as appropriate.

IV. Organization (Federal)

A. FEDERAL EMERGENCY MANAGEMENT AGENCY (FEMA)/ESF-5

FEMA will provide support for the State and Counties and ensure adequate Federal agency support exists for recovery operations as outlined in the National Response Framework (NRF). The Ohio EMA shall coordinate requests for Federal assistance through the FEMA Region V Director.

B. U.S. DEPARTMENT OF AGRICULTURE (USDA)/ESF-11

The USDA, through the Farm Service Agency (FSA), will assist the State in identifying the types of crops being grown in a given area and will procure food for emergency feeding programs. In addition, through the Ohio State University Extension Service (OSUES), the USDA will assist the State in disseminating emergency information and providing technical information and advice to farmers.

C. U.S. ENVIRONMENTAL PROTECTION AGENCY (EPA)/ESF-3

The U.S. EPA will support State and local counterparts in field radiological sampling and analysis. The Director shall ensure that general assistance in

II-A-15 REV. 37

the areas of protective action and recovery and reentry guidance is provided and coordinates the post-emergency Federal radiological monitoring activities.

D. U.S. DEPARTMENT OF ENERGY (DOE)

The U.S. DOE will establish and manage the Federal Radiological Monitoring and Assessment Center (FRMAC). As such, DOE shall coordinate offsite radiological monitoring and assessment for the Federal agencies during the initial phase of the emergency. Assistance from DOE will include: environmental monitoring of air, ground, and water; computer modeling dose projections; aerial monitoring; and, tracking of sampling information.

E. U.S. NUCLEAR REGULATORY COMMISSION (NRC)

The U.S. NRC will assess the nature and extent of the radiological incident onsite and the potential for offsite consequences and provide technical advice and recommendations to State and County authorities for protective measures. The NRC is the Lead Federal Agency for Federal assistance for nuclear power plant events. Coordination for NRC activities will be made through the NRC Region III Offices.

F. U.S. HEALTH AND HUMAN SERVICES (HHS)

The U.S. HHS will assist State and local health officials with the assessment, preservation, and protection of human health. HHS will also provide protective action guidance on the use of radioprotective substances.

G. U.S. DEPARTMENT OF COMMERCE (DOC)

The U.S. DOC through the National Oceanic and Atmospheric Administration (NOAA) will provide current and forecast meteorological information, as requested.

H. U.S. DEPARTMENT OF DEFENSE (DOD)

The U.S. DOD will provide manpower, logistics, and telecommunications, when available.

I. U.S. DEPARTMENT OF HOUSING AND URBAN DEVELOPMENT (HUD)

The U.S. HUD will assist in locating housing for displaced population, if needed.

J. U.S. DEPARTMENT OF INTERIOR (DOI)

The U.S. DOI will provide advice and assistance concerning hydrologic and natural resources, including fish and wildlife, upon request.

K. U.S. DEPARTMENT OF TRANSPORTATION (DOT)/ESF-3

The U.S. DOT will provide transportation advice and assistance to State and local authorities.

II-A-16 REV. 37

L. NATIONAL COMMUNICATIONS SYSTEM (NCS)/ESF-2

The NCS will manage communication assets and assist in solving communications problems for the Federal government.

M. DEPARTMENT OF HOMELAND SECURITY (DHS/ESF-13

Once notified the Department of Homeland Security (DHS) reviews the situation and determines whether to assume Federal leadership for the overall response in accordance with the National Response Framework (NRF). If DHS does not assume Federal leadership for the response, a coordinating agency may request that DHS activate NRF elements to support the response.

V. Utility

Beaver Valley Power Station (BVPS) will send a technical liaison to the Columbiana County Emergency Operations Center. The utility liaison will provide emergency and other plant updates to the executive group.

II-A-17 REV. 37

ENCLOSURE 1

RESPONSE AGENCIES AND ORGANIZATIONS

County Organizations

County Emergency Management Agency*

County Commissioners*

County Sheriff*

County Engineer*

County Department of Job & Family Services

County General Health District*

County Mental Health and Recovery Services Board

County Board of Education

Columbiana County Soil and Water Conservation District

Local Police Departments

Primary:
Columbiana County Sheriff*

Support:

East Liverpool City PD

Liverpool Township PD

St. Clair Township PD

Wellsville PD

Local Fire Departments

Primary:
East Liverpool Fire Department and EMS

LaCroft Fire Department

Dixonville Fire Department

Calcutta Fire Department/EMS

Glenmoor Fire Department

West Point Fire Department*

Middleton Township Fire and EMS*

Support:

Lisbon Fire Department

Wellsville Fire Department

East Palestine Fire Department

Franklin Twp. Fire Department

Guilford Lake Fire Department

Hanover Twp FD/EMS

Hanoverton Fire Department

Highlandtown Fire Department

Homeworth Fire Department

New Waterford Fire Department

North Georgetown Fire Department

Perry Twp. Fire Department Salem Fire Department

Salineville Fire Department Winona Fire Department

Columbiana Fire Department

Leetonia Fire Department

Damascus FD/EMS

Affected Schools

Primary:

East Liverpool City Schools*

East Liverpool Christian School*

Support:

Beaver Local School District*

Columbiana County Career and Technical Center*

Lisbon Exempted Village Schools*

United Local Schools* East Palestine Schools*

Private Sector Support Organizations

American Red Cross*

Beaver Valley Power Station*

Triangle Amateur Radio Club

East Palestine Amateur Radio Club

Lisbon Amateur Area Radio Association*

Community Emergency Response Team (CERT)

Emergency Medical Organizations Primary:

East Liverpool City Hospital Salem Regional Medical Center*

New Waterford EMS*

Middleton Township Fire and EMS*

East Palestine EMS*

Support:

Columbiana EMS

Leetonia EMS

Life Team EMS North Star EMS

Weirton (WV) Medical Center

State Agencies

Ohio Department of Public Safety

Ohio Emergency Management Agency*

Ohio State Highway Patrol (OSHP)*

Adjutant General's Office National Guard

Ohio Department of Agriculture (ODA)

Ohio Department of Health (ODH)

Ohio Department of Natural Resources (ODNR)

Ohio Department of Transportation (ODOT)*

Ohio Environmental Protection Agency (OEPA)*

Public Utilities Commission of Ohio (PUCO)

Ohio Department of Job and Family Services (ODJFS)

Ohio Department of Insurance (ODI)

Attorney General's Office

Ohio Department of Mental Health and Addiction Services

(Ohio MHAS)

Governor's Office

*Principle Response Organizations in support of Columbiana County

II-A-18 **REV. 37**

ENCLOSURE 1 CONTINUED

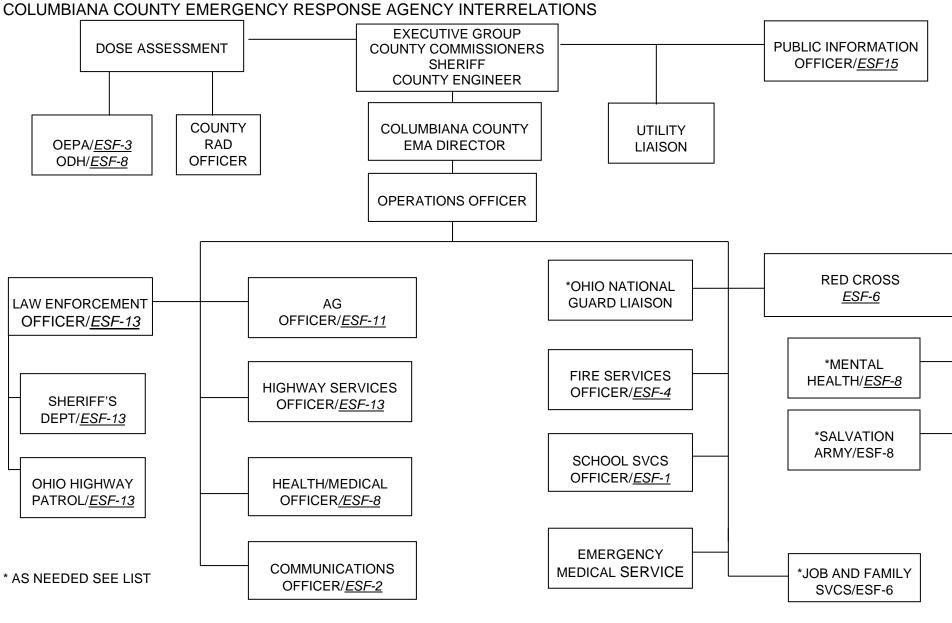
COLUMBIANA COUNTY EMERGENCY FUNCTION AND RESPONSIBILITY CHART

| | County Commissioners | EMA Director | EOC Operations Officer | County Communications | Fire Safety | Law Enforcement | Health/ Medical Officer | PIO | Transportation Officer | RAD EF Officer | School Service Officer | Red Cross | Agriculture Ext. AG |
|--------------------------|-------------------------|-----------------|------------------------------|--------------------------|----------------|--------------------|-------------------------------|-----|---------------------------|----------------------|------------------------------|--------------|------------------------|
| Direction & Control | P | S | | | | | | | | | | | |
| Notification | | P | S | S | S | S | S | | S | | S | | |
| Communications | | | | P | S | S | S | | S | | S | | |
| Public Alert/Notify | | P | | S | S | S | | S | | | | | |
| Accident Assessment | | S* | | | | | | | | Т | | | |
| Public Health | | | | | | | P | | | S | | | |
| Social Services | | | | | | | S | | | | S | P | |
| FireSvcs/ESF-4 | | | | S | P | | | | | | | | |
| Traffic Control | | | | S | S | P | | | | | | | |
| Access Control | | | | S | S | P | | | | | | | |
| Emergency Medical | | | | | | | P | | S | | | S | |
| Law Enforcement | | | | | | P | | | | | | | |
| Transportation | | | | | S | | S | | P | | S | | |
| Protective Response | P** | P** | S | S | S | S | S | S | S | Т | S | S | S |
| Rad. Expos. Control | P** | P** | | | | | S | | | Т | | | |
| Food and Water Purity | | | | | | | P | | | S | | | |
| Shelter and Care | | | | | | | S | | | | S | P | |
| Highway Maintenance | | | _ | | | | | | P | | | | |
| Security | | | | | | P | | | | | | | |
| Recovery | P** | P** | S | S | S | S | S | S | S | S | S | S | S |

^{*} Primary responsibility for accident assessment rest with the State of Ohio

II-A-19 REV. 37

Enclosure 2



II-A-20 REV. 37

ONSITE EMERGENCY ORGANIZATION

I. PURPOSES OF BVPS EMERGENCY RESPONSE FACILITIES

- A. Help in determining the plant safety status.
- B. Relieving the Control Room Operators of peripheral duties and communications not directly related to reactor system manipulations.
- C. Prevention of congestion in the Control Room.
- D. Assistance to the operators by technical personnel who have comprehensive plant data at their disposal.
- E. Coordinated emergency response by both technical and management personnel.
- F. Reliable communications between onsite and offsite emergency response personnel.
- G. A focal point for development of recommendations for offsite actions.
- H. Relevant plant data to the NRC for its analysis of abnormal plant operating conditions.

II. EMERGENCY RESPONSE FACILITIES

- A. Technical Support Center (TSC) Purposes:
 - 1. The near-site support facility.
 - 2. Provides plant management and technical support to the reactor operating personnel in the Control Room.
 - 3. Technical data displays and plant records located in the TSC.
 - 4. Primary communications center for the plant.
 - A senior official, designated by BVPS, shall use the resources of the TSC to assist the Control Room operators by handling the administrative items, technical evaluations, and contact with offsite activities, relieving the Control Room of these functions.
- B. Operational Support Center (OSC) Purposes:
 - 1. Located in close proximity to the Control Room.
 - 2. Onsite assembly area separates from the Control Room and the TSC where operations support personnel can report in an emergency.
 - Direct communications between the OSC, TSC and Control Room must exist so that the personnel reporting to the OSC can be assigned duties in support of emergency operations.

II-B-1 REV. 37

- C. Emergency Operations Facility (EOF) Purposes:
 - 1. Is located at the Beaver County Airport in Chippewa Township
 - 2. Provides for the management of overall BVPS emergency response (including coordination with Federal, State and local organizations).
 - 3. Technical data displays and plant records located in the EOF.
 - 4. Coordination of radiological and environmental assessments, and determination of recommended public protective actions.
 - 5. A senior BVPS official in the EOF shall organize and manage BVPS offsite resources to support the TSC and Control Room.
- D. <u>Joint Information Center (JIC)</u>, to be located in the Pittsburgh Airport Industrial Park Building #3, Spring Run Road Extension, off Flaugherty Run Rd, located in Coraopolis, Pennsylvania. State and county EMAs are advised when the <u>JIC</u> is activated.

The recommended features of the *JIC* include:

- 1. A briefing room to accommodate members of the media.
- 2. Private work areas for public information personnel.
- 3. Effective communications systems to enable the PIOs to maintain contact with EOCs and all other relevant response locations.
- 4. Sufficient equipment & electrical service to support operations.
- 5. Office furniture, equipment, and supplies.
- 6. Parking.
- 7. Telephones / Internet connectivity for media use.
- 8. Access control to the facility.
- 9. Work area for a public inquiry telephone team.
- 10. Work area for a media inquiry telephone team; and
- 11. A media monitoring area.

Public information pertaining to an incident may state, but is not limited to:

- 1. Name of entity issuing the information.
- 2. Name of facility involved.
- 3. Date, time, and number of press releases/conference.
- 4. Geographical or jurisdictional areas involved.
- 5. Federal, State, County and BVPS coordinating efforts.
- 6. Protective actions.
- 7. Repeat of information released through EAS.
- E. Definitions of on-shift facility licensee responsibilities for emergency response, staffing of initial facility accident response, available augmentation of response capability, and the interfaces among various onsite and offsite support and response activities are specified under separate cover entitled "Emergency Preparedness Plan, Beaver Valley Power Station, Volume 1 Plan."

II-B-2 REV. 37

EMERGENCY RESPONSE SUPPORT AND RESOURCES

I. PURPOSE

To ensure that provisions have been made for State/local staffing of the operators near-site EOF as well as identify other resources which may be called upon. Since the Beaver Valley Power Station is located in Pennsylvania the primary response of offsite support to onsite personnel is provided from Beaver County and the State of Pennsylvania. However, Columbiana County will provide resource assistance as requested by the host county. These resources will respond to a staging area where job briefs will be given, and dosimetry will be issued if access to site is required.

II. RESOURCES

In addition to the Federal and State resources (see State Plan) and the County agencies and resources outlined in Section II, Part A of this Plan may call on the following organizations and facilities should additional "On or Near Site" assistance be required. State and Federal resources mentioned in Section II-A of this Plan and the State RERP may be requested by the county through Ohio EMA. These requests will be made by the Columbiana County EMA Director through authorization from the County Commissioners and/or Letters of Agreement.

- A. Local Fire Departments
- B. Local Police Departments
- C. Hospitals
- D. Schools
- E. EMS
- F. Special Facilities
- G. American Red Cross
- H. Amateur Radio Clubs
- I. Community Emergency Response Team (CERT)

Names, addresses and telephone numbers of the above organizations are listed in the Columbiana County Emergency Resource Manual.

III. TASKS AND RESPONSIBILITIES

When called upon, the above organizations will report as soon as practical and may perform the following tasks in accordance with their jurisdiction, equipment, and manpower limitations:

- A. Local Fire Departments
 - 1. Protect lives and property.
 - 2. Fight fires.
 - 3. Assist in an orderly evacuation.
 - 4. Perform radiological monitoring and/or decontamination.

II-C-1 REV. 37

- 5. Provide assistance to other fire units as required.
- 6. Assist in public notification.

B. Local Police Departments

- 1. Maintain law and order.
- 2. Assist in an orderly evacuation.
- 3. Assist in manning of TCP/ACP.
- 4. Assist in establishing security within the evacuated area.
- 5. Will provide support to Beaver County as requested and available.

C. Local Hospitals

- 1. Alleviate pain and suffering and affect healing.
- 2. Conduct radiological monitoring and decontamination of contaminated persons.
- 3. Establish and maintain a medical care facility to receive and treat people.
- 4. Maintain normal medical operations.
- 5. Provide medical advisories to local government officials.
- 6. Coordinate with local EMS.

D. Local Schools

- 1. Provide for the safety and evacuation of students.
- 2. Schools outside the 10-mile Emergency Planning Zone will be prepared to act as Care Centers.
- 3. The Superintendent will exercise all authority granted by the school board reference to school policies, equipment, and students.
- 4. Provide transportation support for evacuation.

E. EMS Services

- 1. Provide medical assistance and transportation to injured persons.
- 2. Provide transportation for contaminated persons.
- 3. Provide transportation for evacuees from hospitals, nursing homes and private residences on an as needed basis.

F. Special Facilities (Private)

- 1. Provide for or coordinate the transport of patients should evacuation become necessary.
- Special Facilities within the 10-mile Emergency Planning Zone will prearrange for patient transfer to nursing homes outside the 10-mile Emergency Planning Zone.

G. American Red Cross will

- 1. Set up Care Center operations at previously designated locations.
- 2. Operate Care Centers.
- 3. Provide mobile kitchen, when needed.
- 4. Register evacuees staying in Care Centers.
- 5. Lend medical assistance where appropriate.

H. Amateur Radio

1. To provide communications for emergency operations.

I. Community Emergency Response Team (CERT)

- 1. Provide personnel to the EOC.
- 2. Coordinate requests for CERT assistance to support local agencies.

II-C-2 REV. 37

IV. SOURCES OF ADDITIONAL ASSISTANCE

The Columbiana County EMA Director will evaluate requests for assistance or additional resources from other responding agencies. These requests will be satisfied from resources within Columbiana County to the extent possible. When local resources are exhausted, not available, or circumstances deem it necessary, the Emergency Director will direct requests indicating additional needs to the Ohio EMA via electronic event tracking system(s) or phone call.

V. REPRESENTATION AT THE EMERGENCY OPERATIONS FACILITY (EOF)

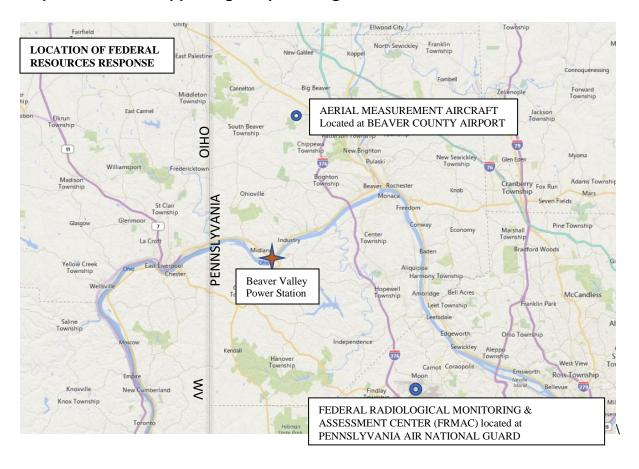
The county may, at the discretion of the Commissioners, designate an individual to represent the county at the BVPS EOF to serve as a liaison between the County EOC and the facility. State representation at the EOF is discussed in Section I- Assignment of Responsibilities of The State of Ohio Radiological Emergency Preparedness (REP) Plan.

VI. RESOURCES IN SUPPORT OF FEDERAL RESPONSE

Airport facilities to support large cargo aircraft will be arranged at the Greater Pittsburgh Airport. In addition, the Federal Radiological Monitoring and Assessment Center (FRMAC) shall be established at the Pennsylvania Air National Guard facility at Greater Pittsburgh Airport, Moon Township, and Allegheny County, PA. Aerial measurements system aircraft shall be staged and operated from the Beaver Valley Airport, Beaver County, PA. All facilities shall be notified and established by Pennsylvania EMA and coordinated through Ohio EMA. Communications equipment provided by Columbiana County is designed to ensure interoperability between federal, state, and local agencies.

II-C-3 REV. 37

Map of Facilities Supporting Response Agencies



II-C-4 REV. 37

EMERGENCY CLASSIFICATION SYSTEM

I. PURPOSE

To ensure that the standard emergency classification and action level scheme is in use by the facility operators and the response organizations of Columbiana County and the State of Ohio for initial offsite response measures. These classifications are UNUSUAL EVENT, ALERT, SITE AREA EMERGENCY and GENERAL EMERGENCY.

II. <u>CLASSIFICATIONS</u> - (Description)

- A. <u>UNUSUAL EVENT</u> -. Events are in process or have occurred which indicate a potential degradation of the level of safety of the plant or indicate a security threat to facility protection. No releases of radioactive material requiring offsite response or monitoring are expected unless further degradation of safety systems occurs.
- B. <u>ALERT</u> Events are in process or have occurred which involve an actual or potential substantial degradation of the level of safety of the plant or a security event that involves probable life-threatening risk to site personnel or damage to site equipment because of intentional malicious dedicated efforts of a hostile act. Any releases are expected to be limited to small fractions of the EPA Protective Action Guideline exposure levels.
- C. <u>SITE AREA EMERGENCY</u> -. Events are in process or have occurred which involve an actual or likely major failures of plant functions needed for protection of the public or security events that result in intentional damage or malicious acts; (1) toward site personnel or equipment that could lead to the likely failure of or (2) prevents effective access to equipment needed for the protection of the public. Any releases are not expected to result in exposure levels which exceed EPA Protective Action Guideline exposure levels beyond the site boundary.
- D. <u>GENERAL EMERGENCY</u> Events are in process or have occurred which involve actual or imminent substantial core degradation or melting with potential for loss of containment integrity or security events that result in an actual loss of physical control of the facility. Releases can be reasonably expected to exceed EPA Protective Action Guideline exposure levels offsite for more than the immediate site area.

III. ACTION LEVELS/STEPS

Upon notification of an emergency situation, local, county, State and Federal response agencies and private volunteer organizations will mobilize to provide personnel, equipment, and expertise to accomplish appropriate response actions. Emergency response actions will be consistent with recommendations from BVPS and appropriate

II-D-1 REV. 37

SECTION II – PART D

State and Federal agencies. Time permitting, response actions will take into account existing offsite conditions.

IV. RESPONSE AGENCY ACTIONS

Upon notification of a classified emergency situation, State and local response organizations will mobilize to provide the manpower, equipment, and expertise to accomplish the following actions:

II-D-2 REV. 37

| CLASS | AC | TION | RESPONSE AGENCY (S) |
|------------------|-----|--|---|
| UNUSUAL EVENT | 1. | Notify key response agencies. | Sheriff EMA Ohio EMA |
| | 2. | Provide fire or security assistance, if required | Sheriff Local Fire Dept. Local Police Dept. |
| | 3. | Provide news statements as required. | EMA |
| | 4. | Standby until verbal close-out | Sheriff EMA Ohio EMA |
| | | | |
| ALERT | 1. | Notify key response agencies | Sheriff EMA Ohio EMA |
| | 2. | Provide fire or security assistance, if required | Local Police Dept. Local Fire Dept. Sheriff |
| | 3. | Activate selected response personnel. Maintain 24-hour communication link | EMA Sheriff Ohio EMA |
| | 4. | EAS is placed on standby | EMA Sheriff |
| | 5. | Establish communications with Beaver and Hancock Counties | EMA |
| | 6. | Provide news statements and information to the public | Commissioners EMA Ohio EMA Governor's Office |
| | 7. | Advise school superintendent of BVPS status | EMA |
| | 8. | Activate County EOC, as warranted | EMA |
| | 9. | Dispatch representatives to the <u>JIC</u> , EOF, and County EOC | EMA Sheriff ODH |
| | 10. | Activate assessment room at State EOC, in conjunction with County EOC | EMA Ohio EMA ODH |
| | 11. | Dispatch Radiological Monitoring Teams to affected area | Ohio EMA ODH |
| | 12. | Maintain ALERT status until upgrade or closeout. | All concerned Agencies |

II-D-3 REV. 37

| CLASS | AC | TION | RESPONSE AGENCY (S) |
|------------------------|-----|---|---|
| SITE AREA EMERGENCY | 1. | Complete actions under Alert. | All concerned Agencies |
| | 2. | Notify all EOC staff and agencies. | EMA Sheriff Ohio EMA |
| | 3. | Provide any assistance as requested by Offsite Response Organizations. (ORO) | All concerned local agencies |
| | 4. | Declare State of Emergency, activate ONG. | Commissioners Governor's Office |
| | 5. | Activate appropriate public notification of emergency status and provide public periodic updates. (SNB's, EAS, sirens, ENS, route verification, etc.) | Sheriff EMA Ohio EMA |
| | 6. | Assure all ORO's are activated. | EMA Ohio EMA |
| | 7. | Establish and provide background radiation levels to licensee and others. | Ohio EMA |
| | 8. | Continuously assess information from licensee and State Offsite monitoring teams with regard to changes in protective actions. | Commissioners EMA Ohio EMA ODH Governor's Office |
| | 9. | Request air and rail traffic within the affected area be restricted. | Ohio EMA |
| | 10. | Provide public information and conduct press briefings. | Commissioners EMA Ohio EMA Governor's Office |
| | | Consider distribution of radiological emergency info to farmers, food processors, and distributors. | Agriculture Officer ODA USDA |
| | 12. | Staff emergency worker monitoring and decontamination stations. | Local Fire Depts. |
| | 13. | Staff traffic/perimeter control points. | Sheriff OSHP |
| | 14. | Issue livestock and poultry advisory. | ODA |
| | 15. | Notify "special facilities" of the protective action recommendation. | School Services General Health Dist. Job/Family Services Community Action |

II-D-4 REV. 37

| CLASS | ACTIO | N | RESPONSE AGENCY (S) |
|------------------------|--------------|--|--|
| SITE AREA EMERGENCY | De | quest FRERP and Presidential claration of Emergency through MA. | Ohio EMA PEMA |
| | 17. Re DC | quest radiological assistance from DE | ОЕМА/РЕМА |
| | | intain Site Area Emergency status til closeout, reduction, or escalation. | All concerned Agencies |
| | | | |
| GENERAL EMERGENCY | | mplete actions under Site Area nergency | All agencies. |
| | 2. Pro | ovide any assistance as requested. | All agencies |
| | 3. Pro | ovide protective action commendations. | Governor's Office |
| | 4. Pro | ovide protective action decisions | Commissioners |
| | | tivate sirens; EAS, and Emergency tification System (ENS) | Commissioners EMA Sheriff |
| | | aff emergency worker monitoring decontamination stations. | Local Fire Depts. |
| | - | erate traffic/perimeter control ints. | Sheriff, OSHP, ONG |
| | pei | tify agency and organization rsonnel of protective action commendations. | EOC Reps. |
| | 9. Ma | intain evacuation routes. | Co. Engineer ODOT |
| | | tify "special facilities" of the otective action recommendations. | EOC Reps |
| | a. b. | evacuation is recommended: Relocate mobility impaired to hospitals or care centers, depending on need. Provide transportation for special populations, non-auto-use-owning population, and health care facilities. | Local Fire/EMS Depts. Local School Districts Community Action Agency |
| | 12. Pro | ovide security for evacuated areas. | Sheriff Local Police Depts. |
| | | onitor local emergency worker's cosure limits. | Rad. Officer |

II-D-5 REV. 37

| CLASS | ACTION | RESPONSE AGENCY (S) |
|----------------------|---|---|
| GENERAL EMERGENCY | 13. Provide public info. and conduct press briefings. | Ohio EMA EMA Commissioners. Governor's Office |
| | Provide offsite-monitoring results to licensee and County for joint assessment. | Ohio EMA ODH |
| | 15. Issue livestock and poultry advisory. | ODA |
| | Consider administration of KI to Emergency Workers, Special Facilities & General Population. | ODH |
| | 17. Distribute radiological info. to farmers, food processors and distributors. | Agriculture Officer |
| | Maintain "General Emergency" status until verbal closeout or reduction of emergency classification. | All concerned Agencies |

KEY:

Agriculture Officer – U.S. Dept of Ag., Columbiana County representatives, OSU Extension,

USDA-FSA

Co. Engineer - Columbiana County Engineer

Commissioners – Columbiana County Board of Commissioners

Community Action – Community Action Agency of Columbiana County

EAS – Emergency Alert System

EMA – Columbiana County Emergency Management Agency

ENS – Emergency Notification System

EOC - Columbiana County Emergency Operations Center

Gen. Health District - Local Health Districts, Local Hospitals

Governor's Office – Governor, State of Ohio

Job/Family Services - Columbiana County Department of Job and Family Services

ODA – Ohio Department of Agriculture

ODH – Ohio Department of Health

ODOT – Ohio Department of Transportation

Ohio EMA/OEMA – Ohio Emergency Management Agency

OSHP - Ohio State Highway Patrol

ONG - Ohio National Guard

PEMA – Pennsylvania Emergency Management Agency

Rad Officer - Columbiana County Radiological Officer

Sheriff - Columbiana County Sheriff's Office

SNB - Special News Bulletins

II-D-6 REV. 37

EMERGENCY NOTIFICATION METHODS AND PROCEDURES

I. PURPOSE

The purpose of the notification process is to ensure rapid notification of local, county and State response and support organizations, to establish an orderly and prioritized method of alerting those agencies, to ensure that the concerned agencies have current Standard Operating Guidance or Administrative Procedure for mobilizing response personnel, and to ensure methods and procedures exist to provide warning and information to the general public. This notification procedure aligns with the BVPS emergency action and classification levels described in this plan.

II. TASKS AND RESPONSIBILITIES

It is the combined responsibilities of the nuclear power plant operator, county, and state governments to provide for a 24-hour warning and communications link. It is also the responsibility of the concerned parties to ensure that backup communications and warning measures exist. These links and capabilities are further discussed in the V. NUREG-0654 Criteria F portion of <u>The State of Ohio Radiological Emergency Preparedness (REP) Plan</u>, and Emergency Communications Section II-F portion of the Columbiana County RERP.

A. Beaver Valley Power Station

Immediately upon the determination that an emergency condition exists, the operator shall notify the Counties (in this case, Columbiana County).

B. Columbiana County

The Columbiana County Sheriff's Dispatcher will receive initial notification in the same format as transmitted to all other jurisdictions. That format is shown as Section II, Part E, Enclosure 1 of this Plan. Follow-up information will be transmitted in and on the same format as described in Section II, Part E, Enclosure 2 of this Plan. Upon receipt of the message Columbiana County verify the message with BVPS via phone call and facsimile. (NOTE: Ohio and Columbiana County may need additional notification information to compute dose assessment and preparation.)

- C. The Columbiana County Sheriffs Dispatch is responsible for notifying the following agencies or departments:
 - 1. EMA Director.
 - 2. County Commissioners. (If not notified by EMA Director).
 - 3. East Liverpool City Dispatch (If not notified by EMA Director).

If Beaver Valley Power Station recommends immediate protective action and dispatch is unable to contact higher authority, the appropriate EAS will be chosen from Enclosure 4 and EAS activated.

II-E-1 REV. 37

The Sheriffs Dispatch may change the sequence of these calls based on BVPS recommendations and the gravity of the situation.

Information regarding the safety of the plant that is received at the state or county level will be forwarded to the BVPS Control Room. See II-F-Enclosure 1.

- D. Emergency Management Agency will notify the following agencies/departments at the ALERT declaration:
 - 1. Health/Medical Officers
 - 2. County Response Organizations
 - 3. Communications Officer
 - 4. County Emergency Management Agency Staff (key staff).
 - 5. Ohio Emergency Management Agency (Confirmation)
 - 6. Arriving "Key staff" will ensure the remainder of the EOC positions are notified in accordance with the "EOC Call-Down List" (Emergency Management Resource Manual)

III. METHODS OF NOTIFICATION

- A. The primary means of notification and communication between BVPS and all levels of government in the State of Ohio and Columbiana County will be via telephone call. Supplemental notification will be via facsimile and email. Backup communication is transmitted over "in place" radio systems from BVPS to Columbiana County. There are no circumstances that Columbiana County would receive notifications of emergency at BVPS except as described in this section.
- B. The above listed systems will also be used from Columbiana County to BVPS Control Room should threats involving the plant surface in the county. See: II-F-Encl-1
- C. Backup communications from Columbiana County to the municipalities and ORO's will be local fire, police and amateur radio.
- D. The Sheriff's Office (SO) Dispatch Center, because of its 24-hour operation, will be the primary warning point in Columbiana County. The SO dispatchers will remain as the warning/notification/communications link for subsequent messaging until such time as the County EOC becomes operational and notice is given the EOC will be primary warning point. The Executive Room will be responsible for incoming messages in the EOC and forwarding that information as well as subsequent protective action recommendations and decisions to all pertinent parties. Subsequent notifications will be disseminated to appropriate personnel through the EOC Operations Officer.

II-E-2 REV. 37

E. During a HAB incident, notification may not follow standard licensee-to-county methods. Notifications from the county to BVPS will be made using standard communication protocols via 911 of Columbiana County.

IV. PUBLIC WARNING

The public in the affected area will be warned that an emergency exists in the following ways:

- A. The primary means of notifying the public will be the activation of the Public Alert/Notification Siren System (complies with FEMA REP-10). There are 66 pole-mounted sirens in the area surrounding Beaver Valley Power Station, 6 are located in Columbiana County. The sirens will be activated with a sense of urgency without undue delay from a decision to implement a protective action (i.e., sheltering or evacuation). The public is instructed annually by the BVPS public information brochure, newspaper advertisements, and Radio and Television advertisements to tune in to local Emergency Alert System (EAS) stations for further instructions. (See Section II-G, Enclosures 1, 2).
- B. Access to the primary EAS station "WMXY" is via an ENDEC encoder. Messages are prerecorded or may be recorded as needed. If problems arise contact the station Master Control Room (330-965-3770). Per FCC requirements, WMXY meets the criteria as an A site participant in the area EAS plan. The plan and procedures set forth enable compliance with the 15-minute design objective.
- C. National Weather Service Pittsburgh (800-242-0510) may be used as a backup for direct EAS access.
- D. The EAS process will begin concurrently with siren activation. Pre-scripted EAS messages (See II-E, Enclosure 4) have been developed and are in place. These messages will be revised as the situation dictates and broadcast, with appropriate delay, after sirens are sounded. The EMA Director, in conjunction with the Executives determines which message to broadcast and the instructions are forwarded to the Communications Section. EAS messages will normally be broadcast 3 times at 15-minute intervals.
- E. Supplemental News Bulletins (SNBs) will follow the EAS message. SNBs are used to expand on the information contained in the EAS message. These bulletins will be sent within 15-30 minutes through the <u>JIC</u> to various news outlets and updated as needed in a timely manner.

NOTE: Columbiana County EPZ population is less than 5% non-English speaking so the EAS and SNB messages and other emergency information is provided in English.

II-E-3 REV. 37

- F. As a backup to the siren system, Columbiana County activates an Electronic Notification System (ENS), currently via WENS, concurrently with the sirens to alert residents to tune their radios or televisions to receive the EAS. The actual EAS message will be sent via the ENS also. The ENS has the ability to call, text, and email to users who are registered in the system and to all landlines in the area (through purchase agreement between service provider and Columbiana County EMA). Additionally, the ENS is connected to the FEMA Integrated Public Alert and Warning System (IPAWS), which is utilized to send an alert message to cell phones in the designated area utilizing Wireless Emergency Alerts (WEA). (See Enclosure 5)
- G. In the event that both the siren and ENS systems fail, Backup Route Alerting will be implemented as the third means of alert and notification. Fire departments or backup forces designated by the county provide route alerting using vehicles and public address systems and door-to-door notification in the area of any siren failures.
- H. Siren and EAS activation will, if possible, be a coordinated effort between Columbiana County, Ohio; Hancock County, West Virginia; and Beaver County, Pennsylvania. The activation time will be agreed upon by the 3 County EMA Directors who will, in turn, notify their respective organizations responsible for the activation functions and inform them of activation time. The siren activation / EAS activation will be conducted with a sense of urgency without undue delay.

II-E-4 REV. 37

Enclosure 1

| FENOC NUCLEAR | | STATE / COUNTY USE ONLY DATE: TIME: |
|---------------------------------------|--|---|
| Beaver Valley Po | ower Station (BVPS) | MESSAGE NO: |
| 1. Call Status: | ☐ This is a DRILL ☐ This is an ACTUAL EMERO | GENCY CODE WORD: X-RAY |
| 2. Affected Station: | Beaver Valley Power Station UNIT 1 U | INIT 2 BOTH Units 1 & 2 |
| 3. Classification: | ☐ UNUSUAL EVENT ☐ P | AR MODIFIED |
| (Check only 1 box) | □ALERT □ E | VENT TERMINATION |
| | ☐ SITE AREA EMERGENCY | |
| | ☐ GENERAL EMERGENCY | |
| 4. Declared At: | TIME: hrs DATE: | .11 |
| 5. EMERGENCY AC | TION LEVEL: (See BV | PS EAL Reference for more information) |
| 6. Radiological Relea | ase Status: | |
| a. NO radiolo | ogical release in progress due to the event | |
| ☐ b. AIRBORN | E radiological release in progress the the event | |
| ☐ c. LIQUID ra | diological release in progress due to the event | |
| 7. Wind DIRECTIO | N at 150' is FRØM:degrees Wind SPI | EED at 35' is: mph |
| 8. Protective Action | Recommendation (R). | |
| a. NO Protec | tive Action Recuring addition | |
| ☐ b. The PROT | ECTIVE ACTION RECOMENDATION from the Utility is | s: |
| i. 🗌 EV | ACUATE SHELTER | |
| ii. 🔲 2 N | Alles - 360° AND the following sectors out to ☐ 5 mile | s or 🔲 10 miles |
| | □A □B □C □D □E □F □G | □н |
| |]J | □R |
| рі | ND that potassium iodide (KI) be administered to the gen rocedures. The general public in unaffected areas should or further protective actions. | |
| ìii. ☐ Oth | er: (PAR beyond 10-miles, following discussion wit | h State Agencies, per IP-4.1 section 8.4) |
| 9. Call Back Number | : Control Room: 724-643-8000 TSC: 724-6 | 682-5427 |
| Approved: | For Utility Use Only Peer Check: | |
| · · · · · · · · · · · · · · · · · · · | | t/Sign |

II-E-5 REV. 37

1/2-EPP-IP-1.1.F03 Rev. 8 (Page 3 of 3) RTL# A5.715DR

BEAVER VALLEY POWER STATION

FOLLOW-UP NOTIFICATION FORM

| 11. t | UTILITY P | ROTECT | TVE AC | TION R | ECOM | IENDA. | HONS (P | AKS): | |
|-------|----------------|--------------------|---|---|---|---|----------------------|---|----------------|
| | a. None | | | | | | | | |
| | b. EVAC | UATE [| 2 Mile | s - 360° | □ 5 M | liles - 36 | 0° 🗌 10 | Miles - 360° | |
| | AND D | Downwind | Wedge | N/A | 5 Mile | s (check | applicable | sectors) 🗌 10 Miles (check appli | cable sectors) |
| | \square A | □B | □с | \Box D | E | F | □G | □H | |
| | □ 1 | K | L | M | N | P | □Q | □ R | |
| | | | | | | | | in accordance with State procedures. AS and prepare for further protective ac | tions. |
| | c. SHEL | TER IN P | LACE | 2 Mile | es - 360° | _ 5 N | files - 360 | ° 🔲 10 Miles - 360° | |
| | AND D | Downwind | Wedge [| N/A | 5 Mile | s (check | applicable | sectors) 🗌 10 Miles (check appli | cable sectors) |
| | \square A | □В | □ c | \Box D | E | ØF | $\Box c$ | □H | |
| | □ 1 | K | L | M | □N | □₽ | □Q | □ R | |
| | AND th | at potassiun | n iodide (K | I) be adm | inistered | to the gen | eral public | in accordance with State procedures. AS and prepare for further protective ac | |
| | The gen | erai puone i | ш шапест | ed areas s | поша ое | 107 Sed 10 | monitor E | AS and prepare for further protective ac | HOUS. |
| | | | | | | | <u>/</u> | | |
| 12. | DOSE A | SSESSM | ENTINE | CHEMIA A | | | | | |
| | | | | 7 | TION (| OKACI | UAL KA | DIOLOGICAL RELEASES ON | LY): |
| | □ a. (| ASEOUS | / | / | V.TI | ON ATT | аснью (1 | MIDAS, Back-up Method, etc., prin | , |
| | □ a. (| GASEOUS | / | SE INFO | AVATIO | ON ATT | | MIDAS, Back-up Method, etc., prin | , |
| | □ a. (| GASEOUS | RELEAS | SE INFO | (C) | ON ATT | ACHEO (1 | MIDAS, Back-up Method, etc., prin | , |
| | □ a. (| SASEOUS | RELEAS | SE INFO | (C) | ON ATT | ACHEO (1 | MIDAS, Back-up Method, etc., prin | , |
| | □ a. 0 | GASEOUS | RELEAS | SE INFO | (() () () () () () () () () () () () () | ON ATTA | ACHEO (1 | MIDAS, Back-up Method, etc., printerhway) UNIT #2 Ventilation Vent Supplemental Leak Collection and Release System | , |
| | □ a · (| 6 | RELEAS | SE INFO | T#1 Vent al Leak (Systep) tt (coolin | ON ATTA | ACHEO (I | MIDAS, Back-up Method, etc., printer athway) UNIT #2 Ventilation Vent Supplemental Leak Collection and Release System Decon Bldg/Waste Gas | , |
| | < | | RELEAS 1 Ve 2 S 3 Au 4 Ma | SE INPO | (C) (C) (C) (C) (C) (C) (C) (C) | ON ATTA | ACHEO (1 milation pa | MIDAS, Back-up Method, etc., printernations of this street, printernation of the street, printernation with the supplemental Leak Collection and Release System Decon Bldg/Waste Gas Main Steam | , |
| | < | | RELEAS 1 Ve 2 S 3 Au 4 Ma | SE INPO | (C) (C) (C) (C) (C) (C) (C) (C) | ON ATTA | ACHEO (1 milation pa | MIDAS, Back-up Method, etc., printer athway) UNIT #2 Ventilation Vent Supplemental Leak Collection and Release System Decon Bldg/Waste Gas | , |
| | | LQUID R | RELEAS | SE INFO | F#1 (I) Vent al Leak (System at (cyolin | ON ATT. Circle very | ACHEO (I | MIDAS, Back-up Method, etc., printernations of this street, printernation of the street, printernation with the supplemental Leak Collection and Release System Decon Bldg/Waste Gas Main Steam | atout) |
| | | JQUID R | RELEAS | SE INFO | F#1 (I) Vent al Leak (System at (cyolin | ON ATT. Circle very | ACHEO (I | MIDAS, Back-up Method, etc., prinathway) UNIT #2 Ventilation Vent Supplemental Leak Collection and Release System Decon Bldg/Waste Gas Main Steam id release calculation printout) | atout) |
| 13. | b. I c. 0 | JQUID R | 1 Ver 2 September | SE INFO Mile tion I Release Ess Ver INFORM TION AT | T#1 (f) T#1 (vent al Leak (System at (coolin TACHE | ON ATT. Circle ves Collection g Tower ATTAC | ACHEO (I | MIDAS, Back-up Method, etc., prinathway) UNIT #2 Ventilation Vent Supplemental Leak Collection and Release System Decon Bldg/Waste Gas Main Steam id release calculation printout) | atout) |
| 13. | b. I c. 0 | LIQUID REDITHER IN | 1 Ver 2 September | SE INFO Mile tion I Release Ess Ver INFORM TION AT | T#1 (f) T#1 (vent al Leak (System at (coolin TACHE | ON ATT. Circle ves Collection g Tower ATTAC | ACHEO (I | MIDAS, Back-up Method, etc., prinathway) UNIT #2 Ventilation Vent Supplemental Leak Collection and Release System Decon Bldg/Waste Gas Main Steam id release calculation printout) | atout) |
| 13. | b. I c. 0 | LIQUID REDITHER IN | 1 Ver 2 September | SE INFO Mile tion I Release Ess Ver INFORM TION AT | T#1 (f) T#1 (vent al Leak (System at (coolin TACHE | ON ATT. Circle ves Collection g Tower ATTAC | ACHEO (I | MIDAS, Back-up Method, etc., prinathway) UNIT #2 Ventilation Vent Supplemental Leak Collection and Release System Decon Bldg/Waste Gas Main Steam id release calculation printout) | atout) |

II-E-6 REV. 37

1/2-EPP-IP-1.1.F03 Rev. 8 (Page 2 of 3) RTL# A5.715DR

BEAVER VALLEY POWER STATION

FOLLOW-UP NOTIFICATION FORM

| CONDITIONS: | STABLE | UNSTABLE | |
|---------------------------------------|-----------------------------|---|------------|
| REACTOR: | ☐ SHUTDOWN | AT POWER | |
| EQUIPMENT DAMAGE: | NONE | ☐ MINOR | ☐ MAJOR |
| COOLING: | _ / | DOWN (FORCED FLOW DOWN (NATURAL CIRC | |
| | SAFETY INJECT | TION COOLDOWN (FEEL | AND BLEED) |
| PROGNOSIS: | □ AA □ VABLE | DEGRADING | IMPROVING |
| ACCIDENTAL RADIOLOGIC | AL RULEASE: | | |
| GASEOUS TO ATMOSPHERE (| Ne er to EPP/I-2, 3, 4 or 5 |) | |
| NON-ROUTINE MINO : I | LEASE BELOW FEDI | ERALLY APPROVED (| OPERATING |
| NON-ROUTH RADIOLOUMITS IS ONCY ARENG. | OGICAL KELEASE EXC | EEDING ROUTINE OF | PERATIONAL |
| LIQUID RELEASE TO THE OHI | O RIVER (Refer to EPP/ | I-2, 3, 4 or 5, or EPP/IP | 2.7.1.) |
| N/A | , | | |
| PLANNED RADIOLOGICAL | RELEASE: | | |
| ☐ NO ROUTINE BATCH | RELEASE WAS IN PRO | GRESS PRIOR TO DE | CLARATION. |
| ANY ROUTINE BATC | H RELEASE HAS BEEN | DISCONTINUED. | |
| ☐ A ROUTINE BATCH F | RELEASE IS CONTINUI | NG. | |
| SURFACE CONTAMINATION | ESTIMATES: | | |
| REQUEST FOR OFFSITE SUPP | ORT: Specify Needs: _ | | |
| | | | |
| | | | |

II-E-7 REV. 37

1/2-EPP-IP-1.1.F03 Rev. 8 (Page 3 of 3) RTL# A5.715DR

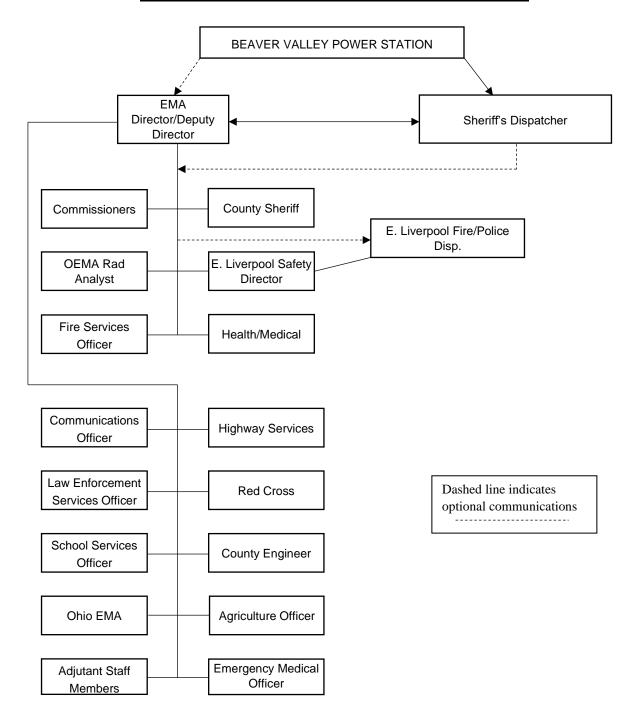
BEAVER VALLEY POWER STATION

FOLLOW-UP NOTIFICATION FORM

| 11 | . UTILITY PROTECTIVE ACTION RECOMMENDATIONS (PARS): |
|-----|--|
| | a. None |
| | b. EVACUATE ☐ 2 Miles - 360° ☐ 5 Miles - 360° ☐ 10 Miles - 360° |
| | AND Downwind Wedge N/A 5 Miles (check applicable sectors) 10 Miles (check applicable sectors) |
| | □A □B □C □D □E □F □G □H |
| | □J □K □L □M □N □P □Q □R |
| | AND that potassium iodide (KI) be administered to the general public in accordance with State procedures. The general public in unaffected areas should be advised to monitor EAS and prepare for further protective actions. |
| | □ c. SHELTER IN PLACE □ 2 Miles - 360° □ 5 Miles - 360° □ 10 Miles - 360° |
| | AND Downwind Wedge N/A 5 Miles (check applicable sectors) 10 Miles (check applicable sectors) |
| | □A □B □C □D □E □F □G □H |
| | □J □K □L □M □Ŋ □D □Q □R |
| | AND that potassium iodide (KI) be administered to the general public in accordance with State procedures. The general public in unaffected areas should be accessed to in alter EAS and prepare for further protective actions. |
| | |
| 12. | DOSE ASSESSMENT INFORMATION (NOR ACTUAL RADIOLOGICAL RELEASES ONLY): |
| | |
| | a. GASEOUS RELEASE IN S. W. TION ATTACHED (MIDAS, Back-up Method, etc., printout) |
| | (Circle ventilation pathway) |
| | V-1T #1 UNIT #2 Ventilation Vent 1 Ventilation Vent |
| | 2 Supplemental Leak Collection 2 Supplemental Leak Collection |
| | and Release System and Release System |
| | 3 Process Vent (cooling Tower) 3 Decon Bldg/Waste Gas |
| | 4 Main Steam 4 Main Steam |
| | b. LIQUID RELEASE INFORMATION ATTACHED (liquid release calculation printout) |
| | c. OTHER INFORMATION ATTACHED (other dose assessment calculation printout performed.) |
| | C. OTTER INFORMATION AT FACILED (other dose assessment calculation printout performed.) |
| | d. NONE |
| | |
| 13. | ADDITIONAL INFORMATION (Optional): |

II-E-8 REV. 37

COLUMBIANA COUNTY NUCLEAR INCIDENT INITIAL NOTIFICATION FLOW



II-E-9 REV. 37

Enclosure 4

EAS Message - A

TEST

This is a **TEST MESSAGE** issued by the Columbiana County Board of Commissioners for the residents of Southeastern Columbiana County to include the City of East Liverpool and Liverpool, Saint Clair, and Middleton Townships.

Today a drill is being conducted at the Beaver Valley Power Station. The purpose of this drill is to test the capabilities and preparedness of State and local agencies that would respond to emergencies at the nuclear power facility. This drill includes activation of the warning sirens located in the southeastern portions of Columbiana County. The sirens you hear **DO NOT** indicate an actual emergency, only a test of the public alert/notification system.

Again, **THIS IS ONLY TEST.** Had this been an actual emergency, you would be instructed where to tune in to your area for further instructions and official information.

Questions involving the test should be directed to 330-424-7139.

| Recommended Broadcast Interval: | | | | | | | |
|------------------------------------|------------------------|--|--|--|--|--|--|
| Starting Time | a.m./p.m. | | | | | | |
| Broadcast every15 minute | | | | | | | |
| Repeat 3 times after completion of | f the first broadcast. | | | | | | |

II-E-10 REV. 37

Enclosure 4

EAS Message - B

LIMITED PRECAUTIONARY ACTION

| This is a LIMITED PRECAUTIONARY MESSAGE issued by the Columbiana County Board of Commissioners for the residents of Southeastern Columbiana County to include the City of East Liverpool and Liverpool, Saint Clair and Middleton Townships. | | | | |
|--|--|--|--|--|
| Today a () was declared at the Beaver Valley Power Station. | | | | |
| State and local emergency management and health service personnel are assessing the situation. | | | | |
| The Columbiana County Board of Commissioners recommends you go indoors and listen to or watch your local news media for further developments. | | | | |
| There is no immediate risk of radiation exposure or contamination to residents of Ohio. | | | | |
| If you need transportation assistance to evacuate, please call (330) 420-1016. Repeat, (330) 420-1016. | | | | |
| Further information can be found in the BVPS annual mailing titled – <u>Emergency Preparedness Information</u> , the Columbiana-Mahoning County User Friendly Phonebook, and the Columbiana County EMA website. Please stay tuned to this station for further information, Special News Bulletins or EAS messages. | | | | |
| Questions involving the emergency should be directed to 330-424-7139. | | | | |
| | | | | |
| Recommended Broadcast Interval: | | | | |
| Starting Time a.m./p.m. | | | | |
| Broadcast every 15 minute | | | | |
| Repeat 3 times after completion of the first broadcast. | | | | |

II-E-11 REV. 37

Enclosure 4 EAS Message - C

SHELTERING-IN-PLACE REQUIRED

This is an Important Emergency Bulletin issued by the Columbiana County Board of Commissioners for the residents of Southeastern Columbiana County to include the City of East Liverpool, Liverpool, Saint Clair and Middleton Townships.

Today an Emergency was declared at the Beaver Valley Power Station.

A recommendation to Shelter-in-Place has been issued by the Columbiana County Board of Commissioners for people located within the following identified areas:

NOTE: "If Pre-Recorded EAS Messages Are Not Available: Highlight the Appropriate Boundaries to Be Read, Cross-Out Areas Not To Be Read"

| Sub Area 1 | The portion of East Liverpool and Liverpool Twp. bounded by: • East of Elizabeth St. and Fisher Rd. • South of St. Clair Township. • West of Pennsylvania - Ohio border. • North of the Ohio River. |
|------------------|---|
| Sub Area 2 | The portion of East Liverpool and Liverpool Twp. bounded by: • East of Campground Rd. intersecting Annesley Rd. • South of St. Clair Township. • West of Fisher Rd. and Elizabeth St • North of the Ohio River. |
| Sub Area 3 | The portion of St Clair Twp. bounded by: • East of Annesley Rd. intersecting Cannons Mills Rd. intersecting Sprucevale Rd. intersecting Little Beaver Creek intersecting State Route 170. • South of Middleton Township. • West of Pennsylvania - Ohio border. North of Liverpool Township. |
| Sub Area 4 | The portion of Middleton Twp. bounded by: |
| Sub Area 1,2 | The portion of East Liverpool and Liverpool Twp. bounded by: • East of Campground Rd. intersecting Annesley Rd. • South of St. Clair Township. • West of Pennsylvania - Ohio border. • North of the Ohio River. |
| Sub Area 1,2,3 | The portion of East Liverpool and Liverpool and St Clair Twp. bounded by: • East of Campground Rd. intersecting Annesley Rd. intersecting Cannons Mills Rd. intersecting Sprucevale Rd. intersecting the Little Beaver Creek, intersecting State Route 170. • South of Middleton Township. • West of Pennsylvania - Ohio border. • North of the Ohio River. |
| Sub Area 1,2,3,4 | The portion of East Liverpool and Liverpool, St Clair and Middleton Twp. bounded by: • East of Campground Rd. intersecting Annesley Rd. intersecting Cannons Mills Rd. intersecting Sprucevale Rd. intersecting the Little Beaver Creek, intersecting State Route 170. • South of Pancake-Clarkson Rd. • West of Pennsylvania - Ohio border. • North of the Ohio River. |
| Sub Area 2,3,4 | The portion of East Liverpool and Liverpool, St Clair and Middleton Twp. bounded by: • East of Campground Rd. intersecting Annesley Rd. intersecting Cannons Mills Rd intersecting Sprucevale Rd. intersecting the Little Beaver Creek, intersecting State Route 170. • South of Pancake-Clarkson Rd. • West of Pennsylvania - Ohio border for St Clair and Middleton Twp. • West of Fisher Rd. and Elizabeth St for Liverpool Twp. • North of the Ohio River. |

II-E-12 REV. 37

| Sub Area 3,4 | The portion of St Clair and Middleton Twp. bounded by: • East of Annesley Rd. intersecting Cannons Mills Rd. intersecting Sprucevale Rd. intersecting Little Beaver Creek, intersecting State Route 170. • South of Pancake-Clarkson Rd. • West of Pennsylvania - Ohio border. • North of Liverpool Township. |
|--------------|---|

Potassium Iodine (KI) Note: "Read or Include ONLY when instructed"

If your area is instructed to shelter-in-place, you will be asked to take Potassium Iodine (KI) at this time. If you do not have Potassium Iodine (KI) with you, continue to shelter. KI will be provided at the Reception Center if you are evacuated.

Detailed instructions for sheltering-in-place can be found in the BVPS annual mailing titled – <u>Emergency Preparedness Information, the Columbiana-Mahoning County User Friendly Phonebook, and the Columbiana County EMA website.</u> Please stay tuned to this station for further information, Special News Bulletins or EAS messages.

| Recommended Broadcast Interval: | |
|--|------------------|
| Starting Time | a.m./p.m. |
| Broadcast every 15 minute | |
| Repeat 3 times after completion of the | first broadcast. |

II-E-13 REV. 37

Enclosure 4 EAS Message - D

EVACUATION REQUIRED

This is an Important Emergency Bulletin issued by the Columbiana County Board of Commissioners for the residents of Southeastern Columbiana County to include the City of East Liverpool, Liverpool, Saint Clair and Middleton Townships.

Today a General Emergency was declared at the Beaver Valley Power Station.

An **evacuation** has been recommended by the Columbiana County Board of Commissioners for people located within the following identified areas:

NOTE: "If Pre-Recorded EAS Messages Are Not Available:

Highlight the Appropriate Boundaries to Be Read, Cross-Out Areas Not To Be Read"

| Sub Area 1 | The portion of East Liverpool and Liverpool Twp. bounded by: |
|-------------------|--|
| | East of Elizabeth St. and Fisher Rd. |
| | South of St. Clair Township. |
| | West of Pennsylvania - Ohio border. |
| | North of the Ohio River. |
| | The portion of East Liverpool and Liverpool Twp. bounded by: |
| | East of Campground Rd. intersecting Annesley Rd. |
| Sub Area 2 | South of St. Clair Township. |
| | West of Fisher Rd. and Elizabeth St |
| | North of the Ohio River. |
| | The portion of St Clair Twp. bounded by: |
| | East of Annesley Rd. intersecting Cannons Mills Rd. intersecting Sprucevale Rd. |
| C-1- A 2 | intersecting Little Beaver Creek intersecting State Route 170. |
| Sub Area 3 | South of Middleton Township. |
| | West of Pennsylvania - Ohio border. |
| | North of Liverpool Township. |
| | The portion of Middleton Twp. bounded by: |
| | East of State Route 170. |
| Sub Area 4 | South of Pancake-Clarkson Rd. |
| | West of Pennsylvania - Ohio border. |
| | North of St. Clair Township. |
| | The portion of East Liverpool and Liverpool Twp. bounded by: |
| | East of Campground Rd. intersecting Annesley Rd. |
| Sub Area 1,2 | South of St. Clair Township. |
| Buo mea 1,2 | West of Pennsylvania - Ohio border. |
| | North of the Ohio River. |
| | The portion of East Liverpool and Liverpool and St Clair Twp. bounded by: |
| | East of Campground Rd. intersecting Annesley Rd. intersecting Cannons Mills Rd. |
| | intersecting Sprucevale Rd. intersecting the Little Beaver Creek, intersecting |
| Sub Area 1,2,3 | State Route 170. |
| 546 11164 1,2,5 | South of Middleton Township. |
| | West of Pennsylvania - Ohio border. |
| | North of the Ohio River. |
| | The portion of East Liverpool and Liverpool, St Clair and Middleton Twp. bounded by: |
| | East of Campground Rd. intersecting Annesley Rd. intersecting Cannons Mills Rd. |
| | intersecting Sprucevale |
| Cula Amag 1 2 2 4 | Rd. intersecting the Little Beaver Creek, intersecting |
| Sub Area 1,2,3,4 | State Route 170. |
| | South of Pancake-Clarkson Rd. |
| | West of Pennsylvania - Ohio border. |
| | North of the Ohio River. |
| Sub Area 2,3,4 | The portion of East Liverpool and Liverpool, St Clair and Middleton Twp. bounded by: |
| | East of Campground Rd. intersecting Annesley Rd. intersecting Cannons Mills Rd |
| | intersecting Sprucevale Rd. intersecting the Little Beaver Creek, intersecting |
| | State Route 170. |
| | South of Pancake-Clarkson Rd. |
| | West of Pennsylvania - Ohio border for St Clair and Middleton Twp. |
| | West of Fisher Rd. and Elizabeth St for Liverpool Twp. |
| | North of the Ohio River. |
| | |

II-E-14 REV. 37

| Sub Area 3,4 | The portion of St Clair and Middleton Twp. bounded by: |
|--------------|---|
| | East of Annesley Rd. intersecting Cannons Mills Rd. intersecting Sprucevale Rd. |
| | intersecting Little Beaver Creek, intersecting State Route 170. |
| | South of Pancake-Clarkson Rd. |
| | West of Pennsylvania - Ohio border. |
| | North of Liverpool Township. |

If Schools are in session students attending East Liverpool Schools, and the East Liverpool Christian School will be relocated to the Columbiana County Career and Technical Center or the Lisbon David Anderson High School. Employment Development Incorporated, South will be relocated to Columbiana County Career and Technical Center. All Relocation Schools will stay open until the situation terminates or changes.

If your area is being instructed to evacuate, you will be asked to take Potassium Iodine (K I) at this time. If you do not have Potassium Iodine with you, please continue to evacuate and it will be provided to you at a Reception Center.

If you must have transportation assistance to evacuate, please call (330) 420-1016. Repeat, (330) 420-1016.

Detailed instructions for evacuation can be found in the BVPS annual mailing titled – <u>Emergency Preparedness Information</u>, the Columbiana-Mahoning County User Friendly Phonebook, and the <u>Columbiana County EMA website</u>. Please stay tuned to this station for further information, Special News Bulletins or EAS messages.

| Recommended Broadcast Interval: | |
|--|------------------|
| Starting Time | a.m./p.m. |
| Broadcast every 15 minute | |
| Repeat 3 times after completion of the f | iirst broadcast. |

II-E-15 REV. 37

Enclosure 4 EAS Message - F

INADVERTENT SIREN ACTIVATION

This message is issued by the Columbiana County Board of Commissioners for the residents of Southeastern Columbiana County to include the City of East Liverpool, Liverpool, Saint Clair, and Middleton Townships.

This is an important public service announcement for residents of the City of East Liverpool, Liverpool, Saint Clair, and Middleton Townships in Columbiana County. The sirens you are hearing have been inadvertently activated. There is no emergency. Crews are being dispatched to correct the malfunction.

I repeat, there is no emergency. The sirens you are hearing have inadvertently activated. Crews are being dispatched to correct the malfunction.

Questions involving this inadvertent siren activation should be directed to 330-424-7139.

| Recommended Broadcast Interval: | |
|--|------------------|
| Starting Time | a.m./p.m. |
| Broadcast every <u>15</u> minute | |
| Repeat 3 times after completion of the | first broadcast. |

II-E-16 REV. 37

Enclosure 4

EAS Message - I

SCHOOL EVACUATION NECESSARY

| This message is issued by the Columbiana County Board of Commissioners for the residents of Southeastern Columbiana County to include the City of East Liverpool, Liverpool, Saint Clair and Middleton Townships. | | | |
|---|--|--|--|
| Today a () was declared at the Beaver Valley Power Station. | | | |
| Students attending East Liverpool Schools and the East Liverpool Christian School will be relocated to the Columbiana County Career and Technical Center or the Lisbon David Anderson High School. Employment Development Incorporated, South will be relocated to Columbiana County Career and Technical Center. | | | |
| All Relocation Schools will stay open until the situation terminates or changes. | | | |
| Parents or Guardians are urgently requested to pick up students at the Host Schools, <u>NOT</u> at their regular school. | | | |
| Detailed instructions for school relocations can be found in the BVPS annual mailing titled – Emergency Preparedness Information, the Columbiana-Mahoning County User Friendly Phonebook, and the Columbiana County EMA website. Please stay tuned to this station for further information, Special News Bulletins or EAS messages. | | | |
| Recommended Broadcast Interval: | | | |
| Starting Time a.m./p.m. Broadcast every 15 minute | | | |
| · —— | | | |
| Repeat 3 times after completion of the first broadcast. | | | |

II-E-17 REV. 37

Enclosure 4

EAS Message - J

SITUATION SPECIFIC INFORMATION (To be filled in as the situation arises.)

| his message is issued by the Columbiana County Board of Commissioners. | | |
|---|--|--|
| As a result of an incident at the Beaver Valley Power Station. | | |
| | | |
| | | |
| | | |
| | | |
| lease stay tuned to this station for further information or instructions as they become vailable. | | |
| | | |
| ecommended Broadcast Interval: | | |
| econinended Broadcast Interval. | | |
| Starting Time a.m./p.m. | | |
| Broadcast every 15 minute | | |
| Repeat 3 times after completion of the first broadcast. | | |

REV. 37 II-E-18

ELECTRONIC NOTIFICATION SYSTEM (ENS) / IPAWS CONCEPT OF OPERATIONS

- Authorities The determination to use the ENS/IPAWS is the responsibility of the Columbiana County EMA in coordination with and under the authority of County Commissioners and Ohio EMA.
- Personnel A roster of authorized personnel with access to the ENS/IPAWS
 activation system is maintained by Columbiana County and is available in the
 Columbiana County EOC.
- 3. Training All authorized personnel with ENS/IPAWS access are required to complete FEMA IS-247 in addition to training on the use of the ENS/IPAWS Open Developer Software. Training records are maintained by Columbiana County.
- 4. Maintenance The ENS/IPAWS open developer software is a web-based application that is accessed by devices utilized and maintained by Columbiana County. The County and its vendor have cyber security protections in accordance with IPAWS. All authorized users of the ENS utilize a unique username and password to access the system.
- 5. Security A roster of IPAWS Security Certificates, expiration dates and a recertification schedule are available from Columbiana County.
- Demonstration/Training Tool Columbiana County has the capability to utilize a
 Testing Certificate from FEMA to send test messages to the IPAWS Test Lab and
 utilizes the IPAWS Message Viewer to confirm that message have successfully
 propagated through the IPAWS OPEN system.
- 7. Testing Columbiana County will complete monthly tests of the ENS/IPAWS Open Developer Software with the IPAWS Test Lab to maintain proficiency and to validate the messages are successfully propagated to IPAWS. These tests will be validated using the IPAWS Message Viewer. Test records are maintained in the Columbiana County EOC. Use of the system for actual events (non-REP) will also be used to validate the system.
- 8. Coverage The ENS system will be used to alert residents within the 10-mile Emergency Planning Zone (EPZ) in Columbiana County. The system will make phone calls to all listed phone numbers and businesses as well as residents who have registered in the system. The system also sends text messages and emails to residents who are registered. All residents in Columbiana County receive information annually on how to register in the ENS system. Additionally, Columbiana County will send a Wireless Emergency Alert (WEA) message within the EPZ via IPAWS. The use of both the ENS and WEA messages covers essentially 100% of the residents, businesses, and transients in the EPZ.
- Agreements and Licensing Should an emergency occur at Beaver Valley Power Station; Columbiana County maintains the ability and responsibility to alert the public consistent with the BVPS ANS Design Report.

Columbiana County is an approved IPAWS Public Alerting. A Memorandum of Understanding between the Columbiana County Emergency Services and the Federal

II-E-19 REV. 37

Emergency Management Agency Integrated Public Alert and Warning System (IPAWS) Program Management Office regarding the use of the County Interoperable Systems and IPAWS OPEN Platform for Emergency Networks (IPAWS-OPEN) has been established.

II-E-20 REV. 37

EMERGENCY COMMUNICATIONS

I. PURPOSE

This Section will provide information on Columbiana County's communication system used to maintain communications among principal response organizations during an emergency at the Beaver Valley Power Station (BVPS).

II. EOC COMMUNICATIONS CENTER

- A. The Emergency Operations Center (EOC) Communications Center is located at 215 South Market St. Lisbon, Ohio.
- B. The EOC Communications Center includes those pieces of equipment necessary for the Emergency Management Agency (EMA) to communicate with BVPS and all the other response agencies. The County EMA will review telephone numbers quarterly to ensure timely notification with all agencies. Individual ORO call-down lists are maintained at local dispatch locations.
- C. The Communications Officer is responsible for the activation of the EOC Communications Center. This includes:
 - (1) Ensuring adequate staffing in the EOC Communications Center.
 - (2) Ensuring communications equipment is properly maintained and tested and will keep records of equipment maintenance and results of communications tests.
 - (3) Equipment that interfaces with BVPS or OEMA are tested as per organizational protocol.

III. COMMUNICATIONS SYSTEM

- A. The public telephone system is used as the primary means of communication between the utility, local, county, State and Federal agencies. Upon activation of the County EOC, a Gold Executive Conference (GEC) may be established with BVPS, Columbiana County and the other effected States and Counties. The BVPS radio network is the backup system for notifications in lieu of commercial telephone failure.
- B. Once notification has been made and communication links are established, a telephone with radio backup network will be used to expedite agency communications.
 - (1) Combined equipment in the Sheriff's Dispatch Center and the County EOC's Emergency Communications Center (ECOMS) can access frequencies for the following agencies:
 - (a) Sheriff's Primary Notification Net

II-F-1 REV. 37

- (b) Sheriff's Office/County vehicles
- (c) Mutual Aid Response Organizations
- (d) County Fire/EMS Departments
- (e) Adjacent County Sheriffs
- (f) County Police Departments
- (g) Emergency Management Agencies Adjacent Counties
- (h) Beaver Valley Power Station and the Joint Information Center
- (i) Amateur Radio Emergency Services (ARES)
- (i) State EOC
- (k) County Engineer
- (I) State Field Monitoring Team
- (m) BVPS Emergency Control Center
- (n) American Red Cross
- (o) OSHP
- (p) National Weather Service
- (q) Hospitals and Mental Health Facilities
- (r) Impacted Schools
- (2) Equipment in the EOC will be maintained by Ohio EMA, County EMA, the Utility, or their contracted representatives. (See Enclosure 3)

IV. TWENTY-FOUR (24) HOUR NOTIFICATION/COMMUNICATION

The initial notification call informing County Officials of an emergency at BVPS will come through the Sheriff's Dispatch Center. Once the EOC is activated, all notifications will be conducted through the EOC. The Dispatcher will notify appropriate responders by established procedures. (See Enclosure 1 and 2)

V. COMMUNICATIONS WITH CONTIGUOUS COUNTIES

Procedures are in place at BVPS for notification calls to be placed not only to adjacent County Sheriff's Departments but also to adjacent County Emergency Management Agency Coordinators with radio systems used as back up.

VI. COMMUNICATIONS WITH FEDERAL AGENCIES

County officials can communicate with Federal response organizations through the SHARES HF system. Ohio EMA's primary communications with Federal agencies will be by telephone, with radio as a supporting back-up system (See State Plan).

VII. COMMUNICATIONS WITH MEDICAL UNITS

Mobile medical units (ambulances) have radio communications <u>or cellular phones</u> with Salem Community Hospital and other area hospitals.

II-F-2 REV. 37

VIII. COMMUNICATIONS SYSTEM AUGMENTATION

Columbiana County has mobile Incident Command and Communications trailers available to be deployed as needed.

IX. TESTING OF COMMUNICATION SYSTEMS

The commercial phone communications are used on a daily basis. The radio link is tested weekly with content. Communications drills, including the aspect of understanding the content of messages, are conducted monthly.

X. <u>ACTIVATION AND MANNING OF COUNTY EOC</u>

The staffing and manning of the Columbiana County EOC will be in accordance with the requirements of the emergency classification declared by BVPS.

XI. COMMUNICATIONS AMONG RESPONSE ORGANIZATIONS

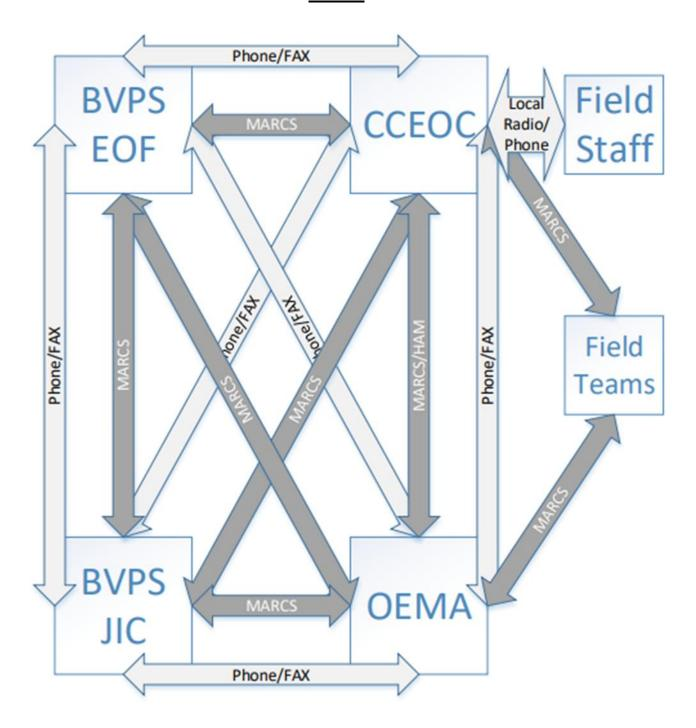
- A. Upon notification of an accident, all Columbiana County response agencies communications will be transmitted from the County EOC.
- B. Communications between primary and secondary response agencies located in the State and County EOC's, field locations, and Utility's EOF will be via telephone with radio as a backup.
- C. State response agencies on location in either the State or County EOC's can communicate with State Field Monitoring Teams through the MARC's radio system or via Amateur Radio organizations including RACES and ARES.
- D. Communications between the States, Counties and Utility will be by commercial telephone, with the BVPS industrial radio as a backup link to the counties.
- E. The primary communicator will be with the County Communications Officer and assigned communicator at each offsite location. An alternate will also be established at each location.

XII. COMMUNICATIONS AMONG MEDICAL PROVIDERS

Fixed medical providers communicate with ambulance services via radio. EOC's primary communication with fixed medical facilities will be via telephone or, secondarily, by dispatching a vehicle equipped with a mobile/handheld radio to the facility.

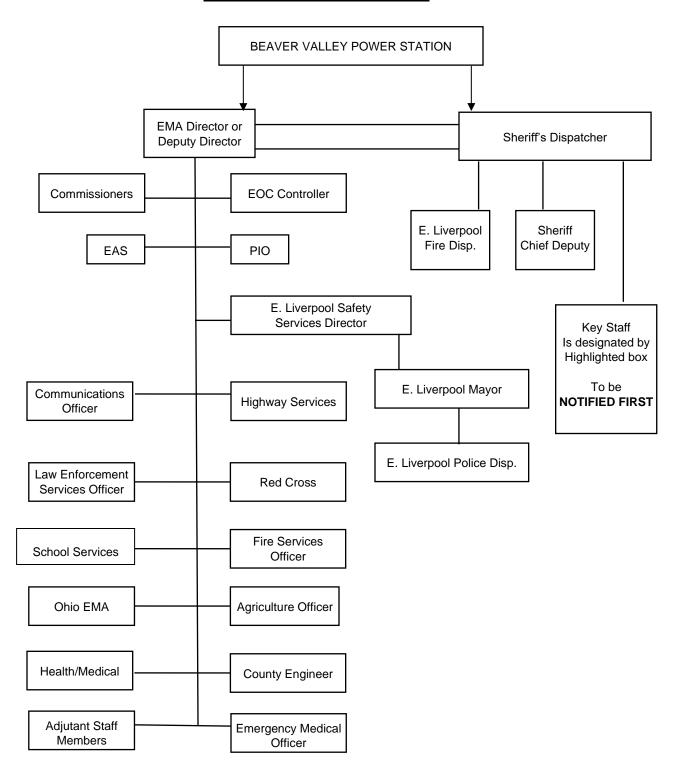
II-F-3 REV. 37

COMMUNICATIONS CHART



II-F-4 REV. 37

NOTIFICATION FLOW CHART



II-F-5 REV. 37

Enclosure 3

COMMUNICATIONS EQUIPMENT LIST

- 1. Commercial phone system.
 - 10 GETS cards for the EOC
- 2. EOC radio assets:
 - vhf amateur transceiver
 - vhf/uhf amateur radio with small msg packet / nbems/fldigi local digital message handling.
 - vhf radio with EMA repeater (ktz241), other local vhf frequencies.
 - vhf amateur radio for the winlink rms packet station that will sendreceive email via vhf for local use.
 - 300-watt vhf amplifier for repeater redundancy on vhf simplex.
 - sage digital endec model 3644, connected to desktop using endec pro software,
 - hf amateur radio for: CISA NCC SHARES hf radio system using the Winlink system.
 - Amateur radio national traffic system (nts) and (nbems/fldigi)
 - Winlink software for high-speed digital messaging on the cisa ncc shares hf radio system.
 - Ohio marcs radio
 - vhf public service radio in radio room
 - uhf public service radio in radio room
 - vhf mobile radio (2) ema vehicles
 - vhf handheld radio cache with EMA repeater and simplex nifog frequencies vhf.
 - uhf handheld radio cache with public service, schools and nifog frequencies uhf.
 - four channel gateway for cross banding EMA public safety vhf and uhf bands.
- 3. Ecomm and Incident Command trailers:
 - EMCOMM;
 - Yaesu ft-991a hf/vhf/uhf radio with digital message capabilities.
 - Yaesu FT-8800 Dual Band VHF/UHF FM amateur radio with crossband repeater built in.
 - Pactor 4 modem ncs cisa ncc shares / mars hf radio system.
 - Portable hf mag mount antennas and wire dipole antennas for hf
 - vhf/uhf amateur radios.
 - vhf public service radio
 - uhf public service radio
 - 600-watt hf amplifier.

II-F-6 REV. 37

- Battery and generator power.
- 2 channel gateway to cross band public safety vhf and uhf bands.

•

- INCIDENT COMMAND;
 - Vhf public service radio
 - Uhf public service radio
 - Vhf (DMR) moto trbo radio
 - Battery and generator power.
- 4. Go kit
 - amateur vhf/uhf dual band radio
 - amateur radio hf/vhf/uhf radio with digital messaging
 - laptop computer with fldigi software
 - printer for message hard copy.
 - 800 3600-watt portable generators for field power.
 - Portable dual band vhf/uhf antenna.
 - Portable wire dipole for hf operations.
- 5. EMA radio equipment at other facilities:
 - Salem Hospital
 - Dual band amateur radio & antenna
 - EMA Repeater radio
 - MARCS Radio
 - ELO Hospital
 - Dual band amateur radio & antenna
 - EMA Repeater radio
 - MARCS Radio
 - CCCTC

Portable uhf antenna for communication with ELO school buses. (stored at EMA)

II-F-7 REV. 37

II-F-8 REV. 37

PUBLIC INFORMATION

I. PURPOSE

This section establishes the guidelines for official release of accurate and timely news bulletins and public information in conjunction with an emergency at the Beaver Valley Power Station (BVPS).

II. TASKS AND RESPONSIBILITIES

- A. All news releases and media contacts at the county government level will be made through:
 - 1. County PIO Officer.
 - In the absence of or assistance to the County PIO, the Clerk to the County Commissioners or other County employees may be designated as the alternate PIO.
 - 3. All Public Inquiry responses will be conducted by the County PIO Officer.
- B. All city, village, and township officers are requested to coordinate news releases and information through the above officials.

III. PROCEDURES

- A. Until activation of the <u>Joint Information Center (JIC)</u>, the County PIO shall ensure that the news media and therefore the citizens are kept informed from the County EOC of events that affect the county. Primary communications with the <u>JIC</u> will be via commercial telephone.
- B. Upon activation of the <u>JIC</u>, county governmental news releases will be made on a periodic basis from the County EOC or through the <u>Joint Information Center (JIC)</u>, to be located in the Pittsburgh Airport Industrial Park Building #3, Spring Run Road Extension, off Flaugherty Run Road, located in Coraopolis, Pennsylvania. The county may be represented at the *JIC* by the State PIO.
- C. Releases will be coordinated at the <u>JIC</u> with participating Federal, State, Utility, and County agencies.
- D. Times of news releases will be announced by the Public Information Officer.
- E. Public information pertaining to an incident may state, but is not limited to:
 - 1. Name of entity issuing the information.
 - 2. Name of facility involved.
 - 3. Date, time, and number of press releases/conference.
 - 4. Geographical or jurisdictional areas involved.
 - 5. Federal, State, County and BVPS coordinating efforts.

II-G-1 REV. 37

SECTION II – PART G

- 6. Protective actions.
- 7. Repeat of information released through EAS/ENS.
- F. Supplemental News Bulletins (SNB) will follow the EAS/ENS message and include initial radiation or hazard release information:
 - 1. Date/time of incident.
 - 2. Brief description of incident.
 - 3. Nature of hazard.
 - 4. Risks involved.
 - 5. Protective actions.
 - 6. Actions taken by operator and local governmental agencies.
- G. If a news release is an update of previously issued information, it should refer to:
 - 1. Changes in incident status.
 - 2. Protective actions to be taken.
- H. News releases will close with a notation as to:
 - 1. Issue date.
 - 2. Number of issues.

IV. FACILITIES

- A. Representatives of the State, Federal and County governments will work together with the utility company's Public Information Officer (PIO). The State PIO in coordination with the County PIO will conduct all press briefings at the <u>JIC</u>.
- B. The media center is located at the <u>Joint Information Center (JIC)</u> at the Pittsburgh Airport Industrial Park Building #3 and is set up according to BVPS procedures.
- C. The county press briefing area:
 - 1. Efforts at the county level should mirror the public information procedures at the State level.
 - The release of information on county response efforts at the UNUSUAL EVENT and ALERT stages of an emergency is the responsibility of the County. Upon declaration of a SITE AREA EMERGENCY, all media inquiries and reporters should be directed to the <u>JIC</u>.
 - a. A separate release point/press briefing area from the <u>JIC</u> may be set up by the County for the convenience of the press, but only information that has already been released or cleared for release should be given out. This will be located at the Columbiana County EOC in a designated office.
 - b. To ensure accuracy and to decrease the possibility of misinformation being released, all press releases should be issued through the <u>JIC</u>.

II-G-2 REV. 37

V. NEWS RELEASES

Periodic news releases to the media will be made concerning the update of emergency planning/actions, and regarding information from public inquiry, and other pertinent resources in the EOC. The information is compiled in the EOC and reviewed and approved by the Executive Group for accuracy and sensitive information before being released by the PIO.

VI. GENERAL PUBLIC INFORMATION AND EDUCATION

- A. BVPS provides for dissemination of information to the public annually regarding how they will be notified and what their actions should be during a radiological emergency. The content of such public information material will be coordinated with the CCEMA and OEMA to ensure that accurate and current information is furnished. This information includes, but is not necessarily limited to, the following:
 - 1. Educational information on radiation.
 - 2. Who to contact for additional information.
 - 3. Respiratory protection.
 - 4. Sheltering.
 - 5. Evacuation routes.
 - 6. The taking of Potassium Iodide (KI).
- B. Means for disseminating this information to the public and with those with access and functional needs, may include, but is not necessarily limited to, the following:
 - 1. Information in the telephone book.
 - 2. Emergency Information mailed to the residential and business population within the plume exposure pathway EPZ annually.
 - 3. Posting in public areas.
 - 4. Other publications, news articles, and advertisements distributed on an annual basis.
 - 5. Posted on the Columbiana County website.
- C. Every residential and business address in the EPZ will be provided with printed information on radiation and an Emergency Planning Packet. This material will inform the public within the Plume Exposure Pathway EPZ on how they will be notified, what their actions should be in an emergency, the agreed upon means of evacuation verification and the location of Reception Centers. Persons with Special needs individuals within the plume exposure pathway EPZ will be identified by mail-in card provided with the Emergency Planning Information packet, which is mailed out annually (Enclosure 1). Information received from returned Special Needs cards will be kept secure in a computer database and in a locked file. Job and Family Services maintains a secure database on Special Needs clients to whom they provide services.

II-G-3 REV. 37

D. CCEMA will coordinate with BVPS and OEMA to develop an annual Materials Packet for members of the news media. Such materials will be designed to acquaint the news media with the County, State and BVPS emergency plans, information concerning radiation, points of contact for release of public information and the need for timely and accurate reporting of information with data for the purpose of preventing the spread of rumors and misinformation. During an emergency, major media will be monitored for accuracy, with corrective actions taken, if necessary, to dispel rumors and maintain reliable public information. In the event of an accident at the BVPS, rumor control numbers will be activated and published at the ALERT Classification level and manned at that time. The lines will be established to prevent unwarranted concern and alleviate problems, which could arise in the event of widespread rumors. Information Services (211) will assist in handling rumor control calls.

Only information previously approved for dissemination will be provided by the Public Inquiry Officer. A Public Inquiry Officer located in the County EOC will notify the County PIO of any recurring concerns so that they can be addressed during press briefings.

- E. A Transient Information Program has been developed for Columbiana County. Information on actions to be taken by transients is included in the information. The Transient Information Packets (consisting of Enclosures 1&2) are placed in locations frequented by non-County residents. The information is updated annually. The Transient Information Packets include what to do if you hear the sirens, where to tune your radio and written information on where to go. Transient locations are identified, and an adequate number of packets are provided to each location. If a transient location requires additional packets, the packets will be provided upon request.
- F. Pets and Service Animals It is anticipated that most people will want to take these "members of their family" with them. Because of the complex challenges that exist during radiological events the only pets that will be considered for monitoring or decontamination are those pets classified as being domesticated service animals (e.g., dogs, cats).

Although it is recognized other species of animals may be categorized as pets/ service animals within individual households the following categories of animals will not be accepted at Reception Centers / Care Centers; animals classified as livestock, exotic, birds, reptiles, amphibians, fish, and arthropods. The American Red Cross manages the Care Centers and will follow the most current guidance.

G. Within the Columbiana – Mahoning County User Friendly Phone directory there is located "Important Emergency Information" to aid the residents of southern Columbiana County should an emergency arise at the Beaver Valley Power Station.

II-G-4 REV. 37

SECTION II – PART G

- H. The State of Ohio has developed and produced a brochure entitled "The Ohio Agriculture Brochure". This brochure is distributed annually to producers, processors, and distributors of food within a 10-mile radius of BVPS in Columbiana County Townships. In the event of a Site Area Emergency or higher classification at BVPS, the brochure will be disseminated to the agricultural community within the entire affected ingestion pathway zone (The State of Ohio Radiological Emergency Preparedness (REP) Plan VI. NUREG-0654 Criteria G.2).
- I. Information is provided to the news media annually to address the requirements of "Media Day" in NUREG 0654 Rev 2, Planning Standard G.5 Media kits with pertinent emergency information (BVPS fact sheets, annual Emergency Information Brochure, and Transient flyers) are assembled by <u>Beaver Valley</u> <u>Power Station</u> and disseminated to the media at annual media day and via US Mail.
- J. Columbiana County EPZ population is less than 5% non-English speaking, so the majority of information is provided in English. Phone #211 "information service" has an interpreter for non-speaking residents, and Columbiana County has contracted translation services through #911.

II-G-5 REV. 37

Enclosure 1 – page 1 EMERGENCY PUBLIC INFOMRATION BROCHURE


(Sample Only) - Copy on file at Columbiana County EMA



II-G-6 REV. 37

Enclosure 1 – page 2 EMERGENCY PUBLIC INFOMRATION BROCHURE

(Sample Only) - Copy on file at Columbiana County EMA



II-G-7 REV. 37

EMERGENCY TRANSIENT INFORMATION

(Sample Only) - Copy on file at Columbiana County EMA

Columbiana County Emergency Alert System

Channel 33 Channel 45

Do you know what to do when the alert siren* sounds?

Turn on your radio or TV!

Radio

WKBN — 570 AM WHOT — 101.1 FM WSOM — 600 AM WOGF — 104.3 FM WOXK — 105.1 FM WMXY — 98.9 FM WBBC 106.1 FM

Television


WFMJ — Channel 21

WKBN — Channel 2

*The Alert Siren Signal is a steady, three-minute tone. The signal would alert the public of an emergency condition at Beaver Valley Power Station. If you hear the Alert signal ... Turn on your radio or TV for instructions.

COLUMBIANA COUNTY OFFICE OF EMERGENCY MANAGEMENT





II-G-8 REV. 37

EMERGENCY FACILITIES AND EQUIPMENT

I. PURPOSE

To assure that principal response organizations within Columbiana County have an awareness of the emergency facilities and equipment available to be utilized during a radiological emergency. The Emergency Management Director/or designee is responsible for the continued readiness of the facility

II. EMERGENCY OPERATIONS CENTER

Once an incident requiring emergency response has been declared at the Beaver Valley Power Station, the County Sheriffs Dispatch will begin his notification procedure. When the warning reaches the Emergency Management Director/ or designee, they will take the necessary steps to open and activate the Emergency Operations Center (EOC). The level of EOC activation will depend upon the emergency action classification level and type of event.

A. Activation and Manning

- The County EOC is located at 215 South Market St. Lisbon, Ohio. Radiological monitoring equipment has been pre-distributed to response organizations. Additional monitoring kits are maintained at the State EOC in Columbus and will be dispatched to Columbiana County with the State Radiological Monitoring Team personnel. These teams may stage at or near the County EOC. Field samples will be collected by State personnel in accordance with <u>The State of Ohio Radiological Emergency Preparedness (REP) Plan</u> and procedures. These samples will be sent to an accredited laboratory for analysis from a pre-determined central point (<u>The State of Ohio Radiological Emergency Preparedness (REP) Plan</u>).
- Beaver Valley Power Station and State monitoring personnel will be dispatched to follow the plume. Their findings will also be forwarded to the County and State EOC's. The BVPS personnel will provide information to the State and County while State Teams are in route to Columbiana County.
- B. The Columbiana County EOC will serve as the operations base for Columbiana County emergency response efforts. Emergency response agencies will send representatives to the County EOC to coordinate their agency's response with the overall effort. An Alternate EOC agreement is being prepared with County Jobs and Family Services. Radiological concerns from BVPS should not require a need to relocate the EOC. The County EOC is comprised of four response groups:
 - 1. The Executive and Analysis Group (Direction & Control, Notification, Public Alert & Notification, Protective Response, Recovery);

II-H-1 REV. 37

- a) The County Commissioners direct and control the emergency response effort; determine major responses to be implemented; issue Protective Action Decisions (PADs) and approve press releases.
- b) EMA Director advises the County Commissioners regarding PADs; activates EAS; initiates siren activation; coordinates overall response effort; secures resources needed for response; maintains readiness, activates and coordinates EOC operations.
- c) The Sheriff directs department response; initiates siren activation; provides EOC security and advises the County Commissioners on Sheriff's Office activities.
- d) The County Engineer advises the Sheriff on the use of roadways, bridges and service areas based on traffic and weather conditions and advises the County Commissioners on department activities.

2. The Assessment Group (Accident Assessment):

- a) The OEMA Resident Radiological Analyst directs the activities of the County Assessment Group; advises the Commissioners on radiological matters; analyzes projected dose rates; and interprets protective action recommendations from BVPS and the State.
- b) The Columbiana County Radiological Officer monitors emergency worker exposure levels; keeps Commissioners, EOC staff and field agencies updated on radiological status; ensures emergency worker exposure limits are not exceeded; implements ODH recommendation to issue KI to emergency workers, institutionalized individuals, and the General Public; collects and forwards PRDs; and maintains radiological records for local and County agencies.
- c) The ODH Representative monitors the informal phone line; and coordinates with the Radiological Officer to control emergency worker exposures.
- d) The OEPA representative will assist with the Dose Assessment process.

3. The Communications Group (Communications) will:

- a) Provide offsite communications, to include emergency notifications and changes in radiological status.
 - OSP/*ESF-13*
 - Sheriff's Department/<u>ESF-13</u>
 - Fire departments/ESF-4
 - Law enforcement/ESF-13
 - Ambulance services/ESF-8
 - Amateur Radio:/ESF-2
 - Bus/*ESF-1*
 - School/ESF-1
 - Special facilities (Hospital, Nursing Homes, Heritage Thermal Services, etc.)

II-H-2 REV. 37

- Pick-up points
- ARC
- County EOC

(Ref.: Section II-F; Emergency Communications)

b) Functions as Supervisor Exposure Director for emergency workers without a functional base of operation.

4. The Operations Group

- a) The <u>Operations Officer</u> ensures equipment in the EOC is operable; gathers information from EOC staff; updates the EMA Director of emergency response activities; sets shift durations; updates incoming staff and ensures coordination among EOC staff members.
- b) The <u>Law Enforcement Officers/ESF-13</u> (<u>Traffic & Access Control, Security</u>) coordinates state and local law enforcement for traffic control, access, and perimeter control; coordinate security in evacuated areas.
- c) The <u>Fire Services Officer/ESF-4 (Fire Services)</u> provides notification of protective actions to local fire/EMS departments; coordinates back-up route alerting, if needed; coordinates resources through mutual aid as requested.
- d) The <u>School Services Officer/ESF-1 (Transportation)</u> notifies schools of protective actions; coordinates the relocation of school students; provides transportation resources for evacuating the general public.
- e) The <u>Job & Family Services Representative/ESF-6 (Social Services)</u> coordinates with the ARC and provides services as required. Will contact the Mental Health and Recovery Services agency as required.
- f) The American Red Cross/ESF-6 (Shelter & Care) representatives from the Columbiana County Red Cross will provide information on number of evacuees expected to arrive at Care Centers and provide assistance as necessary, updates county officials on Care Center activities.
- g) The <u>Health/Medical Officer (Public Health, Social Services)/ESF-8</u> maintains the Special Needs list (ensuring notification of people on this list) and assesses their needs; coordinates with Emergency Medical Services Officer and School Services to ensure arrangements are made for evacuating special needs people.
- h) The <u>Agriculture Services Officer/ESF-11 (Recovery)</u> coordinates with Ohio Dept. of Agriculture to provide information on crop and livestock protection and assess radiological damage on crops and livestock.
- i) The <u>Highway Services Officer/ESF-3 (Highway Maintenance)</u> ensures traffic ability of all evacuation routes, barricade and sign deployment, clearance of road impediments, and locates alternate routes for evacuation.
- j) The <u>Ohio National Guard/ESF-3 Liaison</u> coordinates logistical support for, and assistance for area security patrols, traffic control activities, evacuation efforts, and public information. If requested, the Liaison arranges augmentation of military ambulances to county resources and provides back-up bus drivers.

II-H-3 REV. 37

- k) The <u>Ohio Environmental Protection Agency/ESF-3</u> (Food & Water Purity) representative assists the County EOC with hazardous materials incidents, public water and wastewater concerns and other environmental matters.
- I) The <u>Beaver Valley Power Station Representative</u> provides updates on plant conditions and assists the EOC staff and Executive Group.
- m) The <u>Emergency Medical Services/ESF-8 Officer (Public Health)</u> works with School Services/<u>ESF-1</u> and Health Medical/<u>ESF-8</u> to provide emergency medical care and transportation.

III. RADIOLOGICAL EQUIPMENT

- A. Radiological monitoring kits are provided to local emergency response units by Ohio EMA. The number and contents of kits distributed in the county are established by the Ohio EMA Resident Radiological Analyst (RRA) and are based upon the emergency response duties of specific agencies and to meet response needs based on this plan. Each kit may contain any of the following:
 - 1 Ludlum Model 26-3
 - 1 Dosimeter charger (CDV-750)

Portal monitoring is available in the county; the monitor automatically detects background levels and compares them with predetermined values.

The throughput of the portal is one person every 10 seconds.

Dosimeter packets will also be available for emergency workers. The packets may contain any of the following:

Dosimeter, 0-200 mR range (CDV-138 or equivalent)

Dosimeter, 0-200 R range (CDV-742)

Dosimeter, 0-20 R range (CDV-730 or equivalent)

Optically Stimulated Luminescent Dosimeter (OSLD)

Potassium Iodide (KI) tablets

KI Package Insert

Dosimetry Report Form

- B. All equipment is inventoried and operationally checked. Radiological monitoring kits issued to local emergency response units are calibrated or exchanged annually. Direct-reading dosimeters are leak tested and instruments are calibrated annually and by the Ohio EMA; if necessary, OSLDs are replaced annually by the County's vendor. Maintenance of this equipment is performed per manufacturer's recommendations and is the responsibility of the Ohio EMA RRA who shall ensure that an adequate reserve of kits is maintained at the Columbiana EMA office for exchange or substitution as needed. (See Enclosure 3). Electronic records of maintenance and calibration are retained by the Ohio EMA RRA.
 - B. Columbiana County does not conduct fixed radiation monitoring.

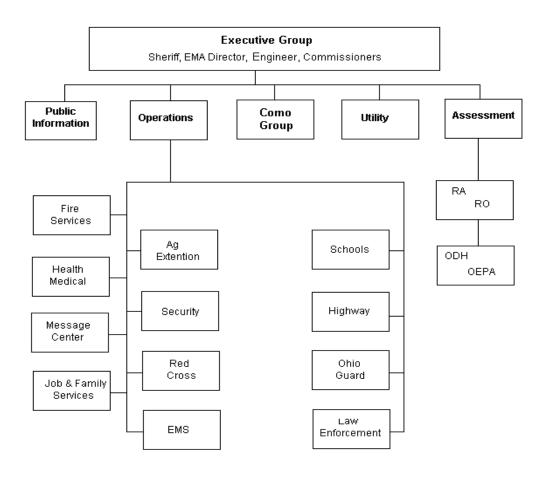
II-H-4 REV. 37

IV. FIELD MONITORING

Dose assessment, Field monitoring, and Interpretation of data is provided to the county by the State of Ohio.

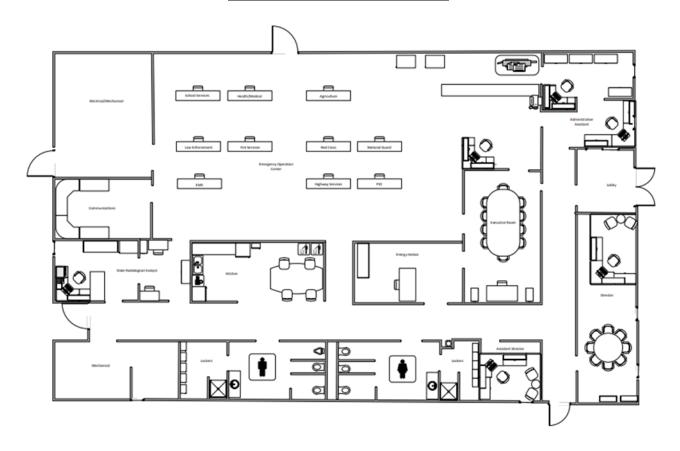
II-H-5 REV. 37

COLUMBIANA COUNTY EOC ORGANIZATION



II-H-6 REV. 37

COLUMBIANA COUNTY EOC



ALTERNATE EOC

Columbiana County also has mobile Incident Command and Communication trailers available to be deployed as needed. An Alternate EOC agreement is in place with County Jobs and Family Services. Radiological concerns from BVPS should not require a need to relocate the EOC.

II-H-7 REV. 37

SECTION II – PART H

Enclosure 3

RADIOLOGICAL MONITORING STATIONS/EQUIPMENT

Radiological Monitoring Kits, Dosimeter Packets, and Portal Monitors are distributed at the following locations.

The kit may contain:

Ludlum Model 26-3

CDV-750 dosimeter charger

The dosimeter packet may contain:

CDV-742 dosimeter, CDV-730 dosimeter, CDV-138, OSLD, Dosimeter Report Form, Packet of KI with relating instructions.

- - Contents of Packets and Kits may be modified as necessary - -

II-H-8 REV. 37

| Organization | Lud 26-3 | 138s | Kits | Kit #s | OSLD xtra | OSLD#s | кі |
|---------------------------------|----------|------|------|------------|-----------|---------|------|
| Beaver Local Sch Bus | 0 | 0 | 30 | 202-231 | | | 30 |
| Calcutta FD | 0 | 0 | 12 | 29-40 | | | 12 |
| Calcutta Healthcare Center | 0 | 0 | 10 | 232-241 | 50 | 421-470 | 150 |
| Columbiana Cnty Ed Serv Cnt Bus | 0 | 0 | 10 | 166-175 | | | 11 |
| Columbiana Cnty EMA 1 | 0 | 0 | 1 | 1 | | | 1 |
| Columbiana Cnty EMA 2 | 0 | 0 | 1 | 2 | | | 1 |
| Columbiana Cnty EMA 3 | 0 | 0 | 1 | 3 | | | 1 |
| Columbiana Cnty EMA 4 | 0 | 0 | 1 | 4 | | | 1 |
| Columbiana Cnty EMA EXTRA | 0 | 45 | 21 | 28,398-420 | 40 | 661-700 | 400 |
| Columbiana Cnty EMA TRAINING | 6 | 0 | 0 | | | | 1 |
| Columbiana Cnty Garage | 0 | 0 | 4 | 96-99 | | | 4 |
| Columbiana Cnty Sheriff | 0 | 0 | 26 | 176-201 | | | 26 |
| Columbiana EMS | 0 | 0 | 4 | 394-397 | | | 4 |
| Community Action Bus CARTS | 0 | 0 | 27 | 124-150 | | | 27 |
| Dixonville FD Liverpool Twp | 0 | 0 | 12 | 270-281 | | | 12 |
| E Liverpool FD | 0 | 0 | 27 | 341-367 | | | 27 |
| E Liverpool Hospt | 0 | 0 | 10 | 380-389 | 70 | 591-660 | 200 |
| E Liverpool PD | 0 | 0 | 4 | 368-371 | | | 4 |
| E Liverpool Water Treatment | 0 | 0 | 4 | 411-415 | | | 4 |
| E Liverpool Sch Bus | 0 | 0 | 25 | 296-320 | | | 25 |
| East Palestine FD | 0 | 0 | 8 | 20-27 | | | 8 |
| Glenmoor FD | 0 | 0 | 6 | 286-291 | | | 6 |
| Heritage Thermal Services | 0 | 0 | 8 | 372-379 | 20 | 571-590 | 20 |
| LaCroft FD Liverpool Twp | 0 | 0 | 10 | 260-269 | 20 | 371-330 | 10 |
| Leetonia FD | 0 | 0 | 4 | 390-393 | | | 4 |
| Liverpool Twp PD | 0 | 0 | 4 | 282-285 | | | 4 |
| Middleton Tw p. FD/EMS | 6 | 0 | 25 | 41-65 | | | 25 |
| New Waterford FD/EMS | 0 | 0 | 4 | 16-19 | | | 4 |
| Ohio DOT | 0 | 0 | 6 | 118-123 | | | 6 |
| Ohio EMA | 0 | 1 | 1 | 5 | | | 1 |
| Ohio National Guard | 0 | 0 | 30 | 66-95 | | | 30 |
| Ohio State Hw y Patrol | 0 | 0 | 18 | 100-117 | | | 18 |
| Orchards of E Liverpool 1 | 0 | 0 | 6 | 321-326 | 35 | 471-505 | 75 |
| Orchards of E Liverpool 2 Rehab | 0 | 0 | 4 | 327-330 | 15 | 506-520 | 20 |
| Allegiant Services(CCDD) | 0 | 0 | 15 | 151-165 | | | 15 |
| Salem Community Hospital | 3 | 10 | 10 | 6-15 | | | 10 |
| St Clair Tw p PD | 0 | 0 | 4 | 292-295 | | | 4 |
| Valley Oaks Care Center | 0 | 0 | 10 | 331-340 | 50 | 521-570 | 150 |
| West Point FD | 6 | 0 | 18 | 242-259 | | | 18 |
| TOTALS | 21 | 56 | 421 | | 280 | | 1369 |

II-H-9 REV. 37

EMERGENCY SUPPLIES/EQUIPMENT

- A. Each EOC Staff member will have available the following supplies:
 - 1. County RER Plan
 - 2. County EOP
 - 3. County Resource Manual
 - 4. Appropriate Standard Operating Guidelines
 - 5. Message Forms
 - 6. Telephones
 - 7. Telephone Books
 - 8. Pens/Pencils
 - 9. Tablets
 - 10. In/Out Box
- B. Fire, police, and ambulance services have necessary equipment required for day-to-day activities (i.e., turnout gear, protective headgear, appropriate respiratory protection, medical supplies, etc.) and will serve as emergency equipment in the event of a radiological incident.
- C. The Red Cross will supply the cots and blankets used at the County Care Centers.

II-H-10 REV. 37

ACTIVATION AND MANNING OF COUNTY EOC

The notification of staff and manning for the Columbiana County EOC will be in accordance with the requirements of the emergency classification declared by the Beaver Valley Power Station follows:

1. UNUSUAL EVENT:

Notification of County EMA. No activation or staffing is required.

2. ALERT:

Notification of the following staff as required:

- 1. County EMA *
- 2. County Commissioner Representative
- 3. Sheriff *
- 4. County Engineer
- 5. Communications Officer
- 6. State Resident Radiological Analyst
- 7. Operations Officer
- 8. Security
- 9. Public Information Officer
- 10. Fire Services/ESF-4 Officer *
- 11. Law Enforcement Services Officer
- 12. Highway Services Officer
- 13. Health/Medical Officer*
- 14. School Services Officer
- 15. Agriculture Officer
- 16. Red Cross
- 17. Message Center Director
- 18. Communicators
- 19. Runners/Loggers/Plotter
- 20. Radiological Officer
- 21. Utility Liaison
- 22. Emergency Medical Services Officer
- 23. Certified Emergency Response Team (CERT)

II-H-11 REV. 37

^{*}EOC will be declared operational when starred positions are staffed.

SECTION II – PART H

3. SITE AREA EMERGENCY:

Activation of the following staff as required:

- 1. County EMA
- 2. County Commissioner Representative
- 3. Sheriff
- 4. County Engineer
- 5. Communications Officer
- 6. State Resident Radiological Analyst
- 7. Operations Officer
- 8. Security
- 9. Public Information Officer
- 10. Fire Services/ESF-4 Officer
- 11. Law Enforcement Services Officer
- 12. Highway Services Officer
- 13. Health/Medical Officer
- 14. School Services Officer
- 15. Agriculture Officer
- 16. Red Cross
- 17. Message Center Director
- 18. Communicators
- 19. Runners/Loggers/Plotter
- 20. Radiological Officer
- 21. Utility Liaison
- 22. Emergency Medical Services Officer
- 23. Certified Emergency Response Team (CERT)

4. GENERAL EMERGENCY:

Requires the same staffing as SITE AREA EMERGENCY

II-H-12 REV. 37

EMERGENCY OPERATIONS CENTER EQUIPMENT, DISPLAYS AND FUNCTIONS

The County EMA maintains the EOC and during emergencies, operates it, ensuring that it remains operational 24 hours a day throughout the emergency. During an emergency, the EOC becomes the operations base of the County government.

A. Functions

- 1) Formulation of appropriate actions for the protection of the public.
- 2) Posting of information and operations data to enhance coordination among response organizations.
- 3) Establishment of central location for coordination of response efforts.
- 4) Provision for work areas for personnel who staff it during emergencies.

B. Equipment

1) Furniture

Tables & Chairs

2) <u>Telecommunications</u> (Ref. Section II-F)

Telephones / Fax machines / Television / AM/FM Radios

3) Office Equipment

Photocopiers / Computers / Typewriter / Message Trays

- 4) Facility Support
 - a) Kitchen Equipment
 - b) Emergency Generator
- 5) <u>Maps</u>
 - a) Sector map with sub-areas
 - b) Radiological monitoring/plume map
 - c) Traffic/Perimeter control map
 - d) Siren location map
 - e) Primary Evacuation Routes map
 - f) Reception Center map
 - g) Field monitoring points map
- 6) Status Boards
 - a) Weather/meteorological status board
 - b) Care Center status board
 - c) Major events status board
 - d) Plant status board
 - e) Field monitoring status board
- 7) Back-Up AC power for the facility is provided by the county Engineer's system, it is tested weekly, and records are available.

II-H-13 REV. 37

SECTION II – PART H

Enclosure 7

Emergency Worker Decon Center / Reception Center Inventory

Administrative Kit

Aprons

Booties

Brush

Bucket

China Markers

Clipboard

Dry Erase Marker

Duct Tape

Garbage Bags

Gloves Latex

Handy wipes

Latex Gloves

Masking tape

Paper Clips

Pencils

Pens

Permanent Marker

Probe covers

Rope

Rubber Gloves

Scissors

Scotch Tape

Shampoo

Soap

Sponge

Stapler w/staples

Surveyor tape

Towels

Utility Knife w/blades

Writing Tablet

Zip Lock Bags

II-H-14 REV. 37

ACCIDENT ASSESSMENT

I. <u>PURPOSE</u>

This section will describe the accident assessment and radiological monitoring activities in the 10-mile Emergency Planning Zone (EPZ) in Columbiana County.

II. OBJECTIVE

Accident assessments are those actions taken to determine the extent and nature of an incident, to determine the stability of the situation, and to determine or project the consequences of the incident. The State of Ohio will assure that assessment will be made independently from the nuclear power plant in the event of a radiological emergency condition. (Ref. The State of Ohio Radiological Emergency Preparedness (REP) Plan).

III. RESPONSIBILITIES

A. <u>Beaver Valley Power Station</u>

Initial assessment of the emergency and evaluation of the radiological release consequences will be performed by Beaver Valley Power Station (BVPS) personnel in accordance with the Station Plan and associated procedures. Based on plant parameters and atmospheric dispersion models, BVPS will determine the projected dose values. Designated BVPS personnel will direct all operations at the Beaver Valley Site, and in the event of an emergency, will advise appropriate State and County governmental agencies of the situation, and will provide recommendations to mitigate the offsite consequences of the incident.

Installed instrumentation systems at the BVPS provide onsite personnel with a continuously updated status of plant system conditions. The facility is manned, on an around-the-clock basis, by a staff of operating personnel who have been thoroughly trained in onsite emergency plans. Consequently, these individuals are in a position to assess the accident and report the assessment and recommendations for protective actions to State and County officials. BVPS operations personnel will accomplish initial offsite monitoring. Monitoring will be continued after the State of Ohio monitoring personnel arrive to assess the offsite radiological impact. The information will be disseminated to State and County EMA organizations to assist in protective action decisions.

B. State Government

The Ohio Department of Health (ODH) has the primary responsibility for accident assessment in the 10-mile EPZ in Columbiana County. ODH is responsible for supplying Potassium Iodide (KI) to County Health Districts for storage/distribution to Schools and the General Public as appropriate.

II-I-1 REV. 37

In addition, ODH supplies KI to the Ohio EMA Resident Radiological Analyst for predistribution to Emergency Workers and Special Facilities in advance of an incident. The Ohio EMA has the primary responsibility for environmental radiological monitoring in the 10-mile EPZ in Columbiana County.

- 1. The State of Ohio will send field monitoring teams with radiological survey instrumentation to pre-selected locations in Columbiana County (Reference <u>The State of Ohio REP Plan</u>, IX. NUREG-0654 Criteria J, for specific locations). The teams will be dispatched from the Ohio EMA Headquarters in Columbus upon declaration of an ALERT, SITE AREA EMERGENCY or GENERAL EMERGENCY at BVPS. The estimated travel time to Columbiana County is three (3) hours. Upon arrival at a staging area, the monitoring teams will then be deployed to designated field monitoring locations. ODH will dispatch personnel to the area to screen and prepare samples for transport to Columbus.
- 2. The State of Ohio FMT's will take air samples and ambient readings and report the results to the State Dose Assessment Team located in the State Emergency Operations Center (EOC). The Field Team Center and County EOC will receive this information concurrently. (Reference <u>The State of Ohio</u> <u>REP Plan</u>, IX. NUREG-0654 Criteria I for activation, notification means, field team composition, transportation, communications, equipment, and deployment times.)
- 3. The State Dose Assessment Team will assess the hazard and consequences of any radiological releases from BVPS based upon field monitoring results and data from the Utility. This assessment will be provided to the Governor or their designated representative in the State EOC. The Governor or their representative, in consultation with other members of the decision-making group, will formulate recommendations for protective actions to be taken. The decision to issue a recommendation for General Public, emergency workers and institutionalized personnel to take KI may be made by the ODH, based upon the EAL or projected dose to the thyroid exceeding 5 rem CDE. All protective action recommendations will be transmitted to the Columbiana County Commissioners or their designated representative via telephone line. State staff will conduct Dose Assessment in the County EOC only as an assistance to the Executive Group. Official Dose Assessment occurs at the State EOC.
- 4. State representatives located in the County EOC will be available to act as advisors to the County Commissioners, as needed on protective action recommendations and dose assessment. They may be:
 - a. Radiological Health Specialist, Ohio Department of Health
 - b. Resident Radiological Analyst, Ohio EMA
 - c. On-Scene Coordinator, Northeast District Office, OEPA.

II-I-2 REV. 37

5. Ingestion Pathway sampling and analysis are provided by the state Ingestion Zone Recovery Reentry Assessment Group (IZRRAG).

C. County Government

- The Columbiana County Commissioners will consider State and Utility recommendations along with other applicable information as the basis for making protective action recommendations to the public in the 10-mile EPZ in Columbiana County.
- 2. Columbiana County Emergency Management Agency maintains a limited radiological monitoring capability within the county. This capability is available for response to radiological incidents and is arranged by the Columbiana County EMA Director. Some of the county radiological monitoring personnel maintain radiological instruments (Ludlum 26-3). The assigned instruments are operationally tested and periodically calibrated (See Section II, Part H, and Paragraph III). These county radiological monitoring personnel will be utilized for contamination monitoring at various Reception Centers and Emergency Worker Decontamination Stations. The County EMA Director will provide technical assistance on all recommendations from BVPS and State accident assessment efforts to the Board of Commissioners and other EOC personnel, as necessary, to assist in the analysis of protective actions.

IV. PROCEDURES

- A. Personnel from the Beaver Valley Power Station will provide recommendations to local government via telephone lines backed up by Beaver Valley Power Station radio systems. Depending upon the severity of the incident Emergency Classification System, County government will respond initially to the recommendations of BVPS until independent assessment can be completed by the State EOC and communicated via State Protective Action Recommendations.
- B. The State has assigned a Resident Radiological Analyst to the Columbiana County EOC to assist the county in the interpretation of the technical information provided by BVPS, State EOC, and State Field Monitoring Teams. The Analyst will be in radio and telephone contact with BVPS. State Radiological Field Monitoring Team (FMT) information is obtained from the State FMT Coordinator located with the County Assessment Group to provide timely information and recommendations to the county emergency response personnel.
- C. All measurements taken in Columbiana County by State monitoring teams will be reported to the Dose Assessment Team in the State EOC, who in turn, will pass information to the County Assessment Group. In addition, the Ohio EMA representative located in the BVPS Emergency Operations Facility may monitor

II-I-3 REV. 37

- radio transmissions of field sampling data. The same information may be obtained directly in the County EOC Communications Center over the State EMA frequency.
- D. The central field monitoring data reception, collection and analysis for the State of Ohio is in Columbus. Radiological environmental samples will be transported to appropriate laboratories for analysis. Collection of field samples from State sampling teams shall be at a sample screening point as established by ODH.

II-I-4 REV. 37

PROTECTIVE RESPONSE

I. PURPOSE

This section identifies the basis for decisions regarding protective actions recommended to the public, the implementation of those protective actions and the provisions made for continued protection of emergency workers and care of evacuees.

II. RESPONSIBILITIES

The Columbiana County Board of Commissioners is responsible for implementation of protective measures for the affected population and emergency workers. The Commissioners will reach their decisions by weighing information, data, and protective action recommendations from BVPS, the State, Federal and local sources. The decision-making process involves comparison of benefits versus risks and any constraints which may result from each particular action under consideration.

III. METHODS OF ACCOMPLISHMENT

- A. An initial call will be made to the Columbiana County Sheriff's Dispatcher over a telephone line from the BVPS with any initial conditions and/or protective action recommendations from the utility.
- B. As the County EOC is manned, the County Commissioners / representative will have the following guidance to assist in the decision-making process:
 - 1. The Beaver Valley Power Station will continue to make recommendations to the County EOC for protective actions as the situation warrants.
 - 2. The County EOC Staff will assist the Commissioners in protective action decisions.
 - 3. A representative from the Beaver Valley Power Station will be present to assist in interpretation of plant status and recommendations.
 - The Ohio EMA Radiological Analyst for Columbiana County (or the Resident Radiological Analyst in the nearest planning zone) will also be present in the EOC to assist in interpretation of data and protective action recommendations.

II-J-1 REV. 37

- 5. The State Assessment Team located in the State EOC and activated at an "ALERT" shall make protective action recommendations through the Governor to County officials via a telephone call/facsimile. Some of the variables that will influence decision making regarding protective actions for the 10-mile Emergency Planning Zone are:
 - a. Projected radiation dose
 - b. Measured radiation dose
 - c. Portion of EPZ affected
 - d. Time available to take action that could reduce radiation doses.
 - e. Radiation dose pathway
 - f. Available resources
 - g. Local weather and/or road conditions
 - h. Plant conditions
 - i. Direction of release
- 6. The criteria established in EPA-400-R-92-001, <u>Manual of Protective Action Guides and Protective Actions for Nuclear Incidents</u>, and the protective action guides established by the Dept. of Health and Human Services/Food and Drug Administration for the ingestion of food, water, and milk.
- 7. The State of Ohio Radiological Emergency Preparedness (REP) Plan.
- 8. Maps/ Evacuation Route monitoring location centers will be maintained and updated annually by county EMA.
- C. Upon arrival in the county, and as they become operational, the State Field Monitoring Team(s) will provide monitoring data to the County and State EOCs.
- D. The State EOC will provide recommendations to the County EOC for protective actions. An Ohio EMA Radiological Analyst will provide guidance.
- E. A means of relocation for residents within the affected area will be via public and private transportation and based on the BVPS evacuation time estimate (See III.T, below).
- F. Means for protection of those with access and functional needs, schools or institutionalized population will be provided by public and private transportation with the Ohio National Guard providing additional transportation, if required, after local resources have been expended. Service is to be established through the implementation of mutual agreements and/or through the military support to civil authorities (ONG) and evacuate in order: Schools, Hospitals, Nursing Homes, Registered Daycares, and Residences.

II-J-2 REV. 37

- G. The use of Radioprotective drugs is addressed in the State Plan.
- H. Care Centers for all county residents residing in the affected area are located within Columbiana County.
- I. Projected traffic capabilities of evacuation routes are listed in Enclosure 1.
- J. Control of access to evacuated areas will be a responsibility of the Columbiana County Sheriff and the Ohio State Highway Patrol.
- K. Due to the location of BVPS the evacuation of site personnel is addressed in the Beaver County, Pennsylvania plan, if employees reach Ohio they are treated as general evacuees.
- L. Columbiana County has a past history of seasonal flooding in low-lying areas due to its geographical location with respect to the Ohio River and its tributaries. Because of these situations, alternate evacuation routes may be required. This decision will be coordinated at the county level as the situation requires.
- M. In complying with NRC requirements for evacuation time estimates, local, county and city agencies were consulted. These agencies provided information and opinions concerning their institution and the overall evacuation procedures for local residents. The Evacuation Time Estimates are periodically updated by the Beaver Valley Power Station and <u>Vistra</u> Corporation.
- N. A small section of Columbiana County is within 5 miles distance from BVPS. Sub-Area 0-1, the eastern end of East Liverpool and Liverpool Township, has only 729 residents. Sub-Area 0-2 extends from 0-1 to the western boundary of the EPZ; this area includes most of East Liverpool and part of Liverpool Township, with 13,440 residents. Sub-Area 0-3, the eastern portion of St. Clair Township, including the community of Calcutta, has 5,304 residents. Farthest north, Sub-Area 0-4 in Middleton Township has only 155 residents (See Attachment-5 for Sub Area description). The EPZ in Columbiana County has a total of 19,628 residents.

Ο.

| EPZ Permanent Resident Population as per ETE "2022" | | | | | |
|---|-----------|------------------|--|--|--|
| Sub-Area | Year 2010 | <u>Year 2020</u> | | | |
| 1 | 798 | <u>729</u> | | | |
| 2 | 14,174 | <u>13,440</u> | | | |
| 3 | 5,428 | <u>5,304</u> | | | |
| 4 | 156 | <u>155</u> | | | |
| TOTAL | 20,556 | <u>19,628</u> | | | |

P. Columbiana County is subject to severe seasonal storms. High winds and rain, coupled with run-off, have contributed to serious flooding of low-lying areas associated with high river levels. Additionally, the County has been threatened from the effects of heavy snowfalls, mud slides and other natural disasters. Any one or a combination of these "adverse" situations can add a period of hours to the overall time for an evacuation. All estimates are, therefore, considered to be conservative in nature.

Q. SPECIAL FACILITIES

Schools and day care facilities within the State of Ohio's portion of the ten-mile radius of BVPS could be evacuated within the time frames indicated in Enclosures 13 and 14. Special attention must be given to the hospitals and nursing homes in the City of East Liverpool, 8-9 miles west of the Beaver Valley Power Station.

R. NOTIFICATION

Notification of an emergency at the BVPS for the State of Ohio is based upon a combination of systems; electronic warnings via sirens, radio, and television messages; and Columbiana County Electronic Notification System (ENS).

R. ETE from 2022 KLD Engineering study

Winter Summer Winter Winter Summer Summer Summer Summer Midweek Midweek Midweek Midweek Weekend Midweek Weekend Weekend Weekend Weekend (1) (3) (5) (7) (10) (12) (13) (14) Midday Midday Evening Midday Evening Evening Roadway Region Good Good Rain/Light Heavy Good Rain/Light Good Rain Rain Weather Weather Snow Snow Weather Weather Event Snow Impact Entire 2-Mile Region, 5-Mile Region, and EPZ 2:55 2:55 3:35 2:2

Table 7-1. Time to Clear the Indicated Area of <u>90</u> Percent of the Affected Population

Table 7-2. Time to Clear the Indicated Area of 100 Percent of the Affected Population

| | Sum | Summer Summer Summer | | | Winter | | | Winter | | Winter | Summer | Summer | | |
|-----------|--|----------------------|---------|------|--------------------|---------|------------|--------|---------|------------|--------|--------------------|---------|---------|
| | Midweek | | Wee | kend | Midweek Weekend | | Midweek | | | Weekend | | Midweek Weekend | Weekend | Midweek |
| Scenario: | (1) | (2) | (3) | (4) | (5) | (6) | (7) | (8) | (9) | (10) | (11) | (12) | (13) | (14) |
| | Mid | day | Mid | lday | Evening | | Midday | | | Midday | | Evening | Evening | Midday |
| Region | Good | Rain | Good | Rain | Good | Good | Rain/Light | Heavy | Good | Rain/Light | Heavy | Good | Special | Roadway |
| | Weather | Ndili | Weather | Nain | Weather | Weather | Snow | Snow | Weather | Snow | Snow | Weather | Event | Impact |
| | Entire 2-Mile Region, 5-Mile Region, and EPZ | | | | | | | | | | | | | |
| R05 | 4:40 | 4:40 | 4:40 | 4:40 | 4:40 | 4:40 | 4:40 | 5:40 | 4:40 | 4:40 | 5:40 | 4:40 | 4:40 | 4:40 |

RO5 is the EPZ within Ohio

II-J-4 REV. 37

T. SPECIAL PROVISIONS

Under adverse conditions the possibility of retention of some or all patients and residents of hospitals and nursing homes in those institutions will be considered. Equipment or materials exist within these structures that can be utilized for the purpose of providing shielding or rendering them as safe as possible from the effects of radiation. The trauma that could result from the attempted movement of elderly infirm, or ICU patients/residents could prove to be more hazardous than the possible effects of radiation.

U. ALTERNATE ROUTES OF EVACUATION

Due to the geographical restrictions placed upon lateral movement within this County by rivers, hills, ravines, etc. and the limited number of bridges across waterways, and other means of bypassing obstacles, there are no preplanned alternate evacuation routes from the 10-mile EPZ. Detours to any evacuation routes for traffic impediments are coordinated with local officials through the County EOC and are communicated by the EOC.

IV. PROTECTIVE ACTIONS - IMPLEMENTATION

There are two types of protective actions which may be recommended by the County Commissioners and broadcast to the public over EAS and County ENS: Sheltering in Place and Evacuation.

A. Sheltering-in-Place

1. Sheltering-in-Place may be recommended for the rapid passage of a plume, or when weather or road conditions indicate that sheltering would be safer than requesting an evacuation.

If Sheltering-in-Place is the protective action recommended to the public, they will be instructed to do the following:

- a. Remain indoors with the ventilation system turned off and doors and windows closed. Limit exposure outside. Ensure that livestock and pets are adequately sheltered. While outdoors, cover the mouth with a cloth. Before returning indoors, leave outer clothing outside.
- b. Monitor local radio/television stations that carry EAS for further instructions/information.
- c. Transients will be informed to take shelter in a public building, such as a police or fire station, library, school, etc.

II-J-5 REV. 37

- d. Schoolchildren will be Sheltered-in-Place, if necessary. Parents should not try to pick them up unless advised. Use the telephone only for emergencies.
- In response to a Sheltering-in-Place recommendation in Columbiana County, the Law Enforcement Officer will coordinate with the Ohio State Highway Patrol, Ohio Department of Transportation (ODOT), local police departments, and the County Engineer's Office as necessary to control access to the affected area.
- 3. The Fire Service Officer in the county EOC will notify local fire departments of the Sheltering-in-Place recommendation.
- 4. Affected citizens with access and functional needs and special facilities, including schools and health care facilities, will be notified of the Sheltering-in-Place recommendation by appropriate County EOC personnel. The County School Services Officer will notify school district superintendents. Health/Medical Officer will notify the health care facility administrators, and other special facilities, in the affected area of the recommendation.
- 5. The EMS Service Officer in the county EOC will notify local ambulance companies of the sheltering recommendation.

B. Evacuation

- 1. If evacuation is the recommended protective action, residents will be instructed to leave the affected area along designated routes and go to specific Reception Centers. At the reception centers, the evacuee and vehicle will be checked for contamination (if potential for contamination exists) and decontaminated as needed. They will then be directed to a Care Center for registration, if necessary. Officials registering evacuees at Care Centers will use the standard American Red Cross forms.
- 2. If an incident occurs while school is in session, the County School Services Officer will notify public school officials of the emergency, including notification of an evacuation recommendation. School officials will ensure that appropriate protective actions are taken for students in their care. Consideration will be given to relocating school children at SITE AREA EMERGENCY, in advance of an evacuation recommendation for the general public. In the event of a rapidly escalating incident, school children will receive priority use of evacuation resources. Children not already picked up by parents will be transported by buses and drivers from school districts within the county. School children living within the EPZ but attending schools outside the EPZ will be retained at their school for parental pickup. Parents will be informed of their child's location through

II-J-6 REV. 37

local radio and television announcements, and internal school electronic notification systems.

- 3. Licensed Day-Care providers are advised of protective actions by the County Health/Medical Officer.
- 4. Most evacuated population will travel in their own vehicles, driving out of the EPZ. (See Enclosure 1 for evacuation routes.) People in need of assistance (such as transportation) will be informed via EAS/ENS messages where to call for assistance. When a decision is made to evacuate the public, school district buses not needed for evacuation of school children will be dispatched to the affected area. People in densely populated areas of the EPZ (East Liverpool) will be picked up at designated transportation pickup points. (See Enclosure 17 for a listing of transportation pickup points.)
- 5. A list of people with Special Needs (mobility impaired, hearing impaired, etc.) is maintained by the County EOC and is available to the County Health/Medical Officer and EPZ fire departments for use in any emergency. The Special Needs listing shall be updated yearly as part of the Public Information Brochure mailed directly to homes within the EPZ. The brochure contains a postpaid mail-in card requesting information on specific needs (including transportation) that could require special attention during an evacuation. The cards are pre-addressed to the Columbiana County EMA who shall ensure that listings available to the Health/Medical Officer are kept up to date. Access and Functional Needs residents will be provided with transportation depending upon their needs.
- The Health/Medical Officer at the Columbiana County EOC will notify affected citizens with access and functional needs and health care facility administrators (hospital, nursing homes, and group homes) of the emergency, including notification of an evacuation recommendation. The administrators will ensure that appropriate protective actions are taken for patients in their facility. The Health Medical/ESF-8 officer will coordinate with receiving facilities to ensure an equal level of care is provided. Transportation requirements beyond the capability of the facility will be reported to the County EOC. Patients unable to ride on a bus will be transported by local emergency medical service ambulance units, supported by necessary other ambulance units, to host facilities in northern Columbiana County. (See Enclosure14 for a listing of health care facilities and respective host facilities.) Other patients will be transported by local school district buses. Residents in group homes will be evacuated by the staff in facility and personal vehicles, with local school district bus support, as needed. Transportation needs for individuals will also be addressed with School Services and/or EMS Officers, (See Enclosure 15)

II-J-7 REV. 37

- 7. Care Centers will be staffed with American Red Cross (ARC) volunteers supported by regular school cafeteria, maintenance, and security personnel. ARC is responsible for management of Care Centers, including registration of evacuees upon their arrival.
- 8. Trained members of local fire departments will monitor evacuees and vehicles at Reception Centers for radiological contamination. All evacuees will be monitored within 12 hours of their arrival at a Reception Center. Appropriate records will be maintained. Those found to be contaminated will be decontaminated at that time. (See Enclosure 2)
- Transportation for evacuees without personal vehicles will be coordinated by the School Services Officer in the EOC through the County School Districts as available. Pick-up points will be located at school and fire departments located in the 10-mile EPZ.
- 10. It is recognized other species of animals may be categorized as pets within individual households. The following categories of animals will not be accepted at Reception Centers for monitoring and decontamination; animals classified as livestock, exotic, birds, reptiles, amphibians, fish, and arthropods.
 - It is likely that pets will be decontaminated to levels preventing the spread of contamination to humans. Monitoring and Decontamination of animals may be delayed due to other priorities.
 - a. All pets will be under the control of their owners at all times. Any animal entering the Reception Center will be collared and on a leash. Under no circumstances should animals be allowed to run freely while at Reception Center locations.
 - b. Monitoring for animals can be accomplished using portal monitors or hand-held portable survey instruments.
 - c. Pet owners will be monitored prior to household pets. If the pet owner is determined to be contaminated, then the pet will automatically be assumed to be contaminated as well.
 - d. For pets requiring decontamination; pet owners will be issued rubber gloves and given detailed instructions on proper decontamination techniques. Decontamination of pets will include washing them with soap and water, or simply using a garden hose to decontaminate.
 - e. Hair, decontamination wash water, excreta, and any other potentially contaminated materials should be collected and held for proper storage and disposal.
 - f. Personnel monitoring forms will be completed for any pets monitored/decontaminated. Forms will be maintained as prescribed by the existing county radiological plan.
 - g. Pet owners will be advised of existing Red Cross policy regarding animals at Care Centers prior to departing the facility.

II-J-8 REV. 37

- 11. Public Emergency Information Forms are mailed annually to every residential and business address in the 10-mile EPZ. Included in this information packet is a Special Needs Information Card to be completed and mailed to the Columbiana County Emergency Management Agency by any person requiring special attention during an evacuation. These cards are sorted and distributed to appropriate fire departments and the fire departments will assist the General Health District in the evacuation of handicapped or disabled persons. The Special Needs list is maintained and updated annually by the County EMA.
- 12. Persons requiring transportation will be evacuated using buses. The School Services Officer is responsible for dissemination of school buses. Public information programs will provide information to the public as to the supplies they should bring to the Care Centers.
- C. **Dose Exceedance:** Permission for an emergency worker to exceed their recommended dose is coordinated through the county EOC (Enc. 7). Requests will be sent to EOC through the Radiological Officer who will consult with the Ohio Department of Health to receive guidance on the request. The RO will advise the Commissioners of the situation to provide approval/denial of the request.
- D. Potassium lodide is a stable compound of iodine. KI is useful for radiological emergency response; it can be taken orally to saturate the thyroid gland with nonradioactive iodine. It blocks the gland's ability to absorb radioactive iodine. KI is only effective against radioiodine and provides no protection from the other inhaled or ingested mixed fission products that are also released during a nuclear power plant loss of containment accident.

All KI is stored in a cool dry location at each offsite response organization identified in the plans and procedures.

KI is to be used in conjunction with the Sheltering or Evacuation protective action recommendation. The taking of Potassium iodine will not be used as a replacement for evacuation. KI is pre-distributed to residents and schools in the ten-mile emergency-planning zone. If an evacuee forgot his KI, additional doses will be distributed at Reception Centers, as needed for transients and residents. (See Enclosure 19)

E. **Traffic/Access Control** is necessary for the implementation of Sheltering-in-Place and Evacuation actions. Access Control consists of both manned and unmanned roadblocks. Access Control will serve to keep unauthorized persons outside of affected areas. Traffic Control will direct evacuees out of the affected area. The Law Enforcement Officer in the EOC will direct all personnel involved in Traffic/Access Control. The Sheriff, based on information concerning what sub-

II-J-9 REV. 37

areas are affected by protective actions, and based on weather and road conditions as supplied to him by the County Engineer, may alter Access Control Points and manpower from those previously designated. (See Enclosure 16)

<u>Traffic/Access Control:</u> County Sheriff's Department / Ohio Highway Patrol <u>Support:</u> Local Police Departments / County & State Highway

Impediments to the flow of evacuation traffic will be addressed on the operations floor by Law enforcement and Highway Services. Alternate evacuation routes will be established through coordination of law enforcement and highways services in the EOC as required. All needed resources and traffic re-route will be approved by the EOC Executive Group.

F. Food, Milk, Water, and Livestock Feed Control is the protective action that entails controlling food, milk, water, and livestock feed supplies which may become contaminated. These actions are potentially necessary for the entire ingestion exposure pathway EPZ. Controls are designed to keep radioactive material out of the human food chain. The EMA Director will provide local coordination for County, State, and Federal agencies involved in controlling food, milk, water and livestock feed supplies. The agriculture services agent will work with local government officials to coordinate the output of information and guidance to public safety officials and the agricultural community.

These agencies will, however, rely heavily upon the resources of the responsible State and Federal agencies, as outlined in Section I. NUREG-0654 Criteria A of *The State of Ohio REP Plan*.

G. For all ingestion pathway planning purposes, Columbiana County will adopt State of Ohio ingestion pathway protective action guidelines. These PAGs are in agreement with USDA recommendations.

V. ADDITIONAL SUPPORT

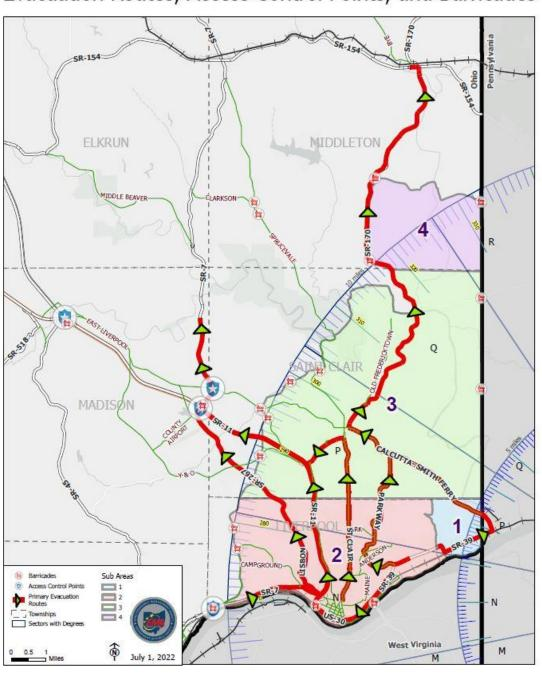
A. Should circumstances dictate a need for additional manpower to operate school buses; provisions for transportation support have been made with the Ohio National Guard. School buses are available for evacuation purposes when a State of Emergency is declared by the state and local governments. The Ohio National Guard (ONG) will receive requested tasks to be conducted from the affected county. The ONG will deploy units based on requested tasks to the staging area as defined by county officials. Dosimetry to include potassium iodide (KI) and training/instructions will be provided by the County RO at the Staging Area. ONG will designate an ONG Dosimetry Coordinator whose purpose is to monitor ONG doses. The ONG Dosimetry Coordinator will work with the County Radiological Officer (RO) to coordinate dose limits and KI as recommended by the Ohio Department of Health.

Enclosure 1

MAJOR EVACUATION ROUTES

COLUMBIANA COUNTY, OHIO

Beaver Valley Power Station Evacuation Routes, Access Control Points, and Barricades



II-J-11 REV. 37

Enclosure 1 (Continued)

EVACUATION ROUTES

- I. PRIMARY EVACUATION ROUTES
 - A. Ohio State Route 267 North (Lisbon Rd)
 - B. County Road 435 North (Parkway Rd)
 - C. Ohio State Route 11 North
 - D. Ohio State Route 170 North
 - E. County Road 430 North (Calcutta-Smith Ferry Rd)
 - F. County Road 428 North (Sprucevale-St. Clair Avenue)
 - G. County Road 447 North (Dresden Avenue)
 - H. Ohio State Route 39 West
 - I. Ohio State Route 7 South

NOTE: For evacuation routes in the city of East Liverpool see Enclosure 12.

II-J-12 REV. 37

Enclosure 1 (Continued)

Columbiana County Primary Evacuation Route Capacities

| NUMBER OF LANES | HOURLY CAPACITY | ROADWAY IDENTITY * |
|-----------------|-----------------|--------------------------|
| 2 | 1575 | Campground Road |
| 4 | 1700 | OH 7, 11 and 39 |
| 4 | 1700 | U.S. 30 |
| 2 | 1700 | Sprucevale-St. Clair Ave |
| 2 | 1350 | OH 267 |
| 2 | 1350 | Calcutta-Smith Ferry Rd. |
| 2 | 1350 | OH 170 |
| 4 | 2250 | ST RT 11 |

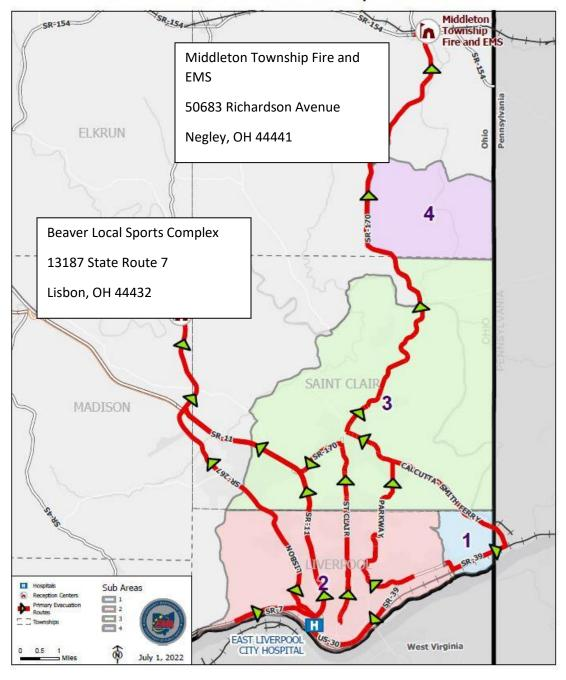
SOURCE: KLD Engineering 2022 ETE

II-J-13 REV. 37

Enclosure 2

RECEPTION CENTER LOCATIONS

Beaver Valley Power Station Evacuation Routes and Reception Centers



RECEPTION CENTERS *

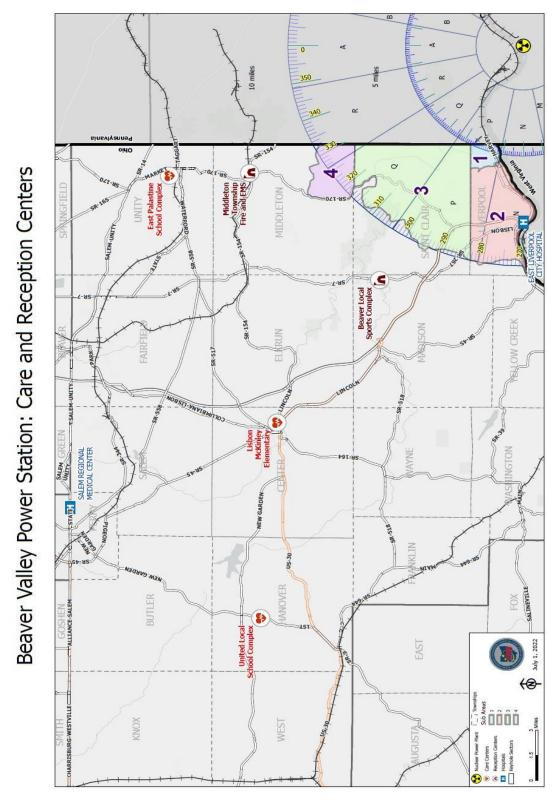
- Middleton Township Fire and EMS 50683 Richardson Avenue Negley, Ohio
- 2. Beaver Local Sports Complex 13187 State Route 7 Lisbon, Ohio 44432

* At Reception Centers evacuees and vehicles will be screened and decontaminated as needed. Directions to the appropriate Care Centers will be provided.

II-J-15 REV. 37

Enclosure 3

AVAILABLE CARE CENTERS Columbiana County, Ohio



II-J-16 REV. 37

Enclosure 3 (Continued)

CARE CENTERS CAPACITY

| | | CAPACITY |
|---------|--|----------|
| 1. | East Palestine School Complex 360 West Grant Street East Palestine, Ohio | 2456 |
| 2. | United Local School Complex 8143 State Route 9 Hanoverton, Ohio | 1559 |
| 3. | Lisbon McKinley Elementary 441East Chestnut St Lisbon, Ohio | 1113 |
| Total (| Capacity in Dedicated Schools | 5128 |

Note:

As per 2020 census:

19,628 is the population for the EPZ. 3,926 is the 20% planning standard.

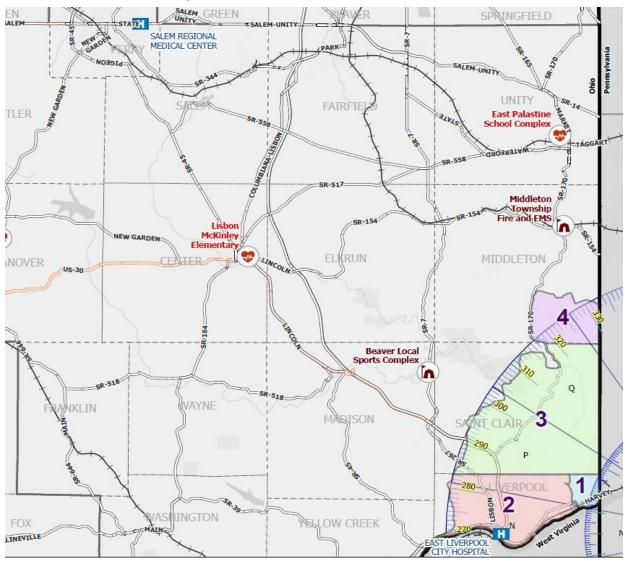
Additional shelters/care centers may be opened as needed by the American Red Cross.

II-J-17 REV. 37

Enclosure 4

PRIMARY HOSPITAL

COLUMBIANA COUNTY, OHIO



HOSPITAL AND MEDICAL CARE FACILITIES

Primary Salem Regional Medical Center

1995 East State Street

Salem, Ohio 330-332-1551

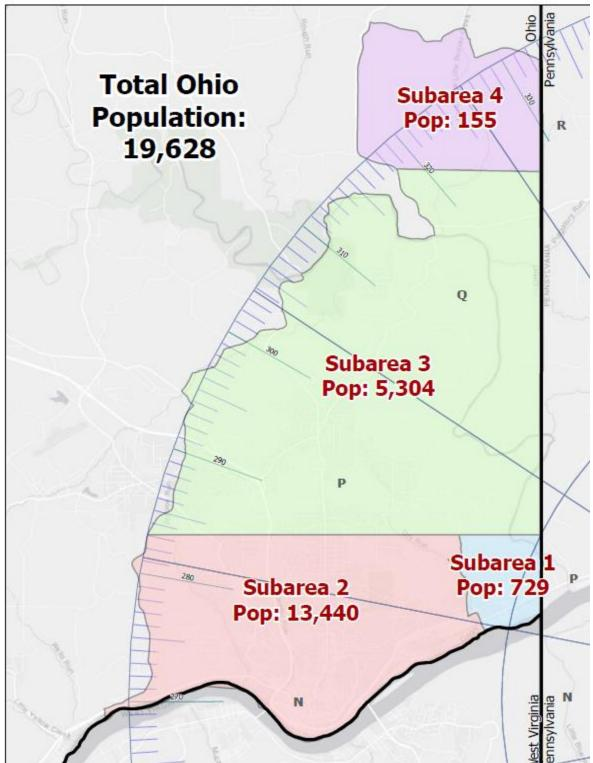
Back-Up. Weirton Medical Center

601 Colliers Way Weirton WV, 26062 304-797-6000

II-J-18 REV. 37

Enclosure 5 - Evacuation Sub Areas and Populations*

Beaver Valley Power Station Ohio Subarea Populations Population data from 2020 US Census. Populations in sub areas calculated using ESRI Community Analyst.



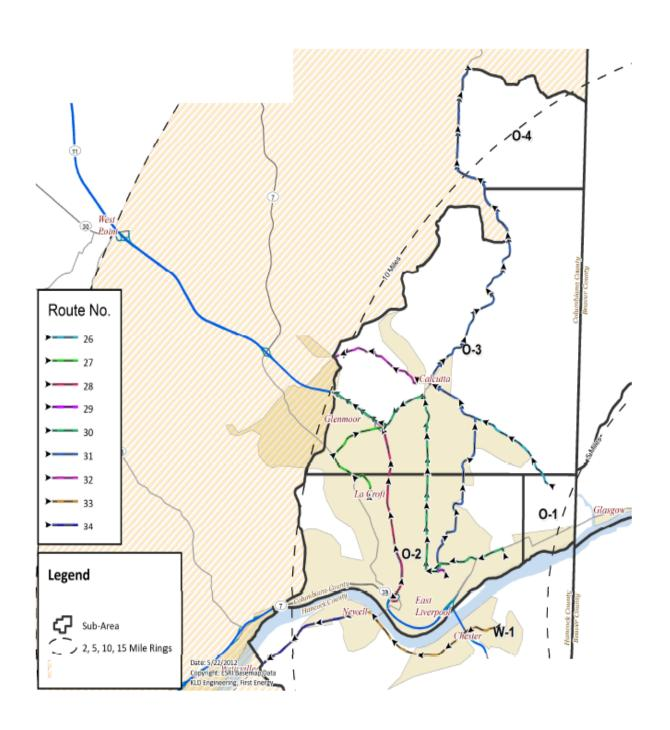
II-J-19 **REV. 37**

Enclosure 5

| | Description of Sub-Area | | |
|------------------|---|--|--|
| Sub Area 1 | The portion of East Liverpool and Liverpool Twp bounded by: | | |
| 200111001 | East of Elizabeth St. and Fisher Rd. | | |
| | South of St. Clair Township. | | |
| | West of Pennsylvania - Ohio border. | | |
| | North of the Ohio River. | | |
| Sub Area 2 | The portion of East Liverpool and Liverpool Twp bounded by: | | |
| | East of Campground Rd. intersecting Annesley Rd. | | |
| | South of St. Clair Township. West of Fisher Rd. and Elizabeth St | | |
| | North of the Ohio River. | | |
| Sub Area 3 | The portion of St Clair Twp bounded by: | | |
| Sub Area 5 | East of Annesley Rd. intersecting Cannons Mills Rd. intersecting | | |
| | Sprucevale Rd. intersecting the Little Beaver Creek intersecting State | | |
| | Route 170. | | |
| | South of Middleton Township. | | |
| | West of Pennsylvania - Ohio border. | | |
| | North of Liverpool Township. The state of the state | | |
| Sub Area 4 | The portion of Middleton Twp bounded by: | | |
| | East of State Route 170. South of Pancake-Clarkson Rd. | | |
| | West of Pennsylvania - Ohio border. | | |
| | North of St. Clair Township. | | |
| Sub Area 1,2 | The portion of East Liverpool and Liverpool Twp bounded by: | | |
| Sub Alea 1,2 | East of Campground Rd. intersecting Annesley Rd. | | |
| | South of St. Clair Township. | | |
| | West of Pennsylvania - Ohio border. | | |
| | North of the Ohio River. | | |
| Sub Area1,2,3 | The portion of East Liverpool and Liverpool Twp., and St Clair Twp bounded by: | | |
| | East of Campground Rd. intersecting Annesley Rd. intersecting Cannons | | |
| | Mills Rd. intersecting Sprucevale Rd. intersecting the Little Beaver Creek, | | |
| | intersecting State Route 170. South of Middleton Township. | | |
| | West of Pennsylvania - Ohio border. | | |
| | North of the Ohio River. | | |
| Sub Area 1,2,3,4 | The portion of East Liverpool and Liverpool Twp., St Clair and Middleton Twp | | |
| Sub Aica 1,2,3,4 | bounded by: | | |
| | East of Campground Rd. intersecting Annesley Rd. intersecting Cannons | | |
| | Mills Rd. intersecting Sprucevale Rd. intersecting the Little Beaver Creek, | | |
| | intersecting State Route 170. | | |
| | South of Pancake-Clarkson Rd. West of Pennsylvania - Ohio border. | | |
| | North of the Ohio River. | | |
| 0.1.4. 0.0.4 | The portion of East Liverpool and Liverpool Twp., St Clair and Middleton Twp | | |
| Sub Area 2,3,4 | bounded by: | | |
| | East of Campground Rd. intersecting Annesley Rd. intersecting Cannons | | |
| | Mills Rd. intersecting Sprucevale Rd. intersecting the Little Beaver Creek, | | |
| | intersecting State Route 170. | | |
| | South of Pancake-Clarkson Rd. | | |
| | West of Pennsylvania - Ohio border for St Clair and Middleton Twp | | |
| | West of Fisher Rd. and Elizabeth St for Liverpool Twp. North of the Ohio River. | | |
| | North of the Onio River. | | |
| Sub Area 3,4 | The portion of St Clair and Middleton Twp bounded by: | | |
| Sub Aica 3,4 | East of Annesley Rd. intersecting Cannons Mills Rd. intersecting | | |
| | Sprucevale Rd. intersecting the Little Beaver Creek, intersecting State | | |
| | Route 170. | | |
| | South of Pancake-Clarkson Rd. West of Pancake-Clarkson Rd. | | |
| | West of Pennsylvania - Ohio border. North of Liverpool Township. | | |
| | - 1401 til til tilvet pott i townsimp. | | |

II-J-20 REV. 37

ETE
Sub-Area and evacuation map



Enclosure 6

AGENCIES AND OTHER SOURCES FOR THIS PORTION OF THE PLAN

The following agencies and references served as sources for the information used in the compilation of this document:

- 1. Columbiana County Emergency Management Agency
- 2. Columbiana County Planning Commission
- 3. Columbiana County Engineer
- 4. Columbiana County Sheriff
- 5. Lisbon Post, OSHP
- 6. U.S. Coast Guard
- 7. U.S. Geological Survey
- 8. Columbiana County Schools Boards and Districts
- 9. Administrators Salem Regional Medical Center East Liverpool City Hospital
- 10. City Officials City of East Liverpool
- 11. KLD Engineering Evacuation Time Estimate

II-J-22 REV. 37

Enclosure 7

PROTECTIVE ACTION GUIDES AND ASSIGNMENT OF PROTECTIVE ACTIONS

A. Overview

Protective actions are measures taken to avoid or reduce the projected dose when the benefits derived from such action are sufficient to offset any undesirable features of the protective action. Protective Action Guides are projected doses to individuals in the County which warrant taking action. The guidance of this plan is responsive to the provisions of the USEPA Manual of Protective Action Guides and Protective Actions for Nuclear Incidents (EPA-400-R-92-001 as the basis for evacuation PAR's.

- B. Incidents at nuclear facilities may range from very small or no releases of radioactive material, having no offsite consequences, to relatively large releases, possibly involving action to minimize radiation exposure to offsite populations. The variability of meteorological conditions, including wind patterns, wind speeds and precipitation has a great effect on offsite consequences. The plume exposure pathway Emergency Planning Zone (EPZ) is a conservative estimate of the area in which protective actions would ever be needed in the event of a design basis accident. Planning and implementation of protective actions within the County will be commensurate with the magnitude of the incident and the projected radiation dose. Basic criteria for determining when protective actions may be appropriate are as follows:
 - Protective actions may be recommended for County populace to be taken for incidents involving actual or potential radioactivity releases resulting in projected TEDE less than 1 rem or to members of the general public. Some preventative or precautionary measures may be prescribed as determined by the State Radiological Dose Assessment Team.
 - The protective actions of sheltering-in-place or evacuation under a Site Area Emergency classification are highly unlikely in Ohio since the nearest affected Ohio area is 4.7 miles from the plant. Criteria for a Site Area Emergency classification state that offsite consequences of radioactive releases will be confined to the site or near-site area.
 - Offsite protective actions will be based on the plant conditions and/or projected dose for the incident. Preparations to implement offsite protective measures will commence upon notification by the Beaver Valley Power Station that projected offsite doses exceed <u>1 to 5 rem projected over 4 days</u> or <u>5 rem CDE projected child thyroid</u> to members of the general public.

II-J-23 REV. 37

PROTECTIVE ACTION GUIDES AND ASSIGNMENT OF PROTECTIVE ACTIONS

C. <u>Emergency Phase</u>

The period addressed by this chapter is denoted as the "early phase". This is somewhat arbitrarily defined as the period beginning at the projected (or actual) initiation of a release and extending to a few days later, when deposition of airborne materials has become available to permit reliable decisions about the need for longer term protection. During the early phase of an incident, doses may accrue both from airborne and from deposited radioactive materials.

For the purpose of planning, it will usually be convenient to assume that the early phase will last for four days -- that is, that the duration of the primary release is less than four days, and that exposure to deposited materials after four days can be addressed through other protective actions, such as relocation, if this is warranted.

D. Exposure Pathways

The PAGs for members of the public refer only to doses incurred during the early phase. These may include external gamma dose and beta dose to the skin from direct exposure to airborne materials and from deposited materials, and the committed dose to internal organs from inhalation of radioactive material.

Individuals exposed to a plume may also be exposed to deposited material over longer periods of time via ingestion, direct external exposure, and inhalation pathways. Because it is usually not practicable, at the time of an incident, to project these long-term doses and because different protective actions may be appropriate, these doses are not included in the dose specified in the PAGs for the early phase.

- The first exposure pathway from an accidental airborne release of radioactive material will often be direct exposure to an overhead plume of radioactive material carried by winds. The detailed content of such a plume will depend on the source involved and conditions of the incident.
- 2. A second exposure pathway occurs when people are directly immersed in a radioactive plume, in which case radioactive material is inhaled (and the skin and clothes may also become contaminated), (e.g., when particulate materials or radioiodine's are present). When this occurs, internal body organs as well as the skin may be exposed. Although exposure from

II-J-24 REV. 37

materials deposited on the skin and clothing could be significant, generally will be less important than that from radioactive material taken into the body through inhalation. This is especially true if early protective actions include washing exposed skin and changing clothing.

3. As the passage of a radioactive plume containing particulate material and/or radioiodine progresses, some of these materials will deposit onto the ground and other surfaces and create a third exposure pathway. People present after the plume has passed will receive exposure from gamma and beta radiation emitted from these deposited materials. If large quantities of radioiodine's or gamma-emitting particulate materials are contained in a release, this exposure pathway, over a long period, can be more significant than direct exposure to gamma radiation from the passing plume.

E. The Protective Action Guides

The PAGs for response during the early phase of an incident are summarized in Table 2-1. The PAG for evacuation (or, as an alternative in certain cases, sheltering) is expressed in terms of the projected sum of the effective dose equivalent from external radiation and the committed effective dose equivalent incurred from inhalation of radioactive materials from exposure and intake during the early phase.

The PAG for the administration of stable iodine is specified in terms of the committed dose equivalent to the projected thyroid from radioiodine. This more complete guidance updates and replaces previous values, expressed in terms of whole-body dose equivalent from external gamma exposure and thyroid dose equivalent from inhalation of radioactive iodine that were recommended in the 1980 edition of this document. <u>FDA recommends that KI be administered to both child and adult at the lowest interventional threshold 5 rem CDE projected child thyroid dose from radioactive iodine (Ref: FDA Dec 2002).</u>

1. Evacuation and Sheltering-in-Place

In summary, this analysis indicates that evacuation of the public will usually be justified when the projected dose to an individual is one rem. The analysis also shows that, at this radiation dose, the risk avoided is usually much greater than the risk from evacuation itself.

II-J-25 REV. 37

PROTECTIVE ACTION GUIDES AND ASSIGNMENT OF PROTECTIVE ACTIONS

Although the PAG is expressed as a range of 1-5 rem, it is emphasized that, under normal conditions, evacuation of members of the general population should be initiated for most incidents at a projected dose of 1 rem.

Sheltering-in-Place may be preferable to evacuation as a protective action in some situations. Because of the higher risk associated with evacuation of some special groups in the population (e.g., those who are not readily mobile), sheltering may be the preferred alternative for such groups as a protective action at projected doses up to 5 rem. In addition, under unusually hazardous environmental conditions use of sheltering-in-place at projected doses up to 5 rem to the general population (and up to 10 rem to special groups) may become justified. Sheltering-in-Place may also provide protection equal to or greater than evacuation due to the nature of the source term and/or in the presence of temporal or other site-specific conditions. Illustrative examples of situations or groups for which evacuation may not be appropriate at 1 rem include: a) the presence of severe weather, b) competing disasters, c) institutionalized persons who are not readily mobile, and d) local physical factors which impede evacuation. situations or groups for which evacuation at 1 rem normally would be appropriate include: a) an incident which occurs at night, b) an incident which occurs when children are in school, and c) institutionalized persons who are readily mobile. Evacuation seldom will be justified at less than 1 rem.

In general, sheltering-in-place should be preferred to evacuation whenever it provides equal or greater protection. Sheltering-in-Place should always be implemented in cases when evacuation is not carried out at projected doses of 1 rem or more.

Analyses for some hypothesized accidents, such as short-term releases of transuranic materials, show that sheltering-in-place in residences and other buildings can be highly effective at reducing dose, may provide adequate protection, and may be more effective than evacuation when evacuation cannot be completed before plume arrival (DO-90). However, reliance on large dose reduction factors for sheltering should be accompanied by cautious examination of possible failure mechanisms, and except in very unusual circumstances, should never be relied upon at projected doses greater than 10 rem.

II-J-26 REV. 37

PROTECTIVE ACTION GUIDES AND ASSIGNMENT OF PROTECTIVE ACTION

| Table 2-1 PAG's for the Early Phase of a Radiological Incident | | | | | | | |
|--|---|--|--|--|--|--|--|
| Protective Action | PAG (projected dose) | Comments | | | | | |
| Evacuation (or sheltering-in- place) (a) | 1-5 rem TEDE (b) and/or 5 rem CDE (c) | Evacuation (or, for some situations, sheltering-in-place (a) should be initiated at 1 rem. | | | | | |
| Administration of stable iodine | 5 rem CDE(<i>c</i>) | Requires approval of State medical officials. | | | | | |

- (a) Sheltering-in-Place may be the preferred protective action when it will provide protection equal to or greater than evacuation, based on consideration of factors such as source term characteristics, and temporal or other sitespecific conditions.
- (b) The sum of the effective dose equivalent resulting from exposure to external sources and the committed effective dose equivalent incurred from all significant inhalation pathways during the early phase. Committed dose equivalents to the thyroid and to the skin may be 5 and 50 times larger, respectively.
- (c) Committed dose equivalent-CDE projected child thyroid dose from radioiodine.

2. Thyroid and Skin Protection

Since the thyroid is at disproportionately high risk for induction of nonfatal cancer and nodules, compared to other internal organs, additional guidance is provided to limit the risk of these effects (see footnote to Table 2-1). In addition, effective dose, the quantity used to express the PAG, encompasses only the risk of fatal cancer from irradiation of organs within the body, and does not include dose to skin. Guidance is also provided, therefore, to protect against the risk of skin cancer (see Table 2-1, footnote b).

II-J-27 REV. 37

PROTECTIVE ACTION GUIDES AND ASSIGNMENT OF PROTECTIVE ACTIONS

The use of stable iodine to protect against uptake of inhaled radioiodine by the thyroid is recognized as an effective alternative to evacuation for situations involving radioiodine releases when evacuation cannot be implemented, or exposure occurs during evacuation. Stable iodine is most effective when administered immediately prior to exposure to radioiodine. However, significant blockage of the thyroid dose can be provided by administration within one or two hours after uptake of radioiodine. Evacuation and the administration of stable iodine may be considered for exposure situations in which the committed dose equivalent to the child thyroid is 5 rem or greater.

Washing and changing clothing is recommended primarily to provide protection from beta radiation from radioiodine and particulate materials deposited on the skin or clothing. Calculations indicate that dose to skin should seldom, if ever, be a controlling pathway. However, it is good radiation protection practice to recommend these actions, even for alpha-emitting radioactive materials, as soon as practical for persons significantly exposed to a contaminating plume (i.e., when the projected dose from inhalation would have justified evacuation of the public under normal conditions).

F. Dose Projection

The PAGs are expressed in terms of projected dose. However, in the early phase of an incident, parameters other than projected dose may frequently provide a more appropriate basis for decisions to implement protective actions.

Emergency response plans for facilities should make use of Emergency Action Levels (EALs), Emergency Action Levels related to plant conditions at commercial nuclear power plants are discussed in Section 2 to NUREG-0654 Rev. 1, based on in-plant conditions, to trigger notification of and recommendations to offsite officials to implement prompt evacuation or sheltering in specified areas in the absence of information on actual releases or environmental measurements. Later, when these data become available, dose projections based on measurements may be used, in addition to plant conditions, as the basis for implementing further protective actions.

II-J-28 REV. 37

PROTECTIVE ACTION GUIDES AND ASSIGNMENT OF PROTECTIVE ACTIONS

Doses incurred prior to initiation of a protective action should not normally be included. Similarly, doses that might be received following the early phase should not be included for decisions on whether or not to evacuate or shelter.

In practical applications, dose projection will usually begin at the time of the anticipated (or actual) initiation of a release. For those situations where significant dose has already occurred prior to implementing protective action, the projected dose for comparison to a PAG should not include this prior dose.

G. <u>Guidance for Controlling Doses to Workers under Emergency Conditions</u>

The PAGs for protection of the general population and dose limits for workers performing emergency services are derived under different assumptions. PAGs consider the risks to individuals, themselves, from exposure to radiation, and the risks and costs associated with a specific protective action. On the other hand, workers may receive exposure under a variety of circumstances in order to assure protection of others and of valuable property. These exposures will be justified if the maximum risks permitted to workers are acceptably low, and the risks or costs to others that are avoided by their actions outweigh the risks to which workers are subjected.

Workers who may incur increased levels of exposure under emergency conditions may include those employed in law enforcement, firefighting, radiation protection, civil defense, traffic control, health services, environmental monitoring, transportation services, and animal care. In addition, selected workers at institutional, utility, and industrial facilities and at farms and other agribusiness may be required to protect others, or to protect valuable property during an emergency. The above are examples, not designations of workers that may be exposed to radiation under emergency conditions. Occupational dose limits for these individuals for their daily work are set by their individual organizations in accordance with all local, state, and federal regulations.

Guidance on dose limits for workers performing emergency services is summarized in Table 2-2. These limits apply to doses incurred over the duration of an emergency. That is, in contrast to the PAGs, where only the future dose that can be avoided by a specific protective action is considered, all doses

II-J-29 REV. 37

PROTECTIVE ACTION GUIDES AND ASSIGNMENT OF PROTECTIVE ACTIONS

received during an emergency are included in the limit. Further, the dose to workers performing emergency services may be treated as a once-in-a-lifetime exposure, and not added to occupational exposure accumulated under nonemergency conditions for the purpose of ascertaining conformance to normal occupational limits if this is necessary. However, any radiation exposure of workers that is associated with an incident, but accrued during non-emergency operations, should be limited in accordance with relevant occupational limits for normal situations. The Federal Radiation Protection Guidance for occupational exposure recommends an upper bound of five rem per year for adults and one tenth this value for minors and the unborn (EPA-87). We recommend using this same value here for the case of exposures during an emergency. To assure adequate protection of minors and the unborn during emergencies, the performance of emergency services should be limited to non-pregnant adults. As in the case of normal occupational exposure, doses received under emergency conditions should also be maintained as low as reasonably achievable (e.g., use of stable iodine, where appropriate, as a prophylaxis to reduce thyroid dose from inhalation of radioiodine's and use of rotation of workers). The recommendation for KI administration is for all categories of individuals (i.e., general public, emergency workers and institutionalized) working inside the evacuated sub-area of the 10-mile EPZ or need to enter the evacuated sub-area to take their potassium iodide (KI) tablets at the same time and the same sub-areas that are recommended to evacuate or shelter: during the declaration of a nuclear power plant general emergency.

Doses to all workers during emergencies should, to the extent practicable, be limited to 5 rem. There are some emergency situations, however, for which higher exposure limits may be justified. Justification of any such exposure must include the presence of conditions that prevent the rotation of workers or other commonly used dose reduction methods. Except as noted below, the dose resulting from such emergency exposure should be limited to 10 rem for protecting special property, and to 25 rem for life saving activities and the protection of large populations. In the context of this guidance, exposure of workers that is incurred for the protection of large populations may be considered justified for situations in which the collective dose avoided by the emergency operation is significantly larger than that incurred by the workers involved. All workers are to report and have them recorded every 30 minutes. As workers

II-J-30 REV. 37

PROTECTIVE ACTION GUIDES AND ASSIGNMENT OF PROTECTIVE ACTIONS

approach their limits, they will be replaced, if practical. Declared pregnant females and those under 18 years of age will not be permitted to act as emergency workers.

Situations may also rarely occur in which a dose in excess of 25 rem for emergency exposure would be unavoidable in order to carry out a lifesaving operation or to avoid extensive exposure of large populations. It is not possible to prejudge the risk that one should be allowed to take to save the lives of others. However, persons undertaking any emergency operation in which the dose will exceed 25 rem to the whole body should do so only on a voluntary basis and with full awareness of the risks involved, including the numerical levels of dose at which acute effects of radiation will be incurred and numerical estimates of the risk of delayed effects. In emergency life-saving situations the decision to exceed this dose will be coordinated with the Radiological Officer in the County EOC <u>and the State EOC-ESF-10</u>.

Some workers performing emergency services will have little or no health physics training, so dose minimization through the use of personalized protective equipment can reduce dose from inhalation, and clothing can reduce beta dose. Stable iodine is also recommended for blocking thyroid uptake of radioiodine in personnel involved in emergency actions where atmospheric releases include radioiodine. The decision to issue stable iodine should include consideration of established State medical procedures, and planning is required to ensure its availability and proper use.

II-J-31 REV. 37

Enclosure 7 (Continued) PROTECTIVE ACTION GUIDES AND ASSIGNMENT OF PROTECTIVE ACTIONS

| Table 2-2 | | | | | | |
|--|--|--|--|--|--|--|
| Guidance on Dose Limits For Workers Performing Emergency Services | | | | | | |
| Dose Limit (a) (rem) | Function | | | | | |
| 5 | All | | | | | |
| 10 REM | EWs assigned to the care of special populations (i.e., nursing homes, hospitals, jails) or special facilities (i.e., water treatment facilities) where protective actions are being implemented. | | | | | |
| * 25 REM | EWs assigned tasks inside the plume exposure EPZ. (NOTE: Does not apply to field monitoring teams; their limit remains at 5 REM.) (i.e., lifesaving or protection of large populations) | | | | | |
| ** greater than 25 REM | EWs voluntarily accepting the risk of exceeding the PAG to save lives or protect large populations. | | | | | |

NOTE: During any incident, the Ohio Department of Health (ODH) may decide to lower these exposure limits.

(a) Sum of external effective dose equivalent and committed effective dose equivalent to non-pregnant adults from exposure and intake during an emergency situation. Workers performing services during emergencies should limit dose to the lens of the eye to three times the listed value and doses to any other organ (including skin and body extremities) to ten times the listed value. These limits apply to all doses from an incident, except those received in unrestricted areas as members of the public during the intermediate phase of the incident.

II-J-32 REV. 37

^{*} Exposure limit reverts back to 5 REM following the emergency phase of the incident.

^{**} Trained personnel may exceed the 25 REM limit for the listed functions; the approval must be coordinated with the Radiological Officer in the County EOC and <u>ODH-ESF-10 at the State EOC</u>, they SHOULD receive a briefing. Any exposure of 75 REM MUST be reported to ODH.

Enclosure 7 (Continued) PROTECTIVE ACTION GUIDES AND ASSIGNMENT OF PROTECTIVE ACTIONS

EMERGENCY WORKER PROTECTIVE ACTION GUIDELINES (PAG) <u>EXPOSURE LIMITS</u>

| Emergency Worker ¹ Dose Limits during the Emergency Phase ² | | | | | | |
|---|-----------------------------------|---------------------------------|--|--|--|--|
| Activity | Dose Limit (TEDE) ³ | Dosimeter Limit ⁴ | Condition | | | |
| Field Teams | 5 rem | 1 R | | | | |
| Outside EPZ | 5 rem | 5 R | | | | |
| Protecting valuable property (Special Facilities) | 10 rem | 2 R | Lower dose not practicable | | | |
| Lifesaving or protection of large populations (Inside EPZ) | 25 rem | 5 R | Lower dose not practicable | | | |
| Lifesaving or protection of large populations | > 25 rem | | Only on a voluntary basis to persons fully aware of the risks involved | | | |

¹ Emergency Workers are limited to non-pregnant adults performing emergency services.

Administrative Instructions during the Emergency Phase

- 1. Direct-Reading Dosimeters (DRDs) and Electronic Personal Dosimeters (EPDs) are to be read at intervals as prescribed by the Ohio Department of Health (ODH), but no less frequently than every 30 minutes.
- 2. Exposures, in 1R increments, are to be reported by the worker to the organization's designated Safety Officer (SO) or Dosimeter Coordinator (DC). Organization SOs (or DCs) report exposures to the County Radiological Officer. County Radiological Officers are to forward reported exposures to ODH in Columbus. State organizations may bypass the County Radiological Officer and report through their chain-of-command.
- 3. Personnel should not remain in areas exceeding 1 R/hr unless performing lifesaving operations.
- 4. Emergency Workers, who are willing to voluntarily exceed 25 rem TEDE during lifesaving operations, must have their proposed activities evaluated by ODH to compare the risk versus the benefit.

| Worker ¹ Dose Limits during the Intermediate Phase ² | | | | | | |
|--|-----------------------------------|---------------------------------|-----------|--|--|--|
| Activity | Dose Limit (TEDE) ³ | Dosimeter Limit ⁴ | Condition | | | |
| All activities | 5 rem | 5 R | | | | |

II-J-33 REV. 37

² The Emergency Phase ends when the release has terminated, the public is evacuated, and valuable property has been protected.

³ Total Effective Dose Equivalent (TEDE) is the sum of external exposures and internal doses accumulated over the duration of the emergency phase and treated as a once-in-a-lifetime exposure. Eye lens dose should be limited to three times and skin/extremities dose limited to ten times the listed values.

⁴ Dosimeters record only the external exposure component of TEDE. To reasonably ensure that the TEDE limits are not exceeded due to internal doses from inhalation, ingestion, injection, and absorption, a reduction factor may be applied. These values may be revised as more information, particularly the isotopes involved, becomes available during the incident.

- ¹ Workers are limited to non-pregnant adults performing essential services.
- ² The Intermediate Phase ends when reliable environmental measurements have become available and additional protective actions are completed.
- ³ Total Effective Dose Equivalent (TEDE) is the sum of external exposures and internal doses, accumulated over the duration of one year. Intermediate Phase doses are treated separately from any doses accumulated during the Emergency Phase. Eye lens dose should be limited to three (3) times and skin/extremities dose limited to ten (10) times the listed value.
- ⁴ Dosimeters record only the external exposure component of TEDE. To reasonably ensure that the TEDE limits are not exceeded due to internal doses from inhalation, ingestion, injection, and absorption, a reduction factor may be applied. These values may be revised as more information, particularly the isotopes involved, becomes available during the incident.

Administrative Instructions during the Intermediate Phase

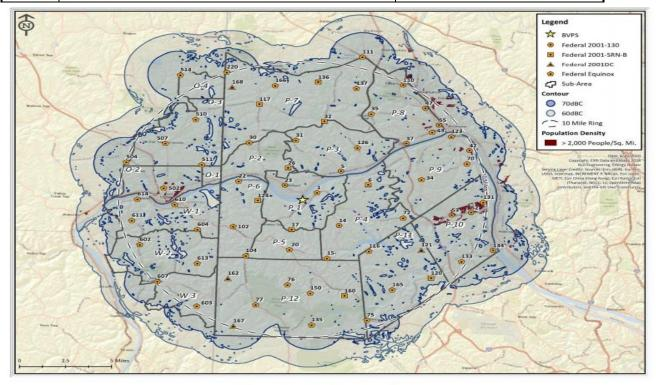
- 1. Direct-Reading Dosimeters (DRDs) and Electronic Personal Dosimeters (EPDs) are to be read at intervals as prescribed by the Ohio Department of Health (ODH), but not less than every 30 minutes.
- 2. Personnel should not enter areas exceeding 1 R/hr.

II-J-34 REV. 37

Enclosure 8

SIREN LOCATIONS

| Siren | | |
|-------|---|-------------------|
| No. | Location | Municipality |
| | | |
| 502 | Playground, off Orchard Grove | E. Liverpool City |
| | | |
| 504 | Annesley Rd., south of Lisbon Rd. (Rt. 267) | St. Clair Twp. |
| | | |
| 507 | Lindell Rd. at Calcutta V.F.D. | St. Clair Twp. |
| | | |
| 510 | Croxall Rd at Faith Community Church | St. Clair Twp. |
| | | |
| 511 | Stagecoach Rd. and Fisher Ave. (Rt. 1130) | St. Clair Twp. |
| | | |
| 514 | Rt. 170, south of Pancake-Clarkson Rd. | Middleton Twp. |
| | | |



Siren Coverage Map for the BVPS EPZ

II-J-35 REV. 37

Enclosure 9

EMERGENCY WORKER ASSIGNMENT DOSE

| TYPE 1 | ASSIST IN EVACUATION / | SAVE LARGE ACCUMULA | TED DOSE INSIDE EPZ | |
|--------------------|------------------------|------------------------------------|--|--|
| LIMIT TURN-BACK | = 25R = 5R | Police Department | Traffic Control | |
| | | Fire Department | Third Tier Backup Route Alerting | |
| | | Bus Drivers | Evacuation | |
| | | EMS | Evacuation | |
| | | Amateur Radio | School Bus Pick-up Points EL Bus Garage | |
| TYPE 2 | PROTECT SPECIAL PROP | FRTIFS | INSIDE EPZ | |
| LIMIT TURN-BACK | = 10R = 2R | Critical Worker | Nursing Home Hospital | |
| | | Utility Worker | Heritage Thermal Services | |
| | | Fire Department | Hospital/Nursing Home Fires | |
| | | Amateur Radio | Nursing Homes | |
| TYPE 3 | EMERGENCY WORKERS (| GENERAL) | OUTSIDE EPZ | |
| LIMIT TURN-BACK | = 5R = 5R | Fire Department | EWDC Reception Centers Fighting general fire | |
| | | Police Department | Access Control | |
| | | EMS | Evacuation | |
| | | Amateur Radio | Care Center EWDC Reception Center EL City Hall | |
| | | ODOT and CCDOT | Road Work | |
| | - | Field Teams | Collecting samples | |
| | INTERMEDIATE PHASE | | INSIDE EPZ | |
| LIMIT | = 5R | All Recovery / Re-Entry activities | | |
| TURN-BACK | = 5R | All locations | | |

Enclosure 10

OHIO ADMINISTRATIVE CODE

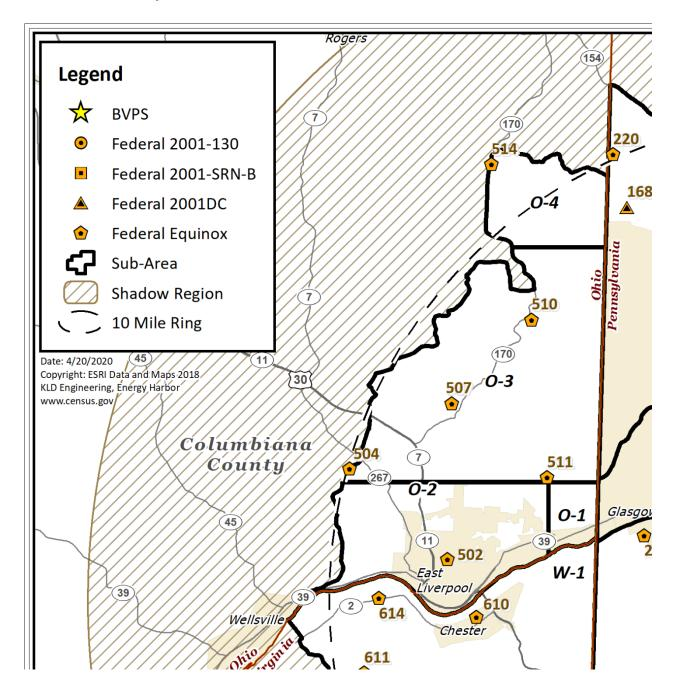
RULE 3301-83-16 NON-ROUTINE USE OF SCHOOL BUSES
Enclosure Not Necessary – Number reserved for future use

II-J-37 REV. 37

Enclosure 11

SIREN LOCATION MAP

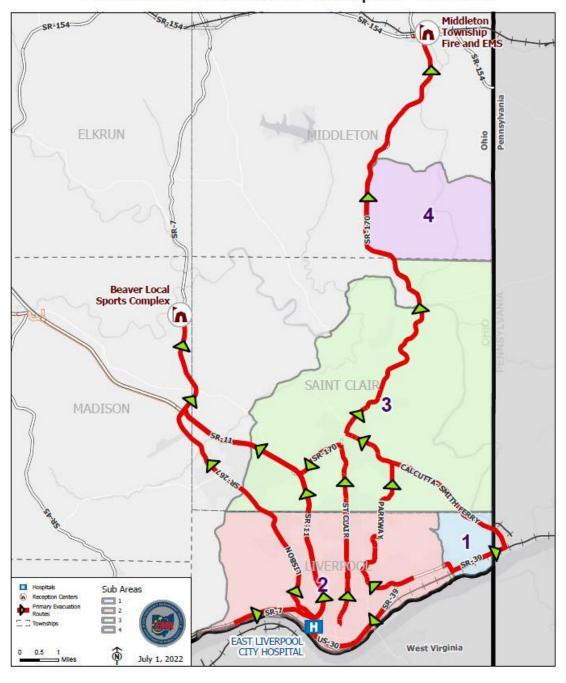
Columbiana County



Enclosure 12

TRAFFIC EVACUATION ROUTES

Beaver Valley Power Station Evacuation Routes and Reception Centers



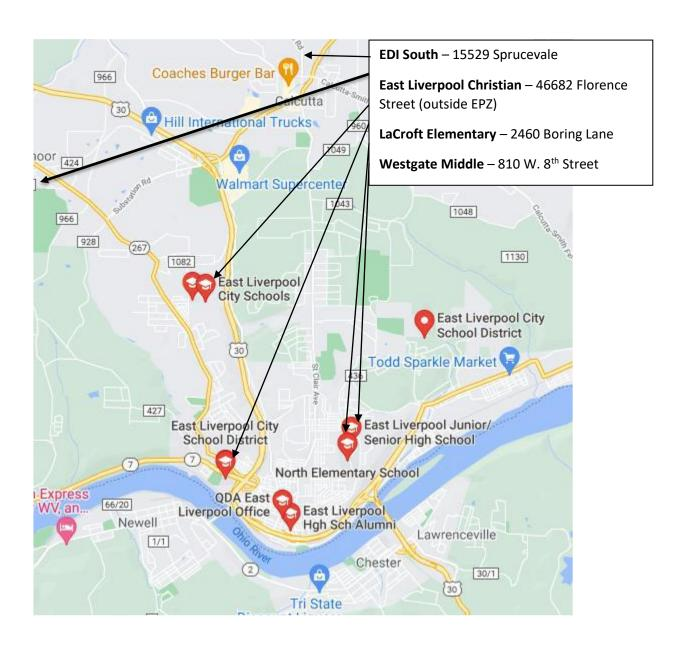
Enclosure 12 (Continued) TRAFFIC EVACUATION ROUTES

| | Location | Directions to Reception Centers |
|----------------|---|---|
| Sub- Area 1 | East Liverpool & Liverpool Township | East on State Route 39 to County Road 430 (Calcutta-Smith Ferry); West on County Road 430 (Calcutta-Smith Ferry); to State Route 170; North on State Route 170; to the Reception Center at Middleton Twp. FD/EMS. |
| Sub- Area 2 | East Liverpool & Liverpool Township | North on County Road 435 (Parkway Ave.) to County Road 430 (Calcutta-Smith Ferry Rd.); West on County Road 430 (Calcutta-Smith Ferry Rd.) to State Route 170; North on State Route 170; to Reception Center at Middleton Twp. FD/EMS. North on St. Clair Ave. to State Route 170; South on State Route 170 to State Route 11; North on State Route 11 to state Route 7; North on State Route 7; to the Reception Center at Beaver Local High School. North on State Route 11 to state Route 7; North on State Route 7; to the Reception Center at Beaver Local High School. North on State Route 267 (Lisbon Road); to State Route 7, North on State Route 7; to the Reception Center at Beaver Local High School. |
| Sub- Area 3 | St Clair Township | West on County Route 430 (Calcutta-Smith Ferry Road); to County Road 425 (Liverpool Road); West on County Route 425 (Liverpool Road); to State Route 7; North on State Route 7; to the Reception Center at Beaver Local High School. |
| Sub- Area 4 | Middleton Township | North on State Route 170; to the Reception Center at Middleton Twp. FD/EMS. |

II-J-40 REV. 37

Enclosure 13

SCHOOL LOCATIONS City of East Liverpool



II-J-41 REV. 37

Enclosure 13 (Continued)

E Liverpool Westgate Middle (PS, Grades 5 & 6)

West 8th St 330-386-8765

Population: 417 students, 50 staff, 14 home rooms

E Liverpool LaCroft Elementary (Grades K to 4)

2460 Boring Lane 330-386-8774

Population: <u>327 students</u>, 65 staff, 25 home rooms

E Liverpool Junior & Senior High (Grades 7 to 12)

100 Maine Boulevard 330-386-8750

Population: <u>821 students</u>, <u>116 staff</u>, 45 home rooms

E Liverpool North Elementary (Grades K to 4)

90 Maine Boulevard 330-386-8772

Population: 405 students, 45 staff, 21 home rooms

East Liverpool Christian (Grades Pre to 12)

46682 Florence 330-385-5588

Population: 147 students, 29 staff, 14 home rooms

Employment Development Inc. South (Adult Clients)

15529 Sprucevale Rd

330-385-2952

Population: 35 clients, 6 staff, 1 room

Totals Students and Staff – <u>2463</u>

II-J-42 REV. 37

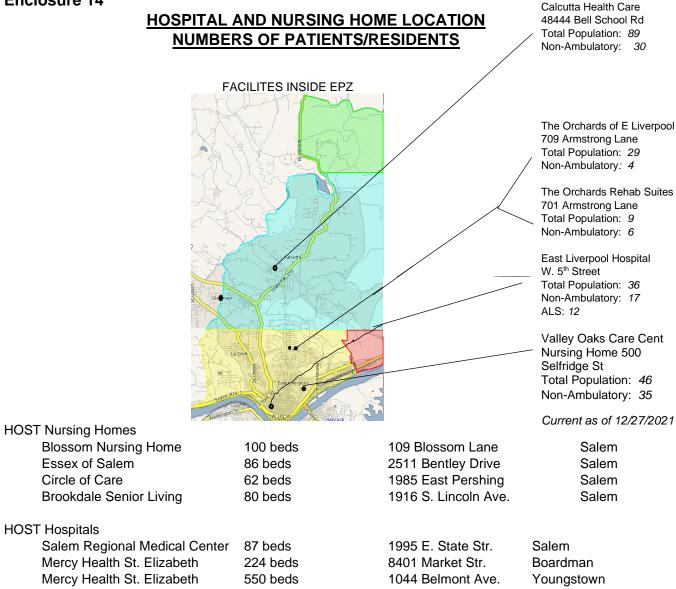
Enclosure 13 (Continued)

School Evacuation Time Estimate is based on ETE "2022"

| School | Driver Mobilizatio n Time | Loading Time | Distance to EPZ Boundary | Average Speed | Travel time to EPZ Boundary | ETE | EPZ to Host school | Time EPZ to Host school | Evac school to Host school |
|---------------------------------------|---------------------------------|-----------------|--------------------------------|------------------|-----------------------------------|------|--------------------------|-------------------------------|-------------------------------------|
| East Liverpool Christian School | 90 | 15 | 4.7 | 45.0 | 7 | 1:55 | 12.6 | 17 | 2:10 |
| East Liverpool High School | 90 | 15 | 5.8 | 43.2 | 9 | 1:55 | 12.6 | 17 | 2:15 |
| East Liverpool Jr. High School | 90 | 15 | 5.8 | 43.2 | 9 | 1:55 | 12.5 | 17 | 2:15 |
| LaCroft Elementary School | 90 | 15 | 4.7 | 11.1 | 26 | 2:15 | 12.4 | 17 | 2:30 |
| North Elementary School | 90 | 15 | 5.5 | 43.2 | 8 | 1:55 | 12.6 | 17 | 2:10 |
| Westgate Middle School | 90 | 15 | 4.6 | 45.0 | 7 | 1:55 | 12.6 | 17 | 2:10 |
| Employment Development Industry | 90 | 15 | 2.4 | 45.0 | 4 | 1:50 | 12.6 | 17 | 2:10 |

II-J-43 REV. 37

Enclosure 14



II-J-44 REV. 37

Enclosure 14 (Continued)

| Medical Facility | Patient | Mobilization | Loading Time (per person) | Number of People | Total Loading Time (min) | Travel Time to EPZ Boundary (minutes) | ETE |
|-----------------------------------|------------------|--------------|---------------------------------|------------------------|--------------------------------|--|------|
| | Ambulatory | 90 | 1 | 102 | 30 | 7 | 2:10 |
| Sub-Area-2 City of E Liverpool | Wheelchair bound | 90 | 5 | 56 | 75 | 7 | 2:55 |
| | Bedridden | 90 | 15 | 17 | 30 | 7 | 2:10 |
| | Ambulatory | 90 | 1 | 63 | 30 | 7 | 2:10 |
| Sub-Area -3 St Clair Township | Wheelchair bound | 90 | 5 | 30 | 75 | 7 | 2:55 |
| | Bedridden | 90 | 15 | 6 | 30 | 7 | 2:10 |

II-J-45 REV. 37

Enclosure 15

STUDENT RELOCATION RESOURCES

Transportation needs:

| Schools | Teachers & Students |
|------------------------------|---------------------|
| E. Liverpool School District | 2463 |
| EDI South | 41 |
| E. Liverpool Christian | 176 |
| TOTAL Teachers / Students | 2680 |

Transportation resources:

| | Full Bus | Small Bus | Lift Bus | Vans | Lift Van | | | | |
|------------------------------------|-----------------------------|---------------|-----------------------|------------|---------------|--|--|--|--|
| | 50 person | 11 person | 28 person 2 chairs | (capacity) | 7 person | | | | |
| E. Liverpool School Buses | 27 | - | 5 | 2 (8) | - | | | | |
| Community Action Agency | 17 (20 per) | 28 (w/ lifts) | 1 | 1 (7) | 8 | | | | |
| CCDD-EDI | 8 (w/ lifts) | - | 2 (21 per) | 2 (7) | 1 | | | | |
| Columbiana Cnty Ed Serv Cent | | - | 1-30 4-24 | 1 (5) | 5 w/ lifts | | | | |
| Beaver Local School Buses | 28 | - | 3 | 3 (10) | - | | | | |
| Lisbon Schools | 6 | | 1 (18) | 1 (9) | | | | | |
| TOTAL Vehicles | 86 | 28 | 17 | 10 | 14 | | | | |
| Number of Persons | 3740 | 308 | 410 | 81 | 98 | | | | |
| | TOTAL Number of Seats: 4637 | | | | | | | | |

Note:

- Bus required for evacuation are based on (50 persons / Bus)
- Number of buses required includes Home Room teachers and students.
- Driver's records are maintained by employer and training records by CCEMA.
- Each organization has enough drivers for each vehicle.

Host School:

Host schools are Columbiana County Career & Technical Center, David Anderson High School, all are located in Lisbon.

Total Number of Students and Teachers Relocated from EPZ -- 2680

Space available at designated Host Schools -- -- 4800

Enclosure 15 (Continued)

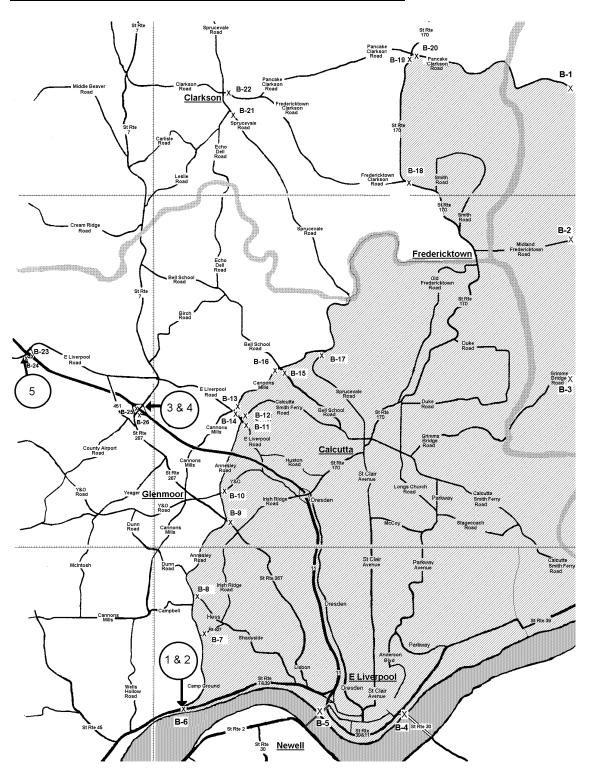
AMBULANCES SERVING COLUMBIANA COUNTY

| <u>Ambulances</u> | <u>Phone</u> | No. of <u>Ambulances</u> |
|--------------------------------------|--------------|-----------------------------|
| PRIMARY: | | |
| East Palestine EMS | 330-426-4341 | 3 |
| N. Waterford EMS | 330-457-2412 | 2 |
| Middleton Twp Fire/EMS | 330-426-3703 | 2 |
| SUPPORT: | | |
| East Liverpool FD/EMS | 330-385-1117 | <u>1</u> |
| Calcutta FD/EMS | 330-385-5311 | <u>1</u> |
| Columbiana EMS | 330-482-9292 | 3 |
| Hanoverton FD/EMS | 330-222-1012 | <u>1</u> |
| Leetonia EMS | 330-427-6745 | 2 |
| Lifeteam EMS, Inc. East Liverpool | 330-386-5505 | 2 |
| North Star East Liverpool | 330-386-9111 | 4 |
| West Point Fire | 330-424-7853 | 1 |
| Winona | 330-222-1524 | 1 |

II-J-47 REV. 37

Enclosure 16

ACCESS CONTROL POINTS FOR THE 10-MILE EPZ.



Enclosure 16 (Continued)

BARRICADE AND SIGN LIST

BARRICADES to stop traffic flow:

EAST SIDE

- B-1 On Pancake-Clarkson Road at the state line.

 To keep all traffic from crossing the state line.
- B-2 On Midland–Fredericktown Road at the state line.

 To keep all traffic from crossing the state line.
- B-3 On Grimms–Bridge Road at the state line.

 To keep all traffic from crossing the state line.

SOUTH SIDE

- B-4 On the Ohio side of the Jennings-Randolph Bridge.
 To keep all traffic from crossing the state line.
- B-5 On the Ohio side of the Newell Bridge.To keep all traffic from crossing the state line.
- B-6 On the north bound lane of SR 39/7 at the Campground Road exit, Stopping all traffic from entering the city of East Liverpool
- B-7 On the northbound lane of Shady Side Rd at Campground Rd intersection, Stopping traffic from going north on Shady Side Rd.

WEST SIDE

- B-8 On the south bound lane of Hess Rd at Campground Rd intersection, Stopping all traffic from going south on Hess Rd
- B-9 On the southbound lane of SR 267 at Annesley Rd intersection, Stopping traffic from going south on SR 267.
- B-10 On the eastbound lane of Y&O Rd at Annesley Rd intersection, Stopping traffic from going east on Y&O Rd.
- B-11 On the southbound lane of East Liverpool Rd at Annesley Rd intersection, Stopping traffic from going south on East Liverpool Rd.

II-J-49 REV. 37

Enclosure 16 (Continued)

- B-12 On the eastbound lane of Calcutta Smith Ferry Rd at East Liverpool Rd intersection, stopping traffic from going east on Calcutta Smith Ferry Rd.
- B-13 On the eastbound lane of Cannons Mill Rd at East Liverpool Rd intersection, stopping traffic from going east on Cannons Mill Rd.
- B-14 On the southbound lane of East Liverpool Rd at Cannons Mill Rd intersection, stopping traffic from going south on East Liverpool Rd.

NORTH SIDE

- B-15 On the southbound lane of Bell School Rd at Cannons Mill Rd intersection, stopping traffic from going south on Bell School Rd
- B-16 On the westbound lane of Cannons Mill Rd at Bell School Rd intersection, stopping traffic from going west on Cannons Mill Rd.
- B-17 On the southbound lane of Sprucevale Rd at Cannons Mill Rd intersection, stopping traffic from going south on Sprucevale Rd.
- B-18 On southbound lane of SR 170 at Fredericktown-Clarkson Rd intersection. Stopping traffic from going south on SR 170.
- B-19 On southbound lane of SR 170 at Pancake Clarkson Rd intersection. Stopping traffic from going south on SR 170.
- B-20 On eastbound lane of Pancake Clarkson Rd at SR 170 intersection. Stopping traffic from going east on Pancake Clarkson Rd.
- B-21 On the southbound lane of Sprucevale Rd at Echo Dell Rd intersection, stopping traffic from going south on Sprucevale Rd.
- B-22 On the eastbound lane of Pancake Clarkson Rd at Sprucevale Rd intersection, stopping traffic from going east on Pancake Clarkson Rd.

SR11 WEST POINT exit

B-23 On the southbound lane of SR 11 at the exit for SR 30/45.

To ensure all traffic south bound lanes exits SR 11 at the SR30/45 exit.

II-J-50 REV. 37

Enclosure 16 (Continued)

B-24 On the southbound entrance ramp of SR 11 at the intersection for SR 30/45. To ensure there is no southbound traffic on SR 11.

SR11 Rogers Exit

- B-25 On the southbound lane of SR 11 at the exit for SR 7.

 To ensure all southbound traffic lanes exit SR 11 at the SR 7 exit.
- B-26 On the southbound entrance ramps of SR 11 at the intersection of SR 7. To ensure there is no southbound traffic on SR 11.

SIGNS to Reception Centers:

Signs should be placed as needed to direct evacuees to Reception Centers at Beaver Local High School and Middleton Twp Fire/EMS.

- On SR 39 northbound before Calcutta Smith Ferry Rd. Detour north on Calcutta Smith Ferry.
- On SR 11 southbound before West Point Exit.

 Detour south on SR 45 south to Wellsville.
- On SR 11 northbound lane before the Rogers Exit.

 To Reception Center take Rogers Exit to Beaver Local High School.

II-J-51 REV. 37

Enclosure 16 (Continued)

Traffic & Access Control Points for the perimeter of the 10 mile EPZ

STATE ROUTE 39/7 AND CAMPGROUND

To ensure the northbound traffic on SR 39/7 at the Campground Rd exit is turned around and headed back south on SR 39/7

STATE ROUTE 39/7 AND CAMPGROUND

To ensure the southbound traffic on SR 39/7 at the Campground Rd merges with southbound traffic that has been redirected.

STATE ROUTE 11 AT STATE ROUTE 267

To ensure traffic from SR 11 north and SR 267 north merge and continue north on SR 7 to Beaver Local School.

STATE ROUTE 7 AT E LIVERPOOL RD

To ensure traffic from SR 7 and E Liverpool Rd merge and continue north on SR 7 to Beaver Local School.

STATE ROUTE 11 AT STATE ROUTE 30/45

To ensure traffic exiting SR 11 south is routed back onto the entrance of SR 11 north.

Note: Traffic and Access Control locations will be determined and implemented as needed.

TCP/ACP locations will be based on the following:

Sub Areas evacuated Road construction

Time of day

Weather conditions

II-J-52 REV. 37

Enclosure 17

EPZ PICKUP POINTS

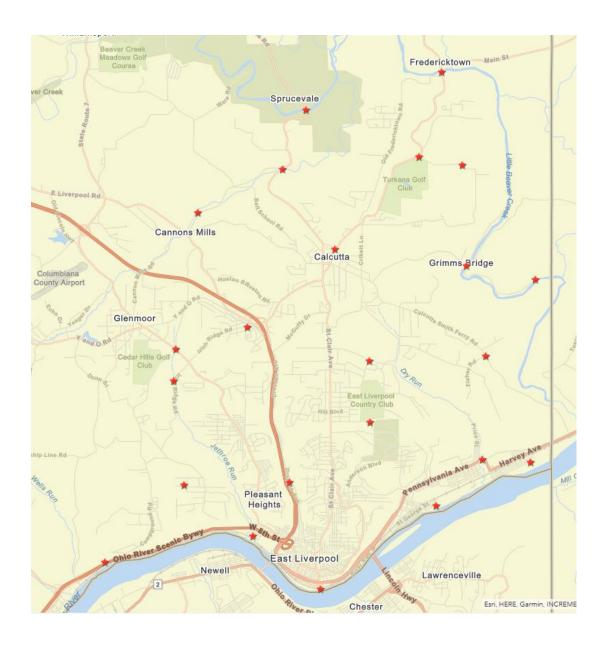
| Loca | ation | Pick-up Point Locations |
|------------|----------------------------|----------------------------|
| | East Liverpool | Former Hall China |
| Sub-Area 1 | & Liverpool | 1 Anna Street |
| | Township | East Liverpool |
| | | |
| | | Dixonville Fire Department |
| Sub-Area 2 | East Liverpool & Liverpool | LaCroft Elementary School |
| | Township | Westgate Elementary School |
| | | East Liverpool High School |
| | | |
| Sub-Area 3 | St Clair Township | Calcutta FD |
| | | |
| Sub-Area 4 | Middleton Township | None |

II-J-53 REV. 37

Enclosure 18

COLUMBIANA COUNTY 10-MILE EPZ REFERENCE POINTS

FOR STATE RADIOLOGICAL MONITORING TEAMS



II-J-54 REV. 37

Enclosure 18 (Continued)

BEAVER VALLEY NUCLEAR POWER STATION STATE MONITORING LOCATIONS

- N-1 Drive along Ohio Avenue as close to Ohio River as possible to east end of Babbs Island. Go to a large factory along the river to Puritan Avenue.
- N-2 East Liverpool, at 2nd Street and Broadway at large white storage tanks at river south of railroad tracks.
- N-3 The first street south of Orchard and Parkway on west side of road.
- N-4 Turn south off of State Route 7 by Vista Motel, Edwards Street. Follow road down into ravine, Leonard Street.
- N-5 Pond at Johnny's Landing S.O.I. at west end of Center Street off of Campground Road.
- N-6 At State Route 7 and Kountz Avenue, by the Ohio River.
- P-1 Water works on Ohio or Brink Avenue along Ohio River. Look for electrical substation.
- P-2 Pennsylvania Avenue, at State Route 39 and Bridge Street on the north side of road.
- P-3 On County Road 430, .25 miles north of Fisher Avenue.
- P-4 On Grimm's Bridge Road at Little Beaver Creek.
- P-5 On Parkway or Thompson Park Road just north of Armstrong Lane.
- P-6 On McCoy Avenue between County Road 428 and County Road 435.
- P-7 Farm Pond on State Route 170, .2 mile north of Calcutta.
- P-8 Off of State Route 11 at corner of County Road 424 and Substation R Ridge Road on south side of road.
- P-9 On Irish Ridge Road, .30 mile south of State Route 267 Lisbon Street.

II-J-55 REV. 37

Enclosure 18 (Continued)

BEAVER VALLEY NUCLEAR POWER STATION STATE MONITORING LOCATIONS

- P-10 Corner of State Route 267, Lisbon Street and Long's Run, .35 mile north of County Road 425.
- P-11 Cannons-Mills Road and Long's Run, .35 mile north of County Road 425.
- P-12 County Road 428, .75 miles north of Calcutta where Long's Run crosses, just south of Cannons-Mills Road.
- Q-1 .5 miles southeast of Grimm's Bridge at end of road and Little Beaver Creek.
- Q-2 On Duke Road .6 miles southeast of State Route 170 and Duke Road intersection.
- Q-3 At corner of State Route 170 and Duke Rd., two miles north of Calcutta.
- Q-4 On State Route 170 at Bridge over Little Beaver Creek before entering Fredericktown.
- Q-5 County Road 428 at bridge over Little Beaver Creek, at Gretchen Locks Park Area.
- Q-6 .4 miles off of State Route 170 on Smith Road which is .2 miles north of Fredericktown on right.

II-J-56 REV. 37

Enclosure 19

KI distribution for Columbiana County 2021-2022

| EMERGENCY WORK | | | | | | | |
|--|----------------------------------|------------|----------------|--|----------------------------|-------------|-----------------|
| Expiration: October 31 | | | | | | | |
| Two Pills per Adult Dos | | | | | | Total numbe | |
| | of p | | | | | | |
| Special Facility | Patients | Staff | To | tal | | | |
| Calcutta Health | 100 | 50 | 15 | | | | |
| Valley Oaks | 100 | 50 | 15 |) | | | |
| EL Hospital | 150 | 70 | 22 | | | | |
| Heritage Thermal | 00 | 20 | 20 | | | | |
| | | | | 540 ackets of Ten | | | |
| | | <u> </u> | Г | ackets of Tell | | | |
| Emergency Workers | | | | 420 | | | |
| Efficiency Workers | | | Pa | ckets of Ten | | | |
| Emergency Worker Extra | | | ı a | 380 | | | |
| Lineigency Worker Extra | | | Packets of Ten | | | | |
| | | | | onote of Ton | 1340 | 1340 | 10 |
| | | | | | | .0.0 | , , |
| | | | | | Packets of Ten | | |
| | <u> </u> | | | | Packets of Ten | | |
| Expiration: October 31, 202 Two Pills per Adult Dose "1 | .9 | . PUBLIC / | SCH | <u>OOLS</u> | Packets of Ten | | Total number |
| | .9 | . PUBLIC / | SCH | OOLS Number of pills | Packets of Ten Sub total | | |
| Two Pills per Adult Dose "1 | 9 30 MG" | . PUBLIC / | SCH | | | ls | number |
| Two Pills per Adult Dose "1 AGENCY | SCHOOL | PUBLIC / | SCH | | Sub total Number of pil | ls | number |
| Two Pills per Adult Dose "1 AGENCY East Liverpool Health Dep | SCHOOL | | SCH | Number of pills | Sub total Number of pil | ls | number |
| Two Pills per Adult Dose "1 AGENCY | SCHOOL | | SCH | Number of pills 47,640 on hand | Sub total Number of pil | ls | number |
| Two Pills per Adult Dose "1 AGENCY East Liverpool Health Dep | SCHOOL E Liverpool of | district | SCH | Number of pills 47,640 on hand 12,000 | Sub total Number of pil | ls | number |
| Two Pills per Adult Dose "1 AGENCY East Liverpool Health Dep | SCHOOL E Liverpool of EDI South | district | SCH | Number of pills 47,640 on hand 12,000 360 | Sub total Number of pil | ls | number |
| Two Pills per Adult Dose "1 AGENCY East Liverpool Health Dep | SCHOOL E Liverpool of EDI South | district | SCH | Number of pills 47,640 on hand 12,000 360 | Sub total Number of pil | ls | number |
| Two Pills per Adult Dose "1 AGENCY East Liverpool Health Dep Schools | SCHOOL E Liverpool of EDI South | district | SCH | Number of pills 47,640 on hand 12,000 360 800 | Sub total Number of pil | ls | number |
| Two Pills per Adult Dose "1 AGENCY East Liverpool Health Dep | SCHOOL E Liverpool of EDI South | district | SCH | Number of pills 47,640 on hand 12,000 360 | Sub total Number of pil | ls | number |

II-J-57 REV. 37

Enclosure 20

| RECEPTION CENTER MONITORING CALCULATION for 20% of POPULATION | | | | | | |
|--|---------------------------------------|--|--|--|--|--|
| | | | | | | |
| Total EPZ Population | 19,628 | | | | | |
| (2020 census) | 10,020 | | | | | |
| 20% of the EPZ population to be monitored within 12 hours | <u>19,628 x 20% = 3,926</u> | | | | | |
| | | | | | | |
| Minutes in 12Hr | 12 hr x 60 min = 720 min | | | | | |
| Persons per minute | 10 seconds per person = 6 persons/min | | | | | |
| Each Portal can monitor this many persons in a day | 720 min/day x 6 person/min = 4320 | | | | | |
| Number of persons that can be monitored in 12 hr at each Reception Center with one monitoring line | 4320 | | | | | |
| Number of Reception Centers | 2 | | | | | |
| | | | | | | |
| Total number of persons monitored in | 9640 | | | | | |
| 12 hrs at two Reception Centers | 8640 | | | | | |

II-J-58 REV. 37

SECTION II – PART K

RADIOLOGICAL EXPOSURE CONTROL

I. PURPOSE

This section describes the radiological monitoring and exposure control for emergency personnel, contamination and decontamination of personnel and equipment, radioactive material control, and radioactive waste disposal.

II. RESPONSIBILITIES

- A. Each emergency response agency that is provided radiological monitoring and dosimetry equipment will provide, maintain, and furnish the County RO exposure control records for each emergency worker and evacuee that is monitored. Equipment, Potassium Iodide (KI), and necessary record forms (See Enclosure 1 & 4) are provided through the Ohio EMA to the Columbiana County EMA for pre-distribution to designated agencies for their emergency use. KI is stored in an appropriate location at each agency.
- B. Each emergency worker will wear dosimetry at all times when performing the assigned task. Individuals will be instructed to read their direct-reading dosimetry devices every thirty minutes or as requested. Individuals will read and complete Dosimeter Report Form and read the KI information insert. These forms and dosimeters will be collected by the Supervisor/Exposure Coordinator when the event has ended.
- C. The County Radiological Officer and the State of Ohio will permanently maintain records for each emergency worker to include dosimetry, personnel contamination, and decontamination results. Assigned dose will, whenever possible, be determined from the Permanent Record Dosimeter (PRD). Columbiana County uses a Optically Stimulated Luminescence Dosimeters (OSLD) for PRDs.
 - Ohio Dept. of Health will set a dosimeter reduction factor if inhalation dose becomes a factor.
- D. Agencies designated to perform monitoring, and decontamination will be provided with survey instruments and necessary personal protective equipment, as well as decontamination supplies and necessary documentation forms. Kits will also contain specific instructions for the care and use of the equipment.
- E. Agencies performing monitoring and decontamination activities will segregate, contain, and identify contaminated items. The OEPA is responsible for ensuring waste material is disposed of properly.

II-K-1 REV. 37

III. DOSIMETRY EQUIPMENT

A. Dosimetry equipment for Emergency Workers will be pre-distributed to each response agency with emergency responsibilities inside the EPZ and at monitoring/decontamination stations. Agency Supervisor/Exposure Coordinators are responsible for distribution of dosimetry packets to their personnel at the time of an emergency. Each emergency worker will be issued a dosimetry packet which includes: one PRD, one 0-20 Roentgen Direct-Reading Dosimeter (DRD), one 0-200 Roentgen DRD, one Dosimetry Report Form, Potassium Iodide (KI) and a KI Information Sheet.

Hospital emergency workers may have a single 0-200 milliRoentgen DRD and may also have hospital issued dosimetry.

- B. For information on the use of dosimetry and Dosimetry Report Form, see Enclosure 1, Dosimetry Report Form. All emergency workers will:
 - 1. Read the KI package insert.
 - Place the Dosimetry Report Form, KI Package Insert, PRD, Direct-Reading Dosimeters, and Potassium Iodide (KI) in the Dosimetry Packet and carry it in an easily accessible location (outermost garment, upper trunk area of body) at all times.
- C. Area dosimetry packets are provided to risk nursing homes, hospitals, and Heritage Thermal Services inside the 10-mile EPZ. Each packet contains one PRD, one 0-200 DRD, and one 0-20 DRD. Procedures for zeroing the equipment, records, and attendant forms are similar to the procedures used by emergency workers.

IV. MONITORING EQUIPMENT

A. Radiation Detection

Radiation survey meters are instruments used to determine the intensity of a radiation field. The Ludlum 26-3 will be used to locate and quantify external radioactive contamination on personnel or equipment, and to measure dose rates in low intensity radiation fields. Portal monitors may be used to detect contamination on evacuees.

B. Special Emergency Exposures

Every effort will be expended to keep exposures as low as reasonably achievable. These efforts will include methods such as rotation of tasks to equalize worker

II-K-2 REV. 37

exposure by carefully monitoring individual exposure accumulations. Also, non-radiological related tasks (e.g., data recording, communications) will be performed outside of radiation areas whenever possible. However, there may be emergency situations causing a worker to exceed the recommended dose. (See Part J, Enc 7.G.)

C. Contamination Monitoring

- 1. Emergency workers will be monitored for contamination when they have been in potentially contaminated areas, when dosimeters indicate radiation exposure, or when such monitoring is requested by the individual. Monitoring of emergency workers will be performed by fire departments in which contamination monitoring stations are located. See Enclosure 2 for a listing of emergency worker decontamination centers and fire departments responsible for and trained in monitoring and decontamination operations.
- 2. Monitoring of potentially contaminated vehicles and other equipment leaving the EPZ will be initiated when a radioactive plume release has been confirmed. Emergency worker vehicles and equipment will be monitored at the emergency worker decontamination centers.
- Contamination monitoring is performed using calibrated survey meters / portal monitors included in facility monitoring and decontamination kits. Contamination monitoring results are documented using forms similar to those shown in Enclosure 4.
- 4. Guidelines for acceptable contamination levels and recommended action to be taken when excessive contamination is detected are described in Enclosure 6. Limiting levels and actions described in the figure will be adhered to when contamination monitoring is required.

D. <u>Decontamination</u>

- 1. All personnel and equipment monitoring facilities are also equipped to decontaminate individuals or equipment found to have contamination levels above the allowable levels. Personnel decontamination can be accomplished using a simple soap and tepid water washing or shower. Equipment decontamination is performed using a wipe down, or detergent and water wash. Individuals performing decontamination are required to wear appropriate protective clothing.
- Individuals who cannot be successfully decontaminated after two decontamination attempts will be transported to Salem Regional Medical Center Community Hospital, or if unavailable for use, Weirton (WV) City Hospital. Contaminated personal items are retained for decontamination or disposal.

II-K-3 REV. 37

- 3. Decontamination facilities are located in close proximity to the monitoring stations to minimize the spread of contamination.
- 4. The training course given to radiological monitors includes sections on personnel and equipment decontamination methods; thus, fire department personnel staffing emergency worker contamination monitoring stations are qualified to perform both radiological monitoring and decontamination activities.

E. Medical Support and Treatment Facility

The Salem Regional Medical Center is the primary treatment facility for contaminated-injured persons. If the primary facility is unavailable for use, Weirton Hospital will serve as backup.

F. Potassium Iodide (KI)

The use of KI to control internal exposure is discussed in Section II-J of this Plan.

G. <u>Guidelines for Contamination Screening Levels</u>

- Background levels must be checked and noted in the area used for contamination screening. Using the Ludlum 26-3 if the background is ≥ 300 counts per minute (cpm), attempts to decon the area or exchange of floor covering should be made. If this is unsuccessful at reducing the background, relocate the monitoring and decontamination area and cordon off the old area and post.
- 2. Persons/Belongings/Vehicles/Equipment Less than 300 cpm above background are considered NOT contaminated. If readings of 300 cpm above background or greater are found, contamination is indicated and should be documented. Persons/Belongings/Vehicles/Equipment should be decontaminated at a designated station. Contaminated clothing should be placed in a radiation disposal bag and marked (See Enclosure 6)
- 3. If a reading of 3000 cpm or greater in the Breathing Zone (i.e. mouth / nose) a hospital visit is required after decontamination.

V. METHODS OF ACCOMPLISHMENT

A. Records of radiation exposure measured by direct-reading dosimeters and by PRDs will be maintained by the individual, the issuing agency, the County Radiological Officer, and the Ohio Department of Health (ODH). The issuing

II-K-4 REV. 37

agency will maintain an "Emergency Worker Dosimetry Packet Issue and Exposure Log" which will record names of emergency workers, mission, location, time, initial readings, additional readings, and mission total. The individual, upon receipt of dosimetry from the issuing agency, will complete and maintain a "Dosimetry Report Form" which will record name, address, Social Security Number, mission, direct-reading dosimeters and PRD serial numbers, initial reading, ending reading, and mission total reading. The Dosimetry Report Form will be carried by the individual while in possession of dosimetry equipment and completed as necessary (See Enclosure 1). The PRDs will be shipped to the contracted manufacturer/supplier for dose and results sent to the County EMA.

- B. The Chief/Head of a locally committed agency, or their designated alternate, will assure that personnel will not exceed exposure levels developed by the US EPA or the Ohio Department of Health (See Part J, Enclosure 7).
- C. Emergency Workers will read their dosimeters every HALF HOUR and report readings to their Supervisor or Exposure Coordinator. SUPERVISOR or EXPOSURE COORDINATOR is to record the HALF HOUR reports from the Emergency Workers on the Dosimetry Exposure Log and report any readings above zero to the County Radiological Officer. (Back-up communication may be provided by amateur radio.) Emergency worker decontamination procedures will consist of personnel and monitoring equipment. Radiological monitoring will be performed by designated fire departments at designated facilities located outside the plume exposure pathway EPZ. All contaminations and exposures will be reported to the County and State EOC.
- D. If needed, Emergency crews and equipment leaving the area will be monitored and decontaminated. This will be conducted at local Emergency Worker Decontamination Centers. (See Enclosure 2.)
- E. Maximum readings (Ludlum 26-3) for contamination should not exceed:
 - 1. Personnel 300cpm above background
 - 2. Equipment 300cpm above background

F. Public Exposure Control

Relocated citizens of Columbiana County will be directed to designated Reception Centers. Upon arrival at a Reception Center, evacuees will be monitored within 12 hours of their arrival. Persons monitored with over 300cpm above background with skin contamination will be decontaminated. If decontamination cannot be accomplished, the evacuees will be sent to the Salem Regional Medical Center. People who have wounds with contamination levels over 300cpm above background will be sent to the hospital for decontamination.

II-K-5 REV. 37

SECTION II – PART K

No one, including emergency workers, shall incur exposures in excess of EPA-PAGs (See Part J, Enclosure 7). Evacuees entering the Reception Center will undergo monitoring and decontamination, if necessary, the results of which will be kept on a radiological record, (Enclosure 4). If the Ohio Department of Health recommended the taking of KI and the evacuees did not have or take KI, the dosage will be provided at the Reception Center by the County Health District. Each decontamination facility will have ample volunteers, radiological trained and capable of performing necessary decontamination procedures.

G. Housing of Evacuees

Upon evaluation, evacuees requiring temporary housing will be sent to appropriate Care Centers. Care Centers consist primarily of schools. The Red Cross will be responsible for the registration (See Section II Part A. M) of all evacuees staying at these Care Centers. Routine first aid medical treatment will also be available and will be administered by ARC staff nurses and members of local EMS services. Limited supplies of clean clothing will be available.

H. <u>Decontamination Supplies</u>

Decontamination supplies are provided to Reception Centers and Emergency Worker Decontamination Stations. (See Section II-H-enclosure-7)

II-K-6 REV. 37

VI. GUIDELINES FOR CONTAMINATION SCREENING

| Contamination Limits | | | | | | | | |
|---|-------------------------|------------|---|--|--|--|--|--|
| SUBJECT | INSTRUMENT | LIMIT | CONDITION / ACTION | | | | | |
| Maximum background in monitoring areas | Portal Monitor per mfg. | | as long as no high background alarm active | | | | | |
| | Ludlum 26-3 | 300 cpm. | 1 meter above ground | | | | | |
| Personnel initial monitoring | Portal Monitor | 1 μCi | summed detectors | | | | | |
| | Ludlum 26-3 | 300 cpm | above background, 1-3 inches above subject, less than 6 inches per second | | | | | |
| Hospital referral (b) | Ludlum 26-3 | 3000 cpm | Initial reading in designated areas (a) above this threshold, decontaminate and refer for uptake analysis | | | | | |
| | Ludlum 26-3 | 300 cpm | If reading above this threshold following two decontamination attempts, refer to medical facility | | | | | |
| Vehicle/equipment/possession monitoring | Portal Monitor | 1 μCi | summed detectors | | | | | |
| | Ludlum 26-3 | 300 cpm | above background, 1 inch above surface, less than 12 inches per second | | | | | |
| Public vehicle/equipment/possession post- decontamination monitoring | Ludlum 26-3 | 300 cpm | impound | | | | | |
| Emergency vehicle/equipment/possession post-decontamination monitoring | Ludlum 26-3 | 300 cpm | cover with plastic, mark, release for service | | | | | |
| | Ludlum 26-3 | 30,000 cpm | impound if contaminated surface in contact with personnel | | | | | |
| Decontamination areas | Ludlum 26-3 | 30,000 cpm | Decontaminate to reduce count rate, otherwise secure area, post warning, and relocate to another area | | | | | |

- a. Designated areas are the head, face, chest, and neck due to the likelihood of ingestion if contamination is found in those areas.
- b. Thyroid monitoring for emergency workers, per FEMA REP-22, is addressed by the requirement that all emergency workers exposed to the plume are required to undergo bioassay following their final mission and all emergency workers are provided with KI prior to their first mission. Thyroid monitoring for the public is addressed by the requirement that if their initial survey in the head, face, neck, and chest area are greater than 3000 cpm above background, they are decontaminated and sent to a medical facility for bioassay.

Note: For detailed surveys and decontamination and making a determination between loose surface and fixed contamination, see FEMA REP-22 / October 2002 for further guidance. The counts per minute equivalents were determined using FEMA REP-22 guidance, and calibration data for specific radiation detection instruments, where measuring beta-gamma contamination gives an equivalent 0.1 mR/hr. = 300 cpm. Where qualitative measurements are needed, such as measuring maximum background levels, or determining internal contamination, such as Thyroid measurements, the more restrictive calibration data for the specific instruments are used for equivalents.

II-K-7 REV. 37

VII. Threshold doses for health effects

Federal Register/Vol. 71, No. 1/Tuesday, January 3, 2006/Notices

187

Table 1C. Acute Radiation Syndrome*

| Feature or Illness | Effects of Whole-Body Absorbed Dose, from external radiation or internal absorption, by dose range in rad | | | | | | | |
|--|---|---------------------|-----------------------------------|--------------------------------------|---|--|--|--|
| | 0-100 | 100-200 | 200-600 | 600-800 | >800 | | | |
| Nausea, vomiting | None | 5-50% | 50-100% | 75-100% | 90-100% | | | |
| Time of onset | | 3-6 h | 2-4 h | 1-2 h | <1 h to minutes | | | |
| Duration | | <24 h | <24 h | <48 h | <48 h | | | |
| Lymphocyte count | Unaffected | Minimally decreased | <1000 at 24 h | <500 at 24 h | Decreases within hours | | | |
| Central Nervous System function | No Impairment | No Impairment | Cognitive impairment for 6-20 h | Cognitive impairment for >20 h | Rapid incapacitation | | | |
| Mortality | None | Minimal | Low with aggressive therapy | High | Very High; Significant neurological symptoms indicate lethal dose | | | |

II-K-8 **REV. 37**

^{*}Prompt health effects with whole-body absorbed doses received within a few hours.

Source: Medical Management of Radiological Casualties, Second Edition, Armed Forces Radiobiology Research

Bethesda, MD, April 2003.

Enclosure 1 SAMPLE

DOSIMETER REPORT FORM

(Must be completed by anyone receiving dosimetry)

| | | PER | | IDENTIFI | | | nt) | | |
|-------------------------------------|---------------------------------|-------------|----------|---------------|--------------|-----------------|---------------|---------------|------------------------------------|
| Name (Last, | First, MI) | | | | | esponse Organiz | | | |
| | | • | | | | | | | |
| Employee ID or SSN DOB (mm/dd/yyyy) | | | уууу) | Sex | Job Title | | | | |
| Home Mailing Address | | | | Work Mailin | g Address | | | | |
| | | | | | | | | | |
| Home City/S | State/Zip | | | | Work City/St | ate/Zip | | | |
| Home/Cell I | Phone Number | Home E-Mail | Address | | Work Phone | Number | | Work E-Ma | nil Address |
| | | | | | | \wedge | | | |
| | | | MI | SSION AS | | | | | |
| | DATE | TIME | | ACTIVI | TY / LOCA | ATION | | TEDE \Dose | Initial/revised Dosimeter Limit |
| | | | | | | ^ | | Dose | (R) |
| | | | | | | | | (rem) | |
| | | | | | | | | | |
| | | | | | | <u> </u> | /_ | | |
| | | | Do | OSIMETE | RIGICARI | D | $\overline{}$ | | |
| | Record Dosimeter | Date | Time | | Pate | Time | | te of | Final Reading |
| Serial | LD/PRD) | Issued | Issued | | Ref rned | Returned | Rea | ding | |
| Direct R | eading | Date | Time | Initia | Date | Time | | turn | Mission Total |
| Dosimet | | Issued | Issued | Reading | Returned | Returned | Rea | ding | |
| Range | 0-200 R | | | | | | | | |
| Serial | | | | | | | | | |
| Range | 0-20 R | | | | | | | | |
| Serial | 0-200 mR* | | | | | | | | |
| Range Serial | 0-200 IIIK | | | | | | | | |
| Range | Electronic | | | | | | | | |
| | Dosimeter | | | | | | | | |
| Serial | | | | | | | | | |
| *Few indiv | iduals will be iss | | | | DE C | . 1: 1 | . 1. | • 1 . | |
| Previous | Running Total of | NNING TO | TAL OF | Current Mis | | ent radiolog | | | Total of Exposure |
| | Exposure | ' | | Current iviis | sion rotai | | | Rummig | Total of Exposure |
| | | + | | | | = | = | | |
| | | RECORD | OF POT | ASSITIM I | ODIDE AT | MINISTR | RATIO | V | |
| DC | OSE | 1 | | 2 | 3 | | 4 | . 1 | 5 |
| Date: | | | | | | | | | |
| Time: | | | <u> </u> | | | | | | |
| | have read the vell as the poter | | | | | | derstand | the ratio | nale for its use as |
| This recor | d is correct and | | | , | | | | | |
| - | to the best of m | y | | | | | | | |
| knowledge. Signature Date | | | | | | te | | | |

NOTE: WHEN COMPLETED THIS FORM CONTAINS PRIVACY ACT INFOMRATION.

Enclosure 1 (Continued)

DOSIMETRY REPORT FORM INSTRUCTIONS

CAUTION: Emergency workers shall be volunteers that have received information concerning the risks of radiation exposure, be at least 18 years of age, healthy and not allergic to iodine.

PRE-WORK INSTRUCTION:

- 1. Enter all your information in the <u>Personal Identification</u> section.
- 2. Enter the following information in the <u>Dosimeter Record</u> section: serial number, date issued for all dosimeters.
- 3. Record the applicable information in the Mission Assignment section.

| Administrative Early-Phase Emergency Worker Dose and Dosimeter Limits | | | | | | | |
|---|--------------------|---|--|--|--|--|--|
| Inside Emergency Planning Zone *County Response-Verify your Limits per your SOG | TEDE Dose Limit | Initial / Default Dosimeter Limit | | | | | |
| Standard response functions | 5 rem | 1 R* | | | | | |
| Protecting valuable property | 10 rem | 2 R* | | | | | |
| Lifesaving or protection of large populations | 25 rem | 5 R* | | | | | |
| Outside Emergency Planning Zone | | | | | | | |
| All activities | 5 rem | 5 R | | | | | |
| Intermediate-Phase Occupational Dose and Dosimeter Limits (per year) | | | | | | | |
| Inside & Outside of the Restricted Zone | | | | | | | |
| All activities | 5 rem | 5 R | | | | | |

- 4. Read the Potassium lodide (KI) in on stion sheet accompanying the tablets and check the box indicating this has been completed.
- 5. Ensure your dosimeters have been zeroed.
- 6. Record any exposures from previous pages, if applicable, in the Running Total of Exposure section.
- 7. Place dosimeters and TLD/OSLD in your chest area outside of clothing. Place KI and Dosimetry Report Form inside the packet and carry it with you.

DURING MISSION OR SHIFT INSTRUCTION:

- 1. Listen for instructions concerning the following: dosimeter reading time intervals, changes to the dosimeter limit value and directions to take KI.
- 2. Read your dosimeters at the time interval directed or at least every 30 minutes.
- 3. Record any revisions to your Dosimeter Limit Value in the appropriate block of the Mission Assignment section.
- 4. If applicable, record the date and time directed to take KI on your <u>Record of Potassium Iodide</u> Administration.
- 5. Report readings or discrepancies between dosimeters to your organization's dosimetry coordinator.
- 6. Do not exceed your Dosimeter Limit Value unless authorized by your organization's dosimetry coordinator.

COMPLETION OF MISSION, SHIFT, or TERMINATION OF INCIDENT INSTRUCTION:

- 1. Report to an Emergency Worker Monitoring and Decontamination Station.
- 2. Read your dosimeters and record information in the Dosimeter Record section:
 - a. Date and time returned and ending reading.

II-K-10 REV. 37

SECTION II – PART K

- b. Calculate mission total (ending reading minus initial reading).
- 3. Record information in the <u>Running Total of Exposure</u> (previous running total of exposure plus this mission total).
- 4. Sign and date bottom of form and return all contents to your dosimetry coordinator.
- 5. Obtain the same packet for your next shift/mission & start a new Dosimetry Report Form.
- 6. If assigned a different coordinator, you are to take your running total dose with you.

II-K-11 REV. 37

Enclosure 1 (Continued)

Dose Record Form

EMERGENCY WORKER EXPOSURE DOSIMETRY LOG

| Organizat | | e | | | _ | | Y | our I | Locat | tion | | |
|---------------------|----------|--------------------|---------------|------------|-------------------|---|-------------------------|-------|-------|------|---|---|
| | | | | Dat | e | | | | | | | |
| Dosimetry recommend | | | ur nam | | | | | | | | | KI |
| | | | | | INTIAL READING | K | se Re I was throu | take | n rec | orde | Mission Total (final minus initial reading) | Exposure to date = Mission Total + Previous |
| Name Packet # | | Previous E | Exposure | TIME | | | | | | | | |
| | | | | 0-20 R | | | | | | | | |
| Activity/Loca | ntion | Dosimeter Limit | TEDE Limit | 0-200 R | | | | | | | | |
| | | | | KI | | | | | | | | |
| Name | Packet # | Previous E | Exposure | TIME | | | / | | | | | |
| | | | | 0-20 R | | | | | | | | |
| Activity/Loca | ntion | Dosimeter Limit | TEDE Limit | 0-200 R | , | | 1. | | | | | |
| | | | | KI | | | X | / | | | | |
| Name | Packet # | Previous E | Exposure | TIME | | | V | | | | | |
| | | | | 0-20 R | | X | | | | | | |
| Activity/Loca | ntion | Dosimeter Limit | TEDE Limit | 0-200 R | 7 | | | | | | | |
| | | | | KI | Y | | | | | | | |
| Name | Packet # | Previous F | Exposure | TIM |) , | | | | | | | |
| | | | | 0-20 R | | | | | | | | |
| Activity/Loca | ntion | Dosimeter Limit | TEDE Limit | 0-200 R | | | | | | | | |
| | | | | KI | | | | | | | | |
| Name Packet # | | Previous Exposure | | TIME | | | | | | | | |
| | | | | 0-20 R | | | | | | | | |
| Activity/Loca | ntion | Dosimeter Limit | TEDE Limit | 0-200 R | | | | | | | | |
| | | | | KI | | | | | | | | |

II-K-12 REV. 37

Enclosure 1 (Continued)

KI PACKAGE INSERT

(Potassium Iodide Tablets USP, 65 mg) (Abbreviated KI) ThyroSafe®

Take potassium fodide (KI) only when public officials tell you. In a nuclear radiation emergency, radioactive fording the could be caused be caused in the fact. KI protects only the thyroid agand from uptake of radioactive lodine. Therefore, KI should be used along with other emergency measures that will be recommended to you by public officials. If you are told to take this medicine, take it I time every 24 hours. Do not take it more often. More KI will not thely out. Too much KI may increase the chances of side effects. Do not take this medicine if you know you are allerge to oldure (see SIDE EFRECTS below).

DESCRIPTION Each white, round, cross-scored ThyroSafe® tablet contains 65 mg of potassium iodide.

INDICATIONS

Safe® (Potassium lodide Tablets, USP) is a thyroid blocking medicine that is used in a nuclear radiation

DIRECTIONS FOR USE emergency only.

Use only as directed by public officials if a nuclear radiation emergency happens.

| Adults over 18 years | 2 tablets (whole or crushed) every day (130 mg) |
|--|--|
| Children over 12 years to 18 years who weigh at least 150 pounds | 2 tablets (whole or crushed) every day (130 mg) |
| Children over 12 years to 18 years who weigh less than 150 pounds | I tablet (whole or crushed) or 8 teaspoons every day (65 mg) |
| Children over 3 years to 12 years | 1 tablet (whole or crushed) or 8 teaspoons every day (65 mg) |
| Children over 1 month to 3 years | 4 teaspoons every day (32.5 mg) |
| Babies at birth to 1 month | 2 teaspoons every day (16.25 mg) |
| Tablets can be crushed and mixed in many liquids. To take the tablet in liquid solution, use dosing directions under | et in liquid solution, use dosing directions under |

Take KI every day (every 24 hours) as directed by public officials. Do not take more than 1 dose in 24 hours. More will not help you. Too much medicine may increase the chances of side effects.

Making a Potastium Iodide Liquid Mixture:

The two nos Grif Rubbet into a small lowel and grind it into a fine powder using the back of a meni teaspoon against the inside of the borng KI tabbet into a small lowel and grind it into a fine powder using the borng KI tabbet into the water. And teaspoons of water to the crubbet KI powder in the bowl and mix until the KI powder is dissolved in the water.

3. Take the KI water mixture solution made in step 2 and mix it with 4 teaspoons of low fit white or chocolate milk, and the KI belded mixture will keep for up to 7 days in the refrigerator. It is recommended that the KI liquid mixtures be prepared weekly. Throw away unuscal portions.

The amount of KI (65 mg table) in the drink when mixed as described above is 8.125 mg per teaspoon. The number of teaspoons of the drink to give your child depends on your child's tags as described in the following table:

| Give your child disk amount in teaspoons | Give your child a manual in teaspoons Note: This is the amount to give your child for one single dose in teaspoons (not tablespoons). You should give your child one dose each day as recommended by the public officials. 2 teaspoons will give you a 16.25 mg dose 4 teaspoons will give you a 32.5 mg dose 8 teaspoons will give you a 65 mg dose 8 teaspoons will give you a 65 mg dose Over 12 to 18 years old who weigh less than 150 pounds Over 1 month to 3 years old Over 3 to 12 years old Birth to 1 month

Pregnant or breastfeeding women or bables under I month of age: Take as directed above and call a doctor as soon as possible. Repeat doxing should be avoided. It is recommended that thyroid function be checked in bubies less than I month of age that take KL. Women who are pregnant or breastfeeding should also be checked by a doctor if repeat doxing is necessary. Although these precautions should be taken, the benefits of short-term use of KI to block uptake of radioactive bodine by the thyroid gland far exceed its chances of side effects.

Patients with thyroid disease: If you have both a nodular thyroid condition such as multinodular gotter with heart disease, you should not take KI. Patients with other thyroid conditions may take KI as directed above, but call a doctor if you need to take KI for more than a few days.

People who are allergic to iodine, have dermatitis herpetiformis or hypocomplementemic vascuitiss, or have nodular hybroid desses with heart disease should not take KI. Keep out of the reach of children. In case of an allergic reaction (difficulty breathing, speaking or swallowing, wherezing; shortness of breath or swelling of the mouth or throat, call 1910 or get medical care right away, in case of overdose, get medical help or call a Poisso Control Center right away.

HOW POTASSIUM IODIDE WORKS
stern from 5 of the property of glad work right. Most people get the iodine they need from foods like iodized
sclerain forms of foodine they your drysold glad work right. Most people get the in a nuclear radiation emergency, radiacative
and fooding may be released in the air. This material may be related or swallowed. It may enter the thyroid gland and damage
it. The damage would probably to stown itself for years. Children are most likely to have thyroid damage. If you take Kt,
it will block or reduce the chances that radioactive iodine will enter your thyroid gland.

WHO SHOULD NOT TAKE POTASSIUM IODIDE

People should avoid KI if they are allergic to iodine, have dermatitis herpetiformis or hypocomplementemic vasculitis, or have abould avoid KI if they are allergic to iodine, have dermatitis herpetiformis or hypocomplementemic vasculitis, or law nondate thyroid disease with heart disease, because these conditions may increase the chances of side effects to iodine.

HOW AND WHEN TO TAKE POTASSIUM IODIDE
Klishold be taken as soon as possible hafter public official tell you. If you are loid to repeat the dose, you should take the skilodud be taken as soon as possible hafter public official tell you. More Kl. will not help you because the thyroxid cam "hold" only overtain amounts of indine. Taking more than I dose per day will increase the chances of side effects. The public officials will tell you how many days to take Kl. You should take Kl until the chances of major exposure to radioactive iodine by breathing or swallowing stops.

EFFECTS
-term use of KI at the recommended dose is safe. You should not take this drug for longer than you are told
lot side effects include: swelling of the salivany glands, nausea, vomiting, diarrhea, stornach ache, fever, headache,
lic laste, and allergic reactions. Allergic reactions can include

swelling of various parts of the body such as the face, lips, tongue, throat, hands or feet

· fever with joint pain

· trouble breathing, speaking or swallowing wheezing or shortness of breath Get medical attention right away if you have trouble breathing, speaking or swallowing, wheezing; shortness of breath; or swelling of the mouth, tongue or throat.

Taking todide, in rare cases, may cause over activity of the thyroid gland, underactivity of the thyroid gland, or enlargement of the thyroid gland (glorier). Symptome of an overactive thyroid gland may include an irregular heart best and chest pain. Patients with thyroid disease are more likely to get these side effects. Babies under I month of age are more likely to get these side effects. Babies under I month of age are more likely to get an underactive thyroid gland (hypothyroidsim).

WHAT TO DO IF SIDE EFFECTS OCCUR

Stop taking KI and call a doctor if you have one or more of the following symptoms: · swelling of the face, hands or feet

· fever and joint pain

· skin rash

Stop taking KI and get medical help right away if you have one or more of the following symptoms: trouble breathing, speaking or swallowing

· shortness of breath or wheezing

· swelling of the lips, tongue or throat

· irregular heart beat or chest pain

ThyroSafed (potassium) iedide, USP) tablete. Packages of 10 and 20 tablets. Each white, round, cross-scored tablet contains 65 mg potassium iedide. Sove at 20-250. (68-770 p), free pby and foll intext Manufactured by Recipharm Stockbolm Ms. Sweden, for Recipharm Inc. USA, 1866-889-7672, www.Mirorsak.com.

Revised 2008-10-07

Enclosure 2

EMERGENCY WORKER DECONTAMINATION STATIONS

The following facilities are to be utilized as decontamination sites in the event of an offsite release at the BVPS.

| | <u>Facilities</u> | Affected Areas | | |
|----|--|--|--|--|
| 1. | Middleton Township Fire/EMS Station 50683 Richardson Avenue Negley, OH | Middleton Township St. Clair Township Liverpool Township City of East Liverpool | | |
| 2. | Beaver Local High School Complex 13187 State Route 7 Lisbon, OH 44432 | Liverpool Township St. Clair Township City of East Liverpool | | |

All personnel and equipment utilized in each Township/City should report to that area assigned decontamination facility for monitoring/decontamination should the need arise for such action.

Minimum staffing to operate these monitoring and decontamination stations for emergency workers is seven personnel.

II-K-14 REV. 37

Enclosure 3

EVACUEE REGISTRATION FORM SAMPLE

| AMERICAN RED CROSS | Inc | cident/DR r | number & Na | me: | | | |
|---|----------|---|------------------------|-------------------|------------------|--------------------------|--|
| SHELTER REGISTRATION FORM | 1 | | Shelter Na | me: | | | |
| Please print all sections | | Shelter City | y, County , St | ate: | | | |
| Family Name: (Last Name) | | \$100,000 (100,000,000) And 100 (100,000) | • | No. of the second | | Total family registered: | members sheltered: |
| Pre-Disaster Address: | Ро | st-Disaster A | Address <i>(if dij</i> | ferent): | | | n verified by: cument I.D. number and type) |
| City/State/Zip: | Cit | ty/State/Zip: | | | | | |
| Home phone: | Се | ty/State/Zip: ll phone/Oth | ner:: | | | Primary lan | guage: |
| Method of Transportation: If personal vehicle-plate #/State: (for security purposes only) | | | | | | | anguage is not English, does k English? (Who?) |
| Information about Indivi | | | | | 9: | | |
| Name: Last , First | Age | Gender (M/F) | Rm./Cot # | Arrival Date | Departur Date | | Departing? clocation address and phone |
| | | | | | | | |
| | | | | | | > | |
| | | | | | | | |
| | | 1 | | | | | |
| | | 0 | <u> </u> | / | | | |
| | | | | | | | |
| Are there members of your family who medical attention or are taking medical Are there other evacuated members of | tion? | y need No Ye | es – who? | ewhere? | | | Referral to DHS: \Box $Y \Box$ N Referral to DMH: \Box $Y \Box$ N |
| Please list contact information if know | | willo are | c staying cis | ewnere: | | | |
| Special dietary needs: | | | | | | | |
| Special accommodations required: Housing needs are: Permanent | Tempor | arv 🗆 Un | iknown at th | is time | | | Is Home insured? □Y □N |
| How is family affected? ☐ Home I | | | e Destroyed | | ne Inacces | sible | ☐ Evacuated from area |
| | | | | | | | |
| Notes: | | | | | | | |
| | | | | | | | |
| I have read / been | read and | d understa | nd the Red | Cross shel | lter rules a | and agree to | abide by them. |
| Family Member Signature (print and s | ign) | | | | | | Date |
| ARC Worker Name (print and sign) | | | | | | | Date |
| For ARC purposes only: Release of confidential information for | orm : | ☐ Signed | l & attached | l □ Rei | fused | Date: | |
| Copies Separated and distributed by: | | | | | | Date: | |
| Data entry completed by: | | | | | | Date | |
| | | | | | | | Form 5972 Rev 5/03 |
| Copy Distribution 1. Shelter registration on-site file - Mass Ca | ire | 2. Informatio | n Management | : (Data Entry) | | 3. DWI | 4. Client (If requested) |

II-K-15 **REV. 37**

Enclosure 4

PERSONNEL MONITORING RECORD

| MONITORING STATION | | | | |
|---|--|--|--|--|
| | | | | |
| | PERSONAL INFORMATION | Figure 2. September 2. Septembe | | |
| NAME | | DATE OF BIRTH | | |
| ADDRESS | | SEX (M/F) | | |
| CITY, STATE, ZIP | | TELEPHONE NUMBER | | |
| CITT, STATE, 21P | | () | | |
| INJU | RIES/EXTERNAL CONTAMINATION | The second secon | | |
| 1 st MONITORING | 2 nd MONITORING | 3 rd MONITORING | | |
| DATE | DATE | DATE TIME | | |
| PORTAL MODEL PORTAL SERIAL # | REMOVE CLOTHING | REMOVE CLOTHING | | |
| PORTAL READING | WASH AT SINK | WASH AT SINK | | |
| MONITOR'S NAME | SHOWER | SHOWER | | |
| | | ↓ ∐ | | |
| METER MODEL METER SERIAL | METER MODEL METER SERIAL | METER MODEL METER SERIAL | | |
| BACKGROUND READING | BACKGROUND READING | BACKGROUND READING | | |
| MONITOR'S NAME | MONITOR'S NAME | MONITOR'S NAME | | |
| | | | | |
| | | | | |
| Tim Tun | | | | |
| UNCONTAMINATED SENT TO 2 ND MONITOR | DECONTAMINATED SENT TO 3 RD MONITOR | DECONTAMINATED REFERRED TO: | | |
| | | (MEDICAL FACILITY) | | |
| | THYROID MONITORING | | | |
| Thyroid monitoring: If the Initial Surthan 3,000 cpm above background, the follow-up. | vey (1 st Monitoring) of the head, fac he individual is decontaminated and | e, neck, or chest area is greater referred to a medical facility for | | |
| | DISTRIBUTION | | | |
| Copy 1 - Individual | Copy 2 - State (ODH) Cop | y 3 - Monitoring Station | | |

Rev. 7/2008

II-K-16 REV. 37

Enclosure 4 (Continued)

EQUIPMENT DECONTAMINATION RECORD

| MONITORING STATION | | DATE | TIME | | | | |
|----------------------------------|------------------|------------------------|--------------------------------|--------------------------------|--|--|--|
| | | | 7 | | | | |
| EQUIPMENT DESCRIPTION (Include s | EQUIPMENT IN | | dentifier as applicab | le) | | | |
| `. | · | , | | , | | | |
| OWNER'S NAME | | PUBLICLY OWNED | PRIVATELY OWNED | COMMERCIAL OWNED | | | |
| ORGANIZATION (If Applicable) | | TELEPHONE NUM | BER | | | | |
| ADDRESS | | CITY, STATE, ZIP | | | | | |
| | | | T | | | | |
| EQUIPMENT DIAGRAM | CONTAMINATIO | ON DETECTED | | | | | |
| | | | | | | | |
| METER MODEL METER SERIAL : | # BACKGROUND | NATION MONITOR'S NA | M F | | | | |
| WETER WODE | | MONTON O NX | W E | | | | |
| LOCATION | | INITIAL READING | AFTER 1 ST DECON | AFTER 2 ND DECON | | | |
| | | | | | | | |
| | | | | | | | |
| | | | | | | | |
| | | | | | | | |
| | | | | | | | |
| | | | | | | | |
| | | | | | | | |
| | | | | | | | |
| | | | | | | | |
| | FINAL DIS | POSTION | L | | | | |
| Decontaminated and released | ☐ Impounded | i | Contaminat released fo service | ed, but r emergency | | | |
| | DISTRIE | BUTION | | | | | |
| Copy 1 - Owner Copy 2 - Att | ach to Equip Cop | y 3 - State(ODH |) Copy 4 - Monit | oring Station | | | |

II-K-17 REV. 37

Enclosure 4 (Continued)

PROPERTY RECEIPT FORM

| MONITORING STATION | DATE | TIME | |
|--|------------------|------------------------|---|
| | | | |
| PROPERTY IN | VEODMATION | | |
| OWNER'S NAME | | | |
| | PUBLICLY OWNED | PRIVATELY OWNED | COMMERCIALLY OWNED |
| ORGANIZATION (IF APPLICABLE) | TELEPHONE NUM | | - |
| | l () | | |
| ADDRESS | CITY, STATE, ZI | P | |
| | | | |
| ARTICLE DE | SCRIPTION | | |
| Note: Include serial numbers or unique identifiers if appl | icable. Estimate | a replacement va | lue if possible. |
| | | | |
| | - | | |
| PRODUCTION AND ADDRESS AND ADD | | | |
| | | | |
| | \wedge | | |
| The state of the s | | \ | |
| | | | |
| | / | . \ | |
| | | | |
| | / (, | | |
| | . X/ | | |
| / | \ \ \ \ | | |
| | | | |
| | Y | / | |
| | | / | |
| | | | |
| | | NOTIFICATION AND A CO. | |
| | | | |
| \ \ \ \ \ \ \ \ \ \ \ \ \ \ \ \ \ \ \ | / | | *************************************** |
| \ \ | | | |
| | / | | |
| | • | | |
| | | | |
| \vee | | | |
| | | | |
| | | | |
| 331393.4 | | | |
| | | | |
| | | | |
| 100.110 (100.) (100.410.) (100.410.) | | | |
| | | | |
| | | | |
| | | | |
| | | | |
| | | | |
| | | | |
| | | | |
| | | | |
| STORAGE LOCATION DISPOS | RECEIVED BY | | |
| STORAGE LOCATION | RECEIVED BY | | |
| DISTRIC | NITION . | | |
| DISTRIE | | | |
| Copy 1 — Owner Copy 2 — Attach to Item Copy | /3 - State(EMA) | Сору 4 — Мо | onitoring Station |

II-K-18 REV. 37

Enclosure 5 <u>EXPOSURE CONTROL AND MONITORING EQUIPMENT</u>

DOSIMETER CHARGER

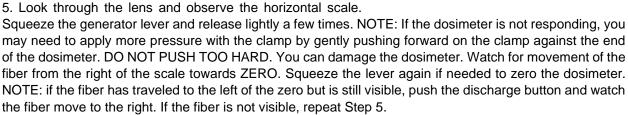
BASIC OPERATION

The CDV 750 model 6 dosimeter charger (fig. 1) is used to zero all direct reading dosimeters. The charger is self-powered, requiring no batteries. The voltage necessary to charge a dosimeter is generated by squeezing the generator lever. A discharge button allows the operator to set a dosimeter exactly on zero. The clamp trigger pulls back on the clamp to allow a dosimeter to be positioned on the charger or


be removed from the charger. The charger controls the movement of the hairline fiber inside the dosimeter. When the fiber is on zero, the dosimeter is said to be "zeroed".


CHARGING THE DOSIMETER

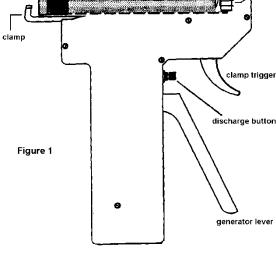
- 1. Hold the charger upright as shown in Fig. 1. Lift the clamp and pull it back to its maximum length. Place the dosimeter in the clamp and fit the dosimeter recess (opposite end from the lens) over the charging contact.
- 2. Squeeze the clamp trigger. Push the clamp forward until the end is against the eyepiece of the dosimeter.
- 3. Release the trigger. Check that the position of the dosimeter provides a good view through the lens Refer to fig. 2.
- 4. With the dosimeter locked in place and lens facing you, point towards a suitable light source, such as a light fixture, window, candle, etc. as shown in fig. 2.



- 6. To remove the dosimeter, pull clamp trigger, lift dosimeter to just above the end of clamp and pull dosimeter straight back to disengage it from the charging contact. The length of the clamp will not change unless the clamp is manually adjusted.
- 7. Record the serial numbers and the initial readings on the Dosimetry Report Form. (Form 1)
- 8. Place Dosimeters in the Dosimeter Packet and keep the packet with you as instructed.



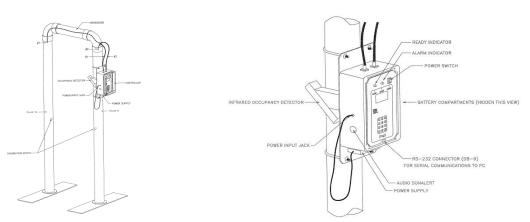




charging contact

THERMO FISHER TPM-903 PORTAL PEDESTRIANS

- 1. Unlatch the hard case and remove the pieces. There will be two vertical pillars, two-foot plates, and a crosspiece.
- Check the calibration date. If past due date, DO NOT USE.
- 3. Attach the vertical pillars to the footplates with the wingnuts.
- 4. At the location designated in the floor plan (Att-7), stand the two vertical pillars upright, approximately 32" apart. Orient the pillars so that the yellow dots are facing each other. The control box is to be on the right side when entering the portal.
- 5. Feed the two shorter coaxial cables through the crossover tube and out the small hole below the elbow on the control box pillar.
- 6. Align the vertical pillars with the crosspiece and slide the cross piece down onto the vertical pillars until it is firmly seated.
- 7. The two sides of the crosspiece are marked and should be verified that the letters or numbers correspond with the vertical pillars and connect the MHV connectors to the mating connectors on the vertical pillars.
- 8. Connect the two coaxial cables to the connectors marked with the corresponding letters or numbers on the controller.
- 9. Verify that the power switch is in the "Off" position. If the system is to be operated on batteries, install a fresh set of "D" cells at this time. Otherwise, make sure an AC power source is available, connect the power supply, and plug in the power supply.
- 10. Turn unit on and allow the portal to conduct the self-test and the background test, if a **fault** message is displayed the system **cannot** be placed in service.
- 11. Adjust the motion sensor to "see" the evacuee about 5 ft away from the portal the adjustable side flaps (if present) may be positioned to eliminate lateral interference.
- 12. Walk through the portal **without** a 1 *u*Ci Cesium check source; portal should **not alarm**. Walk through the portal **with** a check source at foot height, belt height, and head height; portal **should alarm**. If this test fails, the portal **cannot** be placed in service.



II-K-20 REV. 37

SURVEY METERS: Ludlum 26-3

- A. Before using the **Ludlum 26-3 Meter** for surveying, perform the **Operational Check**:
 - 1. Check the calibration sticker. If calibration is past due **DO NOT USE.**
 - 2. Follow these steps to install the batteries.
 - 3. Open the battery lid by turning screw ring located on the back of the meter quarter-turn counterclockwise ¼ turn.
 - 4. Release and remove the battery cover.
 - 5. Install two AA batteries each, inserting the positive terminal end of the battery towards the detector of the probe.
 - 6. Firmly insert the latch of the battery cover completely into the body of the handle. WARNING: If this procedure is not followed correctly and the latch is not inserted into the body of the instrument correctly, the latch may break, use caution.
 - 7. Replace the cover and turn the ring one quarter of a turn clockwise to secure the latch.
 - 8. Remove the detector's protective cap from the probe.
 - 9. Power the meter on by pressing the "green" OK button located on the far left. Press and hold the button for about 1 second and release.
 - 10. The LCD segments and audio should be activated.
 - 10. The current rate is displayed in cpm as the default setting.
 - 11. Place a plastic bag over the head of the meter and secure it with a rubber band.
 - 12. Scan the Source Check; Place the probe directly on the Check Source that's attached on separate document.
 - 13. Verify that the reading is within the acceptable range for the meter being used on the Check Source Document. (Example: If using meter Box: 1 A, match with the Box 1 A on the document)

IF THE METER IS NOT READING WITHIN THE RANGE LISTED, DO NOT USE THIS METER.

- 14. The meter is set to alarm at 300cpm or 0.3 kcpm.
- 15. To Power off the unit Press and hold the ON button for approximately five seconds. The display will show a 3,2,1 countdown for the final three seconds prior to powering off.

II-K-21 REV. 37

- B. When monitoring persons or equipment determine the **Background reading** in the area where the monitoring will take place.
 - 1. Hold the meter approximately 3 feet above the ground in the location you are planning to do monitoring.
 - 2. Wait four (4) seconds before taking a reading in "Counts Per Minute (CPM)".
 - 3. On the Background poster in area of use list reading in "Counts Per Minute (CPM)", should also be listed on the patient's medical chart.
 - 4. Reading should be rechecked at least once per hour.
 - If the background is ≥ 100CPM, attempt to decontaminate the area or exchange floor covering. If this is unsuccessful at reducing the background, relocate the monitoring and decontamination area and cordon off the old area and post notices accordingly.
- C. While Monitoring persons or equipment the presence of radiation will be indicated by a sustained increase in the number of clicks heard and an increase in the meter reading. Determine the location of the greatest number of clicks.

II-K-22 REV. 37

Enclosure 6 SURVEYING AND DECONTAMINATION PROCEDURES Reception / Emergency Worker Decontamination Center

I. PURPOSE

- A. The purpose of a radiological survey is to determine if a person, domesticated pet / service animal, equipment or vehicle has become contaminated with radioactive materials and to what degree.
- B. The purpose of decontamination is to prevent / limit the spread of contamination onto / into uncontaminated areas. In addition, timely decontamination will prevent the contamination from entering body openings. Contamination should be removed as soon as possible.

II. GENERAL STATEMENT OF OPERATION

Reception Center operations are to include monitoring / decontamination of evacuees and vehicles.

Emergency Worker Decontamination Center operations are to include the monitoring and decontamination of emergency response persons & equipment that have responded to or have been contaminated by a radioactive material accident.

III. PREPARATION OF A MONITORING AND DECONTAMINATION CENTER

- A. The Monitoring and Decontamination Station should be planned in such a way as to limit the flow of potentially contaminated personnel and vehicles through uncontaminated areas.
- B. Monitoring and decontamination personnel should ensure that sufficient equipment, supplies, records, and forms are available.
- C. Radioactive waste that has been collected must be kept in a secure room until picked up by a qualified agent.
- D. Ensure Supervisor/Exposure Coordinator Procedures are followed.
- E. Perform an operational check of the monitoring equipment.
- F. Determine the level of background radiation in the screening/monitoring area. This reading should be recorded on a poster in the area of use.
- G Personnel Protective Equipment:

Vehicle Monitor/Decon: Turn out-gear with rubber gloves.

Scribe: Rubber gloves, Rubber boots Helpers: Rubber gloves, Rubber boots

Personnel Monitor/Decon: Tyvek suits, Rubber gloves, and Paper boots

Scribe: Rubber gloves, Paper boots Helpers: Rubber gloves, Paper boots

II-K-23 REV. 37

H. Notify the County Fire Services/ESF-4 Officer when you start receiving contaminated persons and / or vehicles. 330-424-9049

IV. <u>Initial Personnel Contamination Survey with TPM-903 Portal:</u>

- A. Turn the portal on and allow it to perform the self-check.
- B. Individuals should stop about 10 feet from the portal and wait until instructed to proceed into the portal.
- C. Individuals will be directed to the portal monitor one at a time, about (1) once every (10) ten seconds.
- D. Evacuees should walk through the portal at a normal rate without stopping.
 - If the alarm sounds direct the evacuee to the appropriate locker room for decontamination.
 - 2. If **no alarm sounds** mark as clean and direct the evacuee to the registration area, KI will be distributed if needed.
- NOTE: **Personal vehicles** will be impounded if the vehicle occupants cause the portal to alarm.

Emergency Worker vehicles will be directed to decontamination if the occupants cause the portal to alarm.

- E. After a contaminated individual departs the portal, wait 20 seconds before allowing the next evacuee to pass through the portal.
- F. If the portal indicates high background you must attempt to clean the monitoring area, if unsuccessful move the monitoring location.

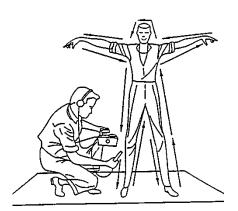
V. <u>Initial Personnel Contamination Survey with the Ludlum 26- 3:</u>

To be used if the Portal Monitor is not available.

- A. Perform an operational check of the Ludlum 26-3 Survey Meter.
- B. Perform background check in the area of use and record reading.
 - D. Direct person to the first monitoring station. Begin a Personnel Monitoring Record for all people reporting to the Monitoring Area.
 - E. Persons being monitored (**approximately 3.9 minutes**) should stand with their arms and legs spread slightly apart.

II-K-24 REV. 37

1. The monitor should hold the protected probe, facing the body approximately 1-3 inch and move approximately (6) inches per second over the entire body, moving the probe downward on one side of the neck, the collar, the shoulder, arm, wrist, hand, underarm, armpit, side of body, side of leg, around the cuff and shoe, including the sole of the shoe. The inside of the leg from the cuff to the groin will be surveyed and the procedure will continue on the other side of the body, front and back.



- 2. Measurements on clothing or skin less than 300 cpm above background radiation are considered clean and that individual may leave or proceed to the Red Cross Station for registration/housing.
- 3. The presence of contamination will be indicated by a reading of 300 cpm above background or higher on the meter, as well as by an increase in the number of clicks from the speaker. The audible response will make it possible to pinpoint any "hot spots" on the person being surveyed. For maximum meter response, hold probe stationary for 4 seconds. If a reading of 300 cpm above background or higher is indicated, relay the results to the scribe to be recorded, decontamination is required, and the monitor must: notify the County Fire Services/ESF-4 Officer 330-424-9049.
- 4. If a reading of **3000 cpm** or greater is found in the area of the head, face, neck, or chest a hospital visit is required after decontamination.
- 5. The contaminated person should then be advised to proceed to the Decontamination Area.
 - 6. A completed Personnel Monitoring Record (Form 4) should be forwarded to the monitor in the Decon Area, so decon information can be added.

VI. Secondary Monitoring and Decontamination after using the TPM 903 Portal:

- A. Conduct an Initial Contamination Survey as outlined on page 3 of this attachment.
- B. Follow instructions listed below.

Secondary Monitoring and Decontamination after using the Ludlum 26-3:

- A. Review the Personnel Monitoring Record. (Form 4)
- B. The person is requested to remove any contaminated clothing and place it into a radiation disposal bag. The storage area for the bag must be secured.

II-K-25 REV. 37

- C. A Property Receipt Form (Form 5) will be issued to any person who must leave any contaminated clothing or equipment.
- D. If the evacuee is found contaminated (**300 cpm above background or higher**), direct the person to the washing stations for decontamination (hand sink or shower).
- E. Wash using mild soap and tepid water.
- F. Wash the most contaminated area first and work toward the least contaminated.
- G. Avoid spreading the contamination to body openings and the eyes.
- H. Dry off.
- I. Resurvey contaminated area(s) with Ludlum 26-3 and record the results.
- J. If all previously contaminated areas are found clean (less than 300 cpm above background), proceed to the Registration area.
- K. If the person is still contaminated (**300 cpm above background or higher)**, wash again and be re-surveyed.
- L. Give the individual a copy of the Personnel Monitoring Record. (See Form 4) and instruct the evacuee to proceed to registration / instruct the emergency worker he/she is to return DOSIMETRY to their supervisor.
- M. Be sure evacuees have suitable clothing to replace what was taken away. Contact the Red Cross or Salvation Army for needed items.
- N. If the person is still contaminated after the second washing, the Monitor will notify the County Radiological Officer and have the person transported to the Salem Regional Medical Center in Salem Ohio.

VII. Monitoring of Domesticated pets and Service Animals

This process excludes animals classified as livestock, birds, reptiles, amphibians, fish, and arthropods.

It is likely that pets will be decontaminated to levels preventing the spread of contamination to humans and the environment; they will then be allowed to return to background levels by natural processes.

II-K-26 REV. 37

SECTION II – PART K

- a. All pets will be under the control of their owners at all times. Any animal entering the Reception Center will be penned or on a leash. Under no circumstances should animals be allowed to run freely while at Reception Center.
- b. Owners will be monitored prior to their animal, if the owner is determined to be contaminated, and then the animal will automatically be assumed to be contaminated as well.
- c. Monitoring for animals can be accomplished using portal monitors or hand-held portable survey instruments. "See section IV and V of this attachment"
- d. For pets requiring decontamination, pet owners will be issued rubber gloves and given instructions on proper decontamination techniques. Decontamination of pets will include washing them with soap & water, and then simply rinsing.
- e. Hair, excreta, and any other potentially contaminated materials should be collected and held for proper storage and disposal.
- f. Personnel monitoring forms will be completed for any animals monitored/decontaminated. Forms will be maintained as prescribed by the existing county radiological plan.
- g. Owners will be advised of existing Red Cross policy regarding animals at Care Centers prior to departing the facility.

VIII. <u>General Public Vehicle Monitoring and Decontamination Procedure</u> <u>POST ACCIDENT</u>

NOTE: If the driver or passenger is found contaminated during personnel monitoring, ensure the vehicle is **IMPOUNDED**.

- A. General Public vehicles may be monitored / decontaminated as time / resources permits using the following procedure.
- B. Perform an operational check of the Ludlum 26-3 Survey Meter.
- C. Perform background check in the area of use and record reading.
- D. The interior of vehicles should be surveyed before decontamination is attempted. Hold the probe approximately 1 inch from the surface and move at approximately 6 inches per second paying particular attention to the door handles, steering wheel, seats, and floor. If any contamination is present (300 cpm or greater above background), IMPOUND the vehicle.

II-K-27 REV. 37

NOTE: DO NOT ATTEMPT TO DECONTAMINATE VEHICLES THAT HAVE THEIR INTERIOR CONTAMINATED

- E. The radiological monitor should monitor the vehicle by positioning the probe to survey the door handles, grill, bumpers, tires, and wheel wells. Hold the probe approximately 1 inch from the surface and move at approximately 6 inches per second.
- F. Document your findings on an Equipment Decontamination Record (Form-3)
- G. Working upwind to avoid spray, hose down the exterior of the car with water at an optimum distance of 15 to 20 feet.
- H. Wash with soap and water using sponge or brush, spray surfaces with water to rinse so contaminated water does not splash onto your body.
- I. Work from the roof to the bottom of the vehicle to avoid recontamination.
- J. Re-survey the vehicle for contamination (**300 cpm or higher** above background). If the vehicle is still contaminated move it to a secured isolation area and lock it.

IX. <u>Procedures for Emergency Vehicle Monitoring / Decontamination</u>

- A. Perform an operational check of the Ludlum 26-3 Survey Meter.
- B. Perform background check in the area of use and record reading.
- C. The interior of vehicles should be surveyed before decontamination is attempted. Hold the probe approximately 1 inch from the surface and move at approximately 6 inches per second paying particular attention to the door handles, steering wheel, seats, and floor.
- D. Passengers are directed to the Personnel Monitoring/Decon Area.
- E. If the occupants cause the portal to alarm. The interior will be monitored and decontaminated.
- F. The radiological monitor should monitor the outside of the vehicle by positioning the probe to survey the door handles, grill, bumpers, tires, and wheel wells. Hold the probe approximately 1 inch from the surface and move at approximately 6 inches per second.
- G. If any contamination is present (**300 cpm** or greater above background), note this on the Equipment Decontamination Record (Form-3).

II-K-28 REV. 37

- H. Vehicles that are found to be contaminated (reading of 300 cpm or greater above background) will be directed to the appropriate Decontamination Area where the vehicle will be decontaminated.
- I. The equipment operator should drive the vehicles to the Vehicle Decontamination Area.
- J. Work upwind to avoid spray, hose down the exterior of the car with water at an optimum distance of 15 to 20 feet.
- K. Wash with soap and water using sponge or brush, spray surfaces with water to rinse so contaminated water does not splash onto your body.
- L. Work from the roof to the bottom of the vehicle to avoid recontamination.
- M. If the interior is contaminated and depending on the need for that vehicle's immediate use, you may try;
 - Wiping down the area inside the vehicle with moist towels (Handy wipe).
 - Using masking tape sticky side out to blot up the material.
- N. After decontamination re-survey the vehicle (inside and outside) for remaining hot spots (300 cpm to 30,000 cpm above background) this is considered fixed contamination. The interior hot spots that may come in contact with occupants will be covered with plastic and the area marked. The vehicle may then be released for service inside the EPZ, this decision depends upon the need for its immediate use.
- O. Upon completion, the unit will be released to the vehicle staging area, which is located at the Columbiana County Career & Technical Center or put back in service.
- P. If the reading is 30,000 cpm or greater anywhere the vehicle must be impounded
- Q. Issue a Property Receipt Form (Form- 5) to the owners of impounded vehicles and/or property.

X. VEHICLE SCREENING GUIDANCE

GENERAL PUBLIC VEHICLES

- General Public vehicles found with external contamination will be impounded.
- When a vehicle is screened and the exterior is found to be clean, the interior is assumed clean pending the screening of the occupants.

II-K-29 REV. 37

SECTION II – PART K

• If the occupant of a General Public vehicle is found contaminated the vehicle is impounded.

EMERGENCY WORKER VEHICLES

- Emergency Vehicles found to have external contamination will be monitored and decontaminated.
- After decontamination Emergency Vehicles with fixed areas of contamination up to 30,000 cpm may be placed back into service depending upon the need for the vehicle.
- Emergency Vehicles with fixed contamination over 30,000 cpm must be impounded.

II-K-30 REV. 37

MEDICAL AND PUBLIC HEALTH SUPPORT

I. <u>PURPOSE</u>

This section will provide medical services of contaminated persons.

II. MEDICAL FACILITIES

A. Salem Regional Medical Center - Salem, Ohio

- Serves as the primary care facility to receive and treat persons exposed, contaminated, or injured as a result of a radiological incident at Beaver Valley Power Station (BVPS). The hospital has an <u>87-bed</u> capacity.
- 2. Upon discharge of 50% of ambulatory patients, the facility can accommodate 40 patients.
- In the event of an evacuation of East Liverpool, the City Hospital may be evacuated to the Salem Regional or Weirton Hospital according to their internal procedures.
- 4. Lists of trained individuals are retained at Columbiana County Emergency Management Agency and Salem Regional Medical Center. The total number of trained individuals varies with normal turnover and staffing requirements.

B. **Weirton Hospital** – Weirton WV.

- 1. Serves as the backup for the primary medical facility in the treatment of contaminated/injured individuals. The hospital has a 238-bed capacity and is identified as a level 4 trauma center.
- 2. Upon discharge of 50% of ambulatory patients, the facility can accommodate 117 patients.
- 3. Hospital personnel receive training in handling radiological victims. Records kept by local authorities.
- C. For backup hospitals in the event of an overflow, see The State of Ohio Radiological Emergency Preparedness (REP) Plan, XI. NUREG-0654 Criteria L.
- D. Emergency response staffing rosters are maintained by each hospital department.
- E. Salem Regional Medical Center guidance is referenced in Sec VI II

Note: Health – Medical Officer in the county EOC is responsible for coordinating the evacuation of nursing homes and hospitals in the EPZ.

II-L-1 REV. 37

III. EVALUATION OF RADIATION EXPOSURE

A. Salem Regional Medical Center will provide diagnostic evaluation services for individuals with an uptake of radiological materials. Facilities may also seek assistance from the Radiation Emergency Assistance Center/Training Site (REAC/TS) Department of Energy, in the performance of these services.

IV. TRANSPORTATION

- A. Local ambulance and medical services will provide transportation of patients. Radiological training is offered for medical and transportation emergency resources personnel who provide transportation to medical facilities for contaminated, injured persons of the public and emergency response organizations.
- B. If local public and private transportation is not sufficient for complete evacuation, Columbiana County EMA will request additional support through Ohio EMA.
- C. Transport crews in Columbiana County do not perform monitoring or decontamination of patents.

V. <u>SPECIAL FACILITIES / NURSING HOMES AND HEALTH CARE</u>

- A. Nursing homes and health care facilities located within the EPZ shall be safely evacuated to a health care facility of an equal level of care to provide a safe area for those patients who must be sheltered in place. Those patients, whose conditions permit, may be temporarily sent to stay with relatives. Nursing Homes and Health Care Facilities are required to have internal plans and agreements with other facilities in the event that evacuation is necessary.
- B. Receiving hospitals and health care facilities outlined in the paragraph above shall be prepared for augmentation of personnel, patients and resources of nursing homes and health care facilities evacuating from the EPZ. Receiving facilities shall accept nursing home residents or homebound individuals and provide for their continued and uninterrupted health and medical services dependent upon the availability of personnel, beds, and equipment.

II-L-2 REV. 37

RE-ENTRY / RECOVERY AND POST- ACCIDENT OPERATIONS

I. PURPOSE

This section identifies general plans for recovery, re-entry, relocation, and return following a release of radioactive material from the Beaver Valley Power Station (BVPS), which results in evacuation or sheltering of an affected area.

II. OVERVIEW

- A. Columbiana County Commissioners will initiate termination of the emergency response and entry into the recovery phase based upon advice from staff assembled at the Emergency Operations Center (EOC) and recommendations from State and Federal agencies and the utility.
- B. The emergency response effort will shift from an emergency phase to recovery only after the following conditions are satisfied:
 - BVPS officials inform the County Commissioners that releases of radioactive material from the power station to the environment are within acceptable levels or have ceased; the plant is in a stable condition; there will be no further releases of radioactive material; and the utility declares the emergency terminated.
 - 2. State and Federal field monitoring teams verify that releases have ceased. Continue monitoring and sample analysis to refine and specifically define contaminated areas and hot spots.
 - Contaminated areas in the county have been identified to prevent inadvertent entry. Boundary may be adjusted depending on natural or man-made barriers which are near the contaminated area, and which lend themselves to effective control of access.
 - 4. The State makes the recommendation to relax protective measures in accordance with <u>The State of Ohio Radiological Emergency Preparedness</u> (REP) Plan and State Agency Procedures. Boundary may also include a buffer zone to prevent contaminated drift through wind or water runoff.
- C. The Columbiana County Emergency Management Agency Director will be responsible for convening and chairing the Columbiana County Post Accident Operations Committee (PAOC) comprised of key EOC staff to include:
 - 1. Columbiana County EMA Director (lead)
 - 2. Columbiana County Commissioners
 - 3. County Engineer
 - 4. Columbiana County Sheriff
 - 5. Radiological Officer
 - 6. Ohio EMA Resident Radiological Analyst
 - 7. Fire/EMS Liaison
 - 8. Department of Health Representatives

II-M-1 REV. 37

SECTION II – PART M

- 9. Ohio State University Extension Agent
- 10. Columbiana County Schools Representative
- 11. Public Information Officer
- 12. BVPS Technical Liaison
- 13. Local Elected Officials
- D. The PAOC will monitor various State, Federal and Utility activities relating to recovery, reentry, relocation, and return including:
 - 1. Radiological assessment of milk, food, and water.
 - 2. Decontamination.
 - 3. Disposal of radioactive waste.
 - 4. Establishment of long-term radiological monitoring program.
 - 5. Recommendations regarding protective actions.
- E. The PAOC will implement applicable procedures including:
 - 1. Continued provision for care of evacuees at care centers.
 - 2. Transportation assistance for evacuees.
 - Restoration of all essential services.
 - 4. Security control throughout the recovery period.
 - 5. Informing all County Departments of the progress of the recovery through periodic updates.
- F. Federal, State, and local resources will be available to support post-accident operations determined to be necessary. The Ohio EMA will advise the county on available sources of Federal and State financial assistance and will assist the County in applying for such assistance if it is needed.

III. RELOCATION, RE-ENTRY, RETURN, RECOVERY

- A. The PAOC will coordinate with the State Dose Assessment Team to conduct the following:
 - Establish the Restricted Zone
 - Monitoring teams have determined the actual deposition of radioactive material. The State Ingestion Zone Recovery and Re-entry Advisory Group (IZRRAG) will develop a map showing actual deposition levels. The County may add a Buffer Zone and identifiable and easily secured boundaries.
 - <u>Relocating residents</u> residing inside of the Restricted Zone not already evacuated during the Plume Phase with priorities established in procedures or as the situation requires.
 - Reentering the evacuated zone to provide vital services. New access control
 points must be established while still maintaining access control points and
 security for the total initial evacuation zone. The notification of local officials
 in order to facilitate the re-establishment of essential public services. Persons
 reentering the Restricted Zone will receive an exposure control briefing, will

II-M-2 REV. 37

be issued Dosimetry, and report to Monitoring and Decontamination upon exit. Monitoring and Decontamination will follow the same guidelines as during the Emergency Phase.

- Return evacuees back to homes not affected by ground deposition.
 - The return area, if the size of it warrants, may be divided into sub-areas in order to return the population one or two sub-areas at a time to ensure more efficient use of public service resources and manpower.
 - 2. The notification of the Red Cross and any other organization with responsibilities in the care of evacuees, in order to inform the people in their care of the return and to make any special arrangements, as in the case of people with special needs or hospitals.
 - 3. The general public will be informed of those areas for return and any advisories in place through the Joint Information Center (JIC).
- B. Redefinition of the Restricted Zone will result over time due to the decay of radioactivity, weathering and/or recovery efforts.

C. Recovery

The Columbiana County EMA Director will be responsible for convening and chairing a Recovery Sub-committee comprised of key EOC staff to include key PAOC members:

County Commissioners

County Engineer

County Law Enforcement

Radiological Officer

OEMA Resident Radiological Analyst

Health Department Representative

Fire/EMS Liaison

Agriculture Service Agent

Public Information Officer

Local Government Liaisons (as appropriate)

Additional EOC staff as necessary

- 1. The Recovery Sub-committee will monitor various State, Federal and Utility activities relating to recovery and cleanup and will implement applicable procedures and provide assistance as appropriate.
- Recovery efforts will include pertinent responses to: cleanup, return of business, return of residents, financial rebuilding and reimbursements, longterm responses, long term isolation of areas, and all other issues that may arise.

II-M-3 REV. 37

EXERCISES AND DRILLS

I. PURPOSE

The purpose of this section is to provide exercises and drills of the Columbiana County Radiological Emergency Response Plan, which will help identify deficiencies in the plan and improve emergency response capabilities.

II. CRITERIA

- A. An exercise will be conducted on a biennial basis in conjunction with the Beaver Valley Power Station (BVPS) and the State of Ohio. (See Enclosure 3). This exercise will include local and State agencies in order to assess their resources and capability to respond to a nuclear emergency. A scenario will be developed, and the actual physical performance of County, local and State agencies and departments will be demonstrated. (See Enclosure 1).
- B. Additional exercises may be conducted by any agency having a response role for an incident at the BVPS. This exercise or drill may be locally devised and may involve one or more agencies, which will strive to improve operations through the exercise process. Exercises may be operational exercises or tabletop exercises.
- C. At least three months prior to the biennial BVPS exercise, BVPS, Columbiana County, and Ohio EMA officials will develop a scenario. Scenarios used in exercises are to be drafted in such a manner as to reflect a realistic series of events, which may serve to develop, or evaluate, the professional response capabilities of the agency or agencies under evaluation. Scenarios should include the following major criteria in order to achieve exercise goals and objectives: (See Enclosure 2).
 - 1. The objective(s) of the drill or exercise.
 - 2. Dates, times, sites for scheduled activity, and participating agencies.
 - 3. The simulated event or events in chronological order.
 - 4. A timetable of real and simulated initiating events.
 - 5. A narrative summary describing the conduct of the exercise or drill.
 - 6. Observation and critique schedule.
- D. The major scenario will be varied from exercise to exercise so that all major elements of the plan and preparedness organizations are tested within an eight (8) year period or as suggested in the FEMA REP Program Manual. The County will work with the State and BVPS to ensure the scenario drives necessary responses. If not, County will plan drill accordingly to meet all objectives.
- E. Coordination of the exercise date with the NRC and FEMA will be arranged so that evaluation teams can be present and participation by Federal response organizations is possible. This includes providing advance-supporting materials.

II-N-1 REV. 37

- F. REP exercises will be conducted with appropriate number of responders and in accordance with FEMA and NRC policies and exercise methodology.
- G. All major elements of the plans/procedures will be tested at minimum at the frequency specified by the REP Program Manual. Scenarios for exercises will be varied from exercise to exercise and include all required scenario variations during the exercise cycle.

III. DRILLS

A. Communications Drills

- 1. BVPS conducts a radio test daily by contacting the Columbiana County Sheriff's Office.
- 2. The Sheriff tests his communications capability by contacting police units through normal dispatch procedures.
- 3. Testing of the siren system is coordinated by BVPS and is implemented as follows: Silent test weekly, Growl test quarterly, Full Cycle once per year.
- Tests of the Initial Notification systems and Gold Executive Conference are performed monthly, with content checks performed. The tests are initiated by BVPS. Backup radio checks are performed quarterly with content messages.
- 5. Ohio EMA tests radio systems between the State and County EOC's on a monthly basis.
- 6. Local response organizations use notification systems on a daily basis to conduct normal operations.

B. Medical Emergency Drill

A medical emergency drill with a simulated radiologically contaminated injured and/or exposed individual will be conducted annually. This drill will involve resource integration from EMS units and a primary or alternate hospital as listed in Section L-II.

C. Radiological Monitoring Drill

A radiological monitoring drill involves the collection and simulated analyses of sample media such as water, soil, vegetation, and air, as well as provisions for communications and record keeping.

Ohio EMA, in conjunction with BVPS, has the primary responsibility for conducting such drills annually. Columbiana County does not perform field radiological monitoring; however, they will support the State and Utility during these drills.

D. Ingestion Pathway Drill

Ingestion Pathway Drills will be conducted biennially. Evaluated drills are required once in the eight-year cycle and is primarily a function of the State.

II-N-2 REV. 37

- Columbiana County will conduct a drill biennially on the County's portion of the Intermediate Phase response.
- E. The County will consider alternatives to drills to meet capabilities. Such alternatives could be real-world emergencies, non-power plant drills, out of sequence events, etc.

IV. EVALUATION

- A. A critique by appropriate local, State, and Federal observers will be held as soon as possible after the exercise or drill in accordance with FEMA Guidance.
- B. It is the responsibility of Ohio EMA and Columbiana County EMA to ensure that all emergency plan and procedure shortcomings identified by participants or observers during drills, exercises and plan reviews are corrected. The Ohio EMA and the Columbiana County EMA will assist the participants with any revisions necessary to improve response. Findings identified by Federal agencies will be addressed to the Executive Director of the Ohio EMA through FEMA, Region V, and Regional Assistance Committee Chairman. It is the responsibility of the Executive Director of the Ohio EMA to ensure a timely response to such correspondence.

II-N-3 REV. 37

Enclosure 1

TEST EXERCISE CHECKLIST

The purpose of this table is to evaluate the procedures established to respond to a nuclear incident.

| A. | COLUMBIANA COUNTY SHERIFF | |
|----|---|--|
| | Time notified of incident. Did they contact all personnel on the notification list? Was proper confirmation of emergency procedures followed? Were roadblock sites designated? | |
| | <u> </u> | |
| В. | SCHOOL SERVICES OFFICER | |
| | Alert all schools of incident during session? Notify schools to be used as Care Centers? Make arrangements for use of school buses? | |
| C. | COUNTY ENGINEER | |
| | Were arrangements for roadblocks made with the Sheriff? Were personnel alerted to report? Was aid requested from the State Highway Department? Were plans made for re-entry? | |
| D. | AMERICAN RED CROSS | |
| | Were notifications made to shelter managers? Were County Chapters of the ARC notified? Were arrangements made for mobile kitchens and food? | |
| E. | FIRE DEPARTMENTS | |
| | Time notified of incident. Did volunteers respond? Was coordination made with adjacent fire departments? | |

II-N-4 REV. 37

F. COLUMBIANA COUNTY EMA

| 1. | Was the County Agriculture Extension Service Notified? Time? |
|-----------|--|
| 2. | Was the County Health District Notified? Time? |
| | Was the American Red Cross notified? Time? |
| | Were Care Centers alerted? |
| | Were arrangements made to support evacuees? |
| | Was coordination with other County agents made? |
| Ο. | was coordination with other bounty agents made: |
| | |
| 00 | DLUMBIANA COUNTY HEALTH DISTRICT |
| | |
| | Was the Health Department notified of the incident? |
| | Were preparations for sanitation facilities made? |
| 3. | Was assistance requested from the Ohio Health Department? |
| | |
| | |
| _ | UA ATATE LUGUNAN DATRAL |
| <u> </u> | IIO STATE HIGHWAY PATROL |
| <u>OH</u> | HIO STATE HIGHWAY PATROL |
| | Was the Highway Patrol notified? Time? |
| 1. | |
| | 2. 3. 4. 5. 6. CC 1. 2. 3. |

II-N-5 REV. 37

Enclosure 2

TEST EXERCISE SCENARIO (OUTLINE) (To be considered as a Sample Format)

All participants in an exercise, or drill, for the validation of a Radiological Emergency Response Plan will incorporate the following features into the scenario:

- a. The basic objective(s) of each drill and exercise and appropriate evaluation criteria.
- b. The date(s), time period, place(s), and participating organizations.
- c. The simulated events.
- d. A time schedule of real and simulated initiating events.
- e. A narrative summary describing the conduct of the exercise or drill to include such things as simulated casualties, offsite fire department, rescue of personnel, use of protective clothing, deployment of radiological monitoring teams, and public information activities.
- f. A description of the arrangements for and advance materials to be provided to official observers.

II-N-6 REV. 37

Enclosure 3

FEDERAL EVALUATED DRILL REQUIREMENTS SCHEDULED EXERCISES/DRILLS

EXERCISE/DRILL FREQUENCY

POWER PLANT EXERCISES:

A. Partial Participation (Mini Drills)

B. Full Participation

Annually

Biennially

COMMUNICATION DRILLS:

State/Local Government Weekly

MEDICAL DRILLS

Conducted annually and evaluated biennially.

DRILL TABLE

| <u>2024</u> | <u>2025</u> | <u>2026</u> | <u>2027</u> | <u>2028</u> | <u>2029</u> | <u>2030</u> | <u>2031</u> |
|--------------------------|-------------|---------------------------------------|-------------|-------------|-------------|-------------|-------------|
| <u>FP</u> <u>RRRR</u> | <u>MS-1</u> | <u>PP</u> <u>ING</u> <u>HAB</u> | <u>MS-1</u> | <u>FP</u> | <u>MS-1</u> | <u>PP</u> | <u>MS-1</u> |
| <u>6/11</u> | | <u>6/9</u> | | <u>6/6</u> | | <u>6/11</u> | |

LEGEND:

FP = Full Participation Plume Phase

HAB = Hostile Action Basis

RRRR = Relocate/Reentry/Return/Re-occupancy ING = Ingestion Zone (This is a State Function)

MS-1 = Medical Services

PP = Partial Participation by the State of Ohio

II-N-7 REV. 37

RADIOLOGICAL RESPONSE TRAINING

I. PURPOSE

The purpose of this section is to describe the training provided to emergency personnel in Columbiana County who may be called upon to respond to an emergency at the Beaver Valley Power Station (BVPS).

II. TASKS AND RESPONSIBILITIES

- A. County EMA Director
 - 1. The establishment and maintenance of training needs and requirements within the jurisdiction for:
 - a. Radiological monitors (including Decontamination Teams).
 - b. Radiological monitor instructors.
 - c. Specific emergency response training.
 - 2. The scheduling and conduct of initial training and annual retraining programs for response personnel.
 - a. Reference: The State of Ohio REP Plan
 - b. Reference: See Enclosure 1.
 - 3. To assist in the conduct of training in Columbiana County by Ohio EMA personnel.
 - 4. Coordination of training requests and activities.

III. PROCEDURES

- A. The EMA Director will work to ensure the availability of radiological response training for involved agencies and personnel within their jurisdiction.
- B. Priorities of training will be established and met in accordance with XIV. NUREG Criteria O, *The State of Ohio REP Plan*.
- C. Authorities for scheduling and performance Ref; XIV. NUREG Criteria O, <u>The State of Ohio REP Plan</u>.
- D. General review of training records will be conducted on an annual basis and maintained at the County level to show:
 - 1. Courses scheduled.
 - In-course reviews and comments.
 - 3. Courses completed.
 - 4. Attendees.

II-O-1 REV. 37

SECTION II – PART O

E. All reports for training will be submitted through the EMA Director or as directed in XIV. NUREG Criteria O, *The State of Ohio REP Plan*.

IV. STATE TRAINING PROGRAMS

- A. The Ohio EMA is responsible for providing radiological related training programs for local government and private agencies in Ohio.
- B. The Ohio EMA will conduct training for health professional personnel in health effects of ionizing radiation exposure and in the monitoring, decontamination and treatment of exposed persons.
- C. The Ohio Emergency Management Agency (Ohio EMA) will ensure that radiological response training is conducted for State and local agencies requesting such training. The Ohio EMA has the authority to schedule and perform such training as outlined in Section XIV. NUREG Criteria is located in O.1.B of <u>The State of Ohio REP Plan.</u>

V. COLUMBIANA COUNTY TRAINING PROGRAMS

- A. CCEMA will conduct joint training sessions for its own personnel and State and local agencies:
 - 1. Monitoring
 - 2. Evacuation implementation
 - 3. Public notification and protective action recommendations
 - 4. Communications
 - 5. Federal interface
 - 6. Press relations
 - 7. EOC operations
 - 8. Director, Dept. Director
- B. Coordination training for local services personnel is conducted annually to ensure that the response agreed upon is workable and/or to provide for improvements.
- C. Training of mutual aid organizations will be conducted as necessary per LOA.

VI. TYPES OF TRAINING

A. Introduction to Emergency Planning

This course provides an overview of the Columbiana County Emergency Plan, accident classification levels, protective action recommendations, functions of the BVPS Joint Information Center, communications between the county and the utility, procedures for notification of response agencies and the public and basic EPZ concepts. This course is applicable to all emergency response personnel.

II-O-2 REV. 37

B. Suggested Operational Guidance (SOG) Training

These courses provide in-depth training on the specific responses and actions required by an agency or organization as outlined in its SOG. It includes notification of the agency or organization, notification of emergency personnel, and major responsibilities for key responders within each organization. SOG training is applicable to all emergency personnel or individuals with SOG's.

C. Practical

Some SOG courses will include practical, or walk-throughs of the specific actions or functions discussed in the SOG course. Practical hands-on training will be provided to emergency personnel within an organization to provide them with experience in performing specific tasks. EOC practical's will be provided to persons managing or directing a specific task or function from the EOC.

D. Radiological Training

Several radiological courses will be provided, including the following:

1. Radiological Exposure Control

This course includes an explanation and hands-on use of dosimetry and Potassium Iodide (KI). This course is for most emergency workers.

2. Radiological Monitoring (RM)

This course includes an explanation of radiation and radioactive materials, biological effects of radiation, use of survey instruments, portal monitors, KI, dosimeters, monitoring for contamination, decontamination procedures and an overview of basic principles of nuclear power generation. This course, offered by Ohio EMA, is applicable to selected emergency personnel.

3. Radiological Monitoring and Decontamination

This course provides advanced training in the use of survey instruments, portal monitors, and decontamination. This course, offered by Ohio EMA, is applicable to emergency personnel who will perform monitoring and decontamination of people and vehicles.

E. Emergency Operations Center (EOC Training)

This course provides an overview of EOC operations including notification of EOC personnel, tasks of specific groups in the EOC, purpose and location of EOC equipment, message, and information flow in the EOC. "See SOG – 1"

F. Briefings

In addition to formal training, Columbiana County Emergency Management Agency (EMA) and Ohio EMA also provide familiarization briefings periodically on items of interest to the response agency/group.

G. Frequency of Training

II-O-3 REV. 37

Initial training will be scheduled expeditiously for all newly assigned emergency personnel. Retraining and refresher training will be offered at least annually thereafter.

- All requests from local agencies for training conducted by State or Federal agencies will be submitted through or coordinated with the Columbiana County EMA. <u>The State of Ohio REP Plan</u> contains a listing of available State and Federal courses.
- 2. The Columbiana County EMA will maintain a listing of trained personnel and emergency assignments.
- 3. Columbiana County EMA will coordinate training with primary and secondary responders.
- 4. Just-in-time training will be provided as the need arises.
- H. Additional training is available from <u>Beaver Valley Power Station</u> and FEMA as requested.

II-O-4 REV. 37

Enclosure 1

TRAINING REQUIREMENTS EMERGENCY RESPONSE PERSONNEL TRAINING MATRIX

| | INTRO TO EP | EOC | SOG | RADIOLOGICAL EXPOSURE CONTROL | MON/ DECON | RM |
|---------------------------------|----------------|-----|-----|-------------------------------------|---------------|----|
| COLUMBIANA COUNTY | | | | | | |
| Commissioners | Х | X | х | | | |
| EMA Director | Х | Х | Х | Х | X | Х |
| EOC Operation | X | X | Х | | | |
| Engineer | X | Х | Х | X | | |
| Engineer's Liaison | Х | Х | Х | Х | | |
| Sheriff | Х | Х | Х | Х | | |
| Sheriff's Liaison | Х | Х | Х | Х | | |
| Sheriff's Dispatcher | Х | | Х | Х | | |
| Health/Medical Coordinator | Х | Х | Х | | | |
| General Health District Liaison | Х | Х | Х | | | |
| Radiological Officer | Х | Х | Х | Х | Х | Х |
| ARC Representative | Х | Х | Х | | | |
| Human Services Rep. | Х | Х | Х | | | |
| Public Info. Officer | Х | Х | Х | | | |
| Public Info. Ass't. | Х | Х | Х | | | |
| Public Inquiry Controller | Х | Х | Х | | | |
| Message Controller | Х | Х | Х | | | |
| Message Logger | X | Х | X | | | |
| Messengers | X | Х | X | | | |
| Status Board Keeper | X | X | X | | | |
| Coop. Extension Agent | X | X | X | | | |
| Fire/EMS Liaison | X | Х | X | Х | | |
| County School Sup't. | X | Х | X | X | | |
| ARES Representative | X | X | X | X | | |
| LOCAL | | | | | | |
| Fire/EMS Chiefs | x | | x | x | | X |
| Fire/EMS Personnel | Х | | Х | Х | | Х |
| Mon/Decon Teams | Х | | Х | Х | Х | Х |
| Dosimetry Coordinators | Х | | Х | Х | | Х |
| Route Verification Teams | Х | | Х | Х | | Х |
| Police Chiefs | Х | | Х | Х | | |
| Police Dept. Personnel | X | | X | X | | |
| School Sup'ts. | X | | X | X | | |
| Transportation Directors | X | | X | X | | |
| Bus Drivers | X | | X | X | | |
| Critical Worker | X | | X | X | | |
| Amateur Radio Operators | X | | X | X | | |
| Sheriff Deputy | X | | X | X | | |
| STATE | 7. | | 1 | | | |
| | | | | | | |
| ODOT | Х | Х | Х | Х | | |

SECTION II – PART O

Training Modules Ohio EMA

- 1 Basic Principles of Radiation
- 2A Biological Effects general
- 2B Biological Effects Medical Personnel
- 3 Contamination Pathways
- 4 Exposure Control
- 5 Basic Radiological Emergency Response
- 6A Instrumentation Dosimetry
- 6B Instrumentation Survey Instruments
- 6C Instrumentation Portal Monitors
- 6D Instrumentation Survey Instruments General
- 6E Instrumentation UltraRadiac
- 7A Personal Protective Equipment Medical Personnel
- 7B Personal Protective Equipment Fire/Police/EMS
- 7C Personal Protective Equipment Field Monitoring Teams
- 7D Personal Protective Equipment Monitoring and Decontamination Facility
- 8A Sampling Techniques Early Phase
- 8B Sampling Techniques Intermediate Phase: EPA
- 8C Sampling Techniques Intermediate Phase: ODA
- 8D Sampling Techniques Intermediate Phase: ODNR
- 9A Radiological Monitoring & Decontamination Personnel (Monitoring)
- 9B- Radiological Monitoring & Decontamination Personnel (Decontamination)
- 9C Radiological Monitoring & Decontamination Vehicles/Equipment (Monitoring)
- 9D Radiological Monitoring & Decontamination Public Vehicles (Decontamination)
- 9E Radiological Monitoring & Decontamination Emergency Vehicles/Equipment (Decontamination)
- 10 Medical Transport
- 11 Hospital Radiation Exclusion Area
- 12 Potassium Iodide (KI)
- 13A Protective Actions Early Phase
- 13B Protective Actions Intermediate Phase
- 14A Early Phase Dose Assessment Overview Non-RAD personnel
- 14B Early Phase Dose Assessment Overview–RAD personnel
- 15A Intermediate Phase Dose Assessment Overview Non-RAD personnel
- 15B Intermediate Phase Dose Assessment Overview–RAD personnel
- 16 IZRRAG Training
- 17 Basic: Plant

II-O-6 REV. 37

| Area | Example(s) | Target Audience | Modules |
|----------------------------------|---|--|---|
| Critical Facility Worker | Special Facility | Nursing Home, Hospitals, Jail, water treatment plants | 1, 2, 3, 4, 5, 6, 13 |
| Monitor / Decontamination | Emergency Workers and General Public | Fire Department, EMS, | 1, 2, 3, 4, 5, 6, 7, 9, 13 |
| Evacuee | Reception / Care | Red Cross, NGOs, Job & Family Services | 1 |
| Support | Center | Health Dept. | 1, 13 |
| Medical Services | Hospital | Radiology, ED, security, housekeeping | 1, 2, 3, 4, 5, 6, 7, 12, 13 |
| Med. Transport | EMS | EMS (Medical Transport cont. persons) | 1, 2, 3, 4, 5, 6, 7, 10, 13 |
| School Admin | Risk School | Administration | 1 |
| Transport in EPZ | Transportation | Transportation Staff | 1, 2, 3, 4, 5, 6, 13 |
| Communication | Initial Notification / 2 way | Amateur, Communicator, EOC, Dispatchers | 1 |
| Emergency Operation Center | | Executive. Operations, Public Information | 1, 14a |
| Support Organizations | Backup Route, TCP/ACP, EMS (normal transport), Support Personnel | Fire / Police Departments; State, County, Twp., City, Ambulance Co, Park Lands, Coast Guard, Div. of Watercraft, <u>CERT</u> | 1, 2, 3, 4, 5, 6, 13, |
| Risk Facilities | Requiring Notification | Head Start, Day Care, Adult Care, Housing Authorities, General Public interest groups | 1 |
| Field Assessment | Field Monitoring Teams Field Sampling Teams | County & State | 1, 2, 3, 4, 5, 6, 7, 8, 9, 11, 13, 14a, 14b |
| Auxiliary Organizations | | Host Schools | 1 |

Initial and refresher training courses will be counted in the same functional area. The material presented in the courses covers the same topic, but in different formats.

Utility sponsored Emergency Action Level (EAL) training will still be documented in the Annual Letter of Certification (ALC), but not included as a state functional training area.

All functional areas will meet ALC requirements to state 1) Scope and purpose, 2) Date(s) held, 3) Number of participants, 4) Agency/organizations represented, 5) Sponsor Organization

Auxiliary Organizations is a catch all category for those organizations which do not fit into the other functional areas.

II-O-7 REV. 37

RESPONSIBILITY FOR THE PLANNING EFFORT:

I. PURPOSE

The purpose of this section is to assure that responsibilities for plan development, review and distribution are properly established and implemented.

II. AUTHORITY

Chapter 5502.21 through 5502.51, ORC, and Governor's Executive Order of 1978.

III. RESPONSIBILITY

The Columbiana County Emergency Management Agency under direction from the County Commissioner's Office is charged with the coordination of all activities of the agencies associated with Emergency Management within the County.

IV. ORGANIZATION FOR EMERGENCY RESPONSE PLANNERS

- A. The Director of the Columbiana County Emergency Management Agency is the individual with the overall responsibility for coordinating radiological emergency response planning in the County.
- B. The Columbiana County Board of Commissioners will assign the County Emergency Management Agency Director to the position of Emergency Planning Coordinator as an additional duty. The Coordinator is, in turn, responsible for coordinating and updating emergency plans in conjunction with other response organizations.

V. PLAN UPDATE AND DISTRIBUTION

A. Update

- The Emergency Management Director will update the County Plan including maps in conjunction with the State and Utility Company operating plans, taking into account any changes identified through drills, exercises, and FEMA reviews. This shall be done as often as necessary, as but not less than once a year, and with State approval.
- 2. Once updated, changes will be furnished and verified to every holder based upon original and subsequent distribution. In the event there is no change during the annual review, a letter of certification to this effect will be furnished to every plan holder. Approved revised pages will be dated and marked to indicate clearly where changes have been made.
- 3. The County Resource Manual will be updated annually.
- 4. Revision bars or <u>italic and underline</u> will be used to mark changes, and a list of changes will be included with the plan revision.

II-P-1 REV. 37

- B. Distribution of the Radiological Emergency Plan is made to all public, private, and quasi-private entities having a response role. Distribution list is Enclosure 1. Electronic distribution includes reading receipts and request for acknowledgement.
- C. Radiological Emergency Response Plan will also be posted on Columbiana County Emergency Management website.

VI. TRAINING OF PLANNER PERSONNEL

The training of the Emergency Management Agency Director and response personnel will consist of conferences, lectures, seminars, formal in-house and on-the-job training. Personnel may also attend/take FEMA-sponsored planning training.

II-P-2 REV. 37

SECTION II – PART P

Enclosure 1 DISTRIBUTION LIST

1. The following agencies and jurisdictions are scheduled to receive the Columbiana County Radiological Emergency Response Plan for the Beaver Valley Power Station:

| AGENCY | Title | CD or E-copy | Paper |
|--|--|-----------------|-------|
| OHIO EMA | Ohio EMA Rad Branch Columbus | Х | |
| OTHO LIMA | BVPS Resident Radiological Analyst County | Х | Х |
| | Military Compart to Civil Authorities | | |
| OHIO NATIONAL GUARD | Military Support to Civil Authorities Columbus | Х | |
| OUIO DEDARTMENT OF AC | Director Columbus | V | |
| OHIO DEPARTMENT OF AG | Director Columbus | Х | |
| AMERICAN RED CROSS | Greater Columbus Community Disaster Program Manager | Х | |
| | Greater Akron Mahoning Valley Community Disaster Program Manager | Х | |
| | | | |
| OHIO EPA | Radiological Response Coordinator Columbus | Х | |
| OHIO EL A | NE District Field Team Leader (Twinsburg) | Х | |
| | | | |
| OHIO DEPARTMENT OF HEALTH | Rad Health Library Columbus | X | |
| OHIO STATE HIGHWAY PATROL | Field Operations Columbus | Х | |
| OHIO DEPARTMENT OF JOB & FAMILY SERVICES | Director Columbus | Х | |
| | | | |
| OHIO DEPARTMENT OF NATURAL RESOURCES | Director Columbus | Х | |
| OHIO STATE UNIVERSITY EXTENSION | Director Of Extension Columbus | Х | |
| PUBLIC UTILITIES COMMISSION OF OHIO | Nuclear Division Columbus | Х | |
| OHIO DEPARTMENT OF TRANSPORTATION | Emergency Coordinator Columbus | Х | |
| | OTTAWA COUNTY EMA | X | |

| AGENCY | Title | CD or E-copy | Paper |
|---|--------------------------|-----------------|-------|
| | LUCAS COUNTY EMA | X | |
| | ASHTABULA COUNTY EMA | X | |
| | GEAUGA COUNTY EMA | X | |
| Out Of STATE / Out Of County | LAKE COUNTY EMA | X | |
| AGENCIES | HANCOCK COUNTY OES | X | |
| | BEAVER COUNTY EMA | X | |
| | WEST VIRGINIA OES | X | |
| | PENNSYLVANIA EMA | X | |
| | | | |
| FEDERAL EMERGENCY MANAGEMENT AGENCY, REGION V | RAC | Х | |
| | | | |
| U.S. NUCLEAR REGULATORY | Incident Response Branch | Х | |
| COMMISSION | Division Of Licensing | Х | |
| | | | |
| U.S.D.A FARM Service Agency | State Executive Director | Х | |
| | | | |
| BEAVER VALLEY POWER STATION | Liaison | Х | |
| | | | |
| COUNTY GOVERNMENT | COMMISSIONERS OFFICE | | Х |
| COUNTY GOVERNIVIENT | SHERIFF DEPT. | | Х |
| | | | |
| FOC POSITIONS | OPERATIONS ROOM | | Х |
| EOC POSITIONS | EXEC ROOM | | 3 |

II-P-4 REV. 37

The following is an Index of agreement letters with multiple organizations and agencies in and around Columbiana County, Ohio.

The letters are written to ensure ample resources and a coordinated response for emergencies in Columbiana County.

Organizations and/or agencies may be called upon to provide assistance for all types of emergencies, which may include Weapons of Mass Destruction/Terrorism, Beaver Valley Power Station, Heritage Thermal WTI, and other natural or technological events or hazards.

The Letters of Agreement are compliant with REP Program Manual Criterion A.4 and have been submitted to the Federal Emergency Management Agency (FEMA) in the State of Ohio Annual Letter of Certification. Letters are reviewed annually and reissued every two years. If significant changes are made to the content of these Agreements, updates will be forwarded to FEMA.

A review of a specific Letter of Agreement is available upon request at the Columbiana County EOC office.

III-1 REV. 37

| Enclosure | Response Agency |
|------------------|--------------------------------|
| 1 | Private Fire Departments |
| 2 | Educational Facilities |
| 3 | Red Cross |
| 4 | County Agencies |
| 5 | Health Care Facilities |
| 6 | Private EMS |
| 7 | Hospital |
| 8 | Townships |
| 9 | Amateur Radio |
| 10 | Emergency Alert Radio Stations |
| 11 | Cities / Villages |
| 12 | State Agencies |
| 13 | Private Agencies |

III-2 REV. 37

Enclosure 1

FIRE DEPARTMENT LETTER OF AGREEMENT

Calcutta

Damascus

Franklin Township

Glenmoor

Guilford

Hanover

Highlandtown

Homeworth

Middleton Township

North Georgetown

Salineville

Wellsville

West Point

Winona

Enclosure 2

EDUCATIONAL FACILITIES LETTER OF AGREEMENT

Beaver Local Schools

Columbiana County Educational Service Cent

Columbiana County Board of Developmental Disabilities

Columbiana County Career & Technical Center

Columbiana School

Crestview Local

East Liverpool Christian

East Liverpool Public School

East Palestine City Schools

Kent State University Salem

E Liverpool

Leetonia Exempted Village Schools

Lisbon Public Schools

Salem Public Schools

Southern Local Schools

United Local Schools

Wellsville Public Schools

III-3 REV. 37

Enclosure 3

RED CROSS

American Red Cross

Enclosure 4

COUNTY AGENCIES

Buckeye Water District

Coroner's Office

Community Action Agency

County Airport

Dog Warden

Engineers Office

Health Dept.

Job and Family Services

Prosecuting Attorney

Mental Health and Recovery Bd.

Sheriff's Office

Soil and Water Conservation

Voluntary Organization Active in Disasters

Enclosure 5

HEALTH CARE FACILITIES

Blossom Nursing

Calcutta Health Care

Circle of Care

Continuing Health Care of Lisbon

Covington

Crossroads

Orchards of East Liverpool

Parkside

Salem West and North

Valley Oaks Care Center

III-4 REV. 37

Enclosure 6

PRIVATE EMS

Lifeteam EMS North Star

Enclosure 7

HOSPITAL

Salem

Trinity Health Care

Enclosure 8

TOWNSHIPS

St Clair

Liverpool

Middleton

Knox

Butler

Fairfield

Unity

Elkrun

Center

Hanover

West

Franklin

Wayne

Madison

Yellow Creek

Washington

Perry

III-5 REV. 37

Enclosure 9

AMATEUR RADIO

Lisbon Area Amateur Radio Assoc. East Palestine Amateur Radio Club

Enclosure 10

EMERGENCY ALERT RADIO SYSTEM

WMXY iHeart Radio Forever Media-WOHI

Enclosure 11

CITIES / VILLAGES

East Liverpool

Salem

East Palestine

New Waterford

Leetonia

Lisbon

Salineville

Wellsville

Summitville+

Enclosure 12

STATE AGENCIES

Ohio Highway Patrol

Enclosure 13

PRIVATE AGENCIES

Lake Tomahawk Beaver Valley Power Station Columbiana County Human Society

III-6 REV. 37

COLUMBIANA COUNTY AGENCY SUMMARY

- A. A summary of specific responsibilities for each county agency is provided for quick reference as to agency functions.
- B. The county, in developing an Emergency Plan for Response to Radiological incidents involving nuclear facilities, hereby assigns the following tasks and responsibilities to the County Department and agencies.

1. County Emergency Management Agency

- a. To coordinate emergency planning with county agencies to ensure an integrated effort.
- Ensure that a sufficient degree of preparatory training courses is available for radiological monitoring and decontamination procedures for offsite response organizations.
- c. Identify Reception Area and Care Centers in the jurisdiction and assist the ARC in preparing these centers for receiving evacuees.
- d. Determine that a sufficient number of shelter facilities are available.
- e. Make prior arrangements with the ARC, County School Boards, Job and Family Services, and Health Department for support of evacuees in the Care Centers.
- f. Assist local authorities in the evacuation of residents within the 5–10-mile radius of the plant.
- g. Distribute Emergency Public Information to residents in the 10-mile EPZ to ensure that an evacuation program is available for residents affected by an incident at BVPS.
- h. Work with state and local authorities to ensure a countywide emergency warning system.
- i. Assist local agencies in procuring supplies of new equipment needed.
- j. Determine availability of Care Centers.
- k. Ensure availability of information documents to local residents, transients, and summer residents.
- I. Maintain contact with BVPS representative.

2. Columbiana County Sheriff's Department

- a. Provide 24-hour operation to serve as notification point of contact by BVPS to receive warning related to radiological incidents.
- b. Provide the required notification and warning.
- c. Assist in rescue activities, if required.
- d. Staff traffic/Access Control Points.
- e. Provide security in evacuated areas.

IV-1 REV. 37

3. County Engineer

- a. Support the evacuation of residents of the affected areas of the county by providing barriers and signs for controlling access to affected areas.
- b. Furnish equipment and manpower, as available, to assist in emergency conditions.
- c. Coordinate with the County Sheriff on reentry control to affected areas.
- d. Make recommendations to the Sheriff pertaining to the use of roadways, routes, bridges, and service areas based upon assessment of trafficability, capacities and weather conditions.
- e. Assist County officials in evaluation of information received concerning the situation as it pertains to engineering problems.
- f. Provide input to Executive Group decisions.
- g. Familiar with protective measures to be observed while operating within the controlled area.

4. Ohio State University Extension/County Soil and Water Conservation

- a. To provide information to the agricultural community on:
 - 1) Immediate actions for the protection of livestock and crops.
 - 2) Possible agricultural problems, which may occur in the county to include animal feed availability and donor programs.
- Make recommendations consistent with State and Federal emergency preparedness planning and guidance to local authorities concerning the agricultural aspects of a radiological emergency.

5. County Job and Family Services

- a. Assist Red Cross in the operations of Care Centers.
- b. Plan for long-range assistance to disaster victims.
- c. Assist the Red Cross in providing shelter, clothing, and meals for evacuees.
- d. Assist the County Mental Health and Recovery Board in providing counseling services.
- e. Assist the General Health District in providing nursing services.
- f. Assist in finding housing for evacuees.
- g. Provide financial assistance.
- h. Operate from the County EOC, as required.

6. County Commissioners

- a. Serve as members of the Executive Group.
- b. Declare a "State of Emergency" for the county when local resources have been exhausted or upon declaration of a SAE.
- c. Manage all government activities.

IV-2 REV. 37

- d. Approve protective actions, if necessary.
- e. Provide for continuity of government.
- f. Authorize the issuance of all incident-related information.
- g. Establish curfews, policies, and other controls.
- h. Request necessary assistance from the State government.

7. City of East Liverpool

- a. Manage all city government activities.
- b. Evaluate curfews, policies, and other controls.
- c. Evaluate all emergency related data.
- d. Determine necessary assistance from county government.
- e. Monitor mobilization and deployment of appropriate service elements.
- f. Coordination of rescue activities.
- g. Provide traffic control for evacuating residents.
- h. Will assure that individuals and volunteers falling under City Operation Jurisdiction are:
 - 1) Familiar with hazards and risks of radiation exposure.
 - 2) Familiar with protective measures to be observed while operating within the controlled area.

8. General Health District

- a. The General Health District may be represented in the EOC.
- b. Provide health advisory to the general public on non-radiological measures of health, safety, and evacuation procedures.
- c. All information will be released by the County Public Information Officer.
- d. Perform sanitary surveys to determine adequate environments for health protection in the evacuation centers.
- e. Coordinate public health services with surrounding counties receiving evacuated persons if required.
- f. Will provide Potassium Iodine (KI) to Institutionalized Emergency Workers and the General Public.
- g. Will store, transport, and administer KI to the evacuees at Care Centers as needed.

9. Fire Department

The Fire Services/ESF-4 Officer will represent County Fire Departments at the County EOC. Tasks and responsibilities assigned to the Officer include:

- a. Notification of County Fire Departments of an incident at the BVPS.
- b. Relay of information to County Fire Departments.
- c. Contact point for County Fire Departments reporting personnel or equipment shortages.

IV-3 REV. 37

10. American Red Cross

- a. The Director or designee of the American Red Cross will report to the County EOC and will function as the Red Cross Representative.
- b. The Red Cross Representative will develop and maintain plans and procedures for the activation and operation of Care Centers.
- c. The Red Cross Representative will provide Care Center managers and sufficient support staff to operate the Care Centers.
- d. The Red Cross Representative will coordinate with the General Health District and Job and Family Services in the operation of Care Centers.

11. Educational Service Center

- a. The ESC Superintendent, or Alternate, will report to the County EOC and will function as the School Services Officer.
- The County School Services Officer will coordinate extensively with the East Liverpool City School Superintendent and the Beaver Local School Superintendent.
- c. The County School Services Officer will maintain a resource list of school buses available in the county and will coordinate the provision of school buses with the Transportation Officer should the evacuation of school students and/or the general public is required.

IV-4 REV. 37

| <u>Criteria</u> | <u>Description</u> | <u>Location</u> |
|-----------------|--|---|
| A.1.i | A description of all Federal, state, local, tribal, and private-sector organizations comprising the overall offsite response; and | Section II Part A II-IV |
| A.1.ii | A list of all principal and supporting organizations. | Section II Part A Enc. 1 |
| A.1.a. i | A description of each organization's operational role in an emergency and their relationship to the overall response effort. | Section II Part A II-IV |
| A.1.b. i | An illustration of each organization and its relationship to the total emergency response effort. ¹ ¹ For a sample Incident Command System organization chart, see ICS Form 207, Organizational Chart. | Section II Part A Enc. 1&2 |
| A.1.c. i | The individual, by title/position, in charge of the emergency response; and | Section I E.3.b |
| A.1.c. ii | The individual, by title/position, coordinating response activities under the authority of the individual in charge. | Section I E.2.d |
| A.2.i | The legal authority to assign lead responsibility for emergency preparedness to a particular agency; | Section I F |
| A.2.ii | The legal authority to delegate responsibility and authority for preparedness and response; and | Section I E.2.d Section I F.4 |
| A.2.iii | The legal authority to declare a "state of emergency" (or "state of disaster emergency") and what special powers may ensue. | Section I F.3-4 Section II Part A F.1.b |
| A.3.i | Identification of key individuals, by title/position, with emergency response roles; | Section II Part II-IV SOG 1 III A-T |
| A.3.ii | A description of the identified key individuals' assigned functions by functional areas; and | Section II Part H II.B Section II Part A Enc. 1 |
| A.3.iii | A visual representation of individuals' assigned functions by functional area. | Section II Part A Enc. 1 |
| A.4.i | A list of support organizations and the type of assistance, including capabilities and resources they will provide; | Section II Part A II-IV Section II Part A Enc. 1 |
| A.4.ii | (Or reference) Applicable written agreements between the licensee and ORO, including arrangements for NPP site access, if appropriate; | Section III Enc. 1-13 |
| A.4.iii | Written agreements annotate the services to be provided through the agreement and how those services will be activated; | Section III |
| A.4.iv | Written agreements by reference or in a suitable appendix; and | Section III Enc. 1-13 |
| A.4.v | A statement that written agreements are reviewed annually to verify their validity, including developing new written agreements, and updating signatories as necessary. | Section III |

V-1 REV. 37

| A.5.i | The individual(s), by title/position, responsible for ensuring continuity of resources in support of 24-hour operations; | Section II Part A II.A.1.a County Resource Manual |
|-----------|--|--|
| A.5.ii | A reference to a roster that identifies at least two shifts of key staff, by title/position; | Section II Part A II.A.1.a County Resource Manual |
| A.5.iii | The individual(s), by title/position, responsible for maintaining the roster, how it will be maintained, and where the roster is located; and | Section II Part A II.A.1.a County Resource Manual |
| A.5.iv | The shift period and provisions for outgoing staff to brief the incoming staff on the status of the emergency and response activities occurring. | Section II Part H II.B.4.a Section II Part A II.A.1.a County Resource Manual |
| C.1.i | Whether an ORO liaison(s) will be provided to the licensee's emergency operations facility (EOF), and if so, the individual(s), by title/position, that would be dispatched; | Section II Part C V Primarily a State Function |
| C.1.ii | The emergency response support role the liaison(s) will be fulfilling while at EOF; and | Section II Part C V Primarily a State Function |
| C.1.iii | The resources, if any, the OROs will provide to the licensee's EOF. | Section II Part C V Primarily a State Function |
| C.2 | Provisions made for additional emergency response support and resources are described and include the following: | Section II Part C II |
| C.2.a. i | The individual(s), by title/position, authorized to request emergency response support and resources. | Section II Part C II & IV |
| C.2.b. i | A process for identifying potential shortfalls in capabilities and resources; | Section II Part C IV |
| C.2.b. ii | The organization(s) from which emergency response support and/or resources may be requested; | Section II Part C IV |
| C.2.b.iii | Circumstances under which the emergency response support and/or resources would be needed; | Section II Part C IV |
| C.2.b. iv | The process for requesting needed emergency response support and/or resources; | Section II Part C IV |
| C.2.b. v | Categories of capabilities and/or resources expected to be provided; | Section II Part C II & III |
| C.2.b.vi | The amount of time expected for emergency response support and/or resources to be available once requested; and | Section II Part C III |
| C.2.b.vii | How incoming emergency response support and/or resources will integrate with response efforts. | Section II Part A I |
| C.2.c. i | Provisions to allow ORO organizations, including mutual aid/supplemental support and resources, access to the NPP; | NA – Licensee not in County jurisdiction |

V-2 REV. 37

| C.2.c. ii | Identification of means for granting access to personnel from each organization who are authorized site access resources; and | NA – Licensee not in County jurisdiction |
|-----------|---|---|
| C.2.c.iii | Provisions for coordination between in-bound response resources and evacuation efforts. | NA – Licensee not in County jurisdiction |
| C.2.d. i | A list of external organizations that have agreed to provide requested emergency response support to the NPP, as well as the type of support they will provide. | NA – Licensee not in County jurisdiction |
| C.3.i | Identification of principal organizations; | Section II Part A Enc. 1 |
| C.3.ii | Roles and responsibilities of principal organizations based on their authorities; | Section II Part A |
| C.3.iii | A description of how coordination and integration between principal organizations will occur; and | Section II Part A II.A.1-4 Multiple SOGs |
| C.3.iv | Whether a representative(s) from another organization will be provided to ORO operational centers (e.g., a county emergency operations center [EOC]) to act as a liaison(s), and if so, identification of the individual(s), by title/position, that would be dispatched. | Section II Part H II.4.I SOG 1 Section IV. T |
| C.4.i | The laboratories qualified to analyze samples of potentially contaminated materials; | NA – State Responsibility |
| C.4.ii | A description of the radiochemical and analytical capabilities of each laboratory; | NA – State Responsibility |
| C.4.iii | The laboratories' locations and expected availability of each laboratory to provide services; and | NA – State Responsibility |
| C.4.iv | The number of samples the laboratories would be able to process in a given period. | NA – State Responsibility |
| D.1.b. i | Reference the standard ECLs; | Section I E.3.e Section II Part D II.A-D |
| D.1.b. ii | Acknowledgment that the ECL system will form the basis for determining the level of response to an incident that will be coordinated with the licensee; and | Section I E.3.e Section II Part D II.A-D |
| D.1.b.iii | Agreement on the initial ECL scheme and an annual review of the scheme. | Section I E.3.e |
| D.4.i | The minimum emergency response measures to be taken to protect the public at each ECL, given the offsite conditions at the time of the emergency. | Section I E.3.e Section II Part D IV Table |
| E.1.i | The agreed upon process for direct and prompt notification to both response organizations and the designated offsite 24-hour warning point; | Section I E.1.a Section I E.2.c Section I E.2.b |
| E.1.ii | A statement that the agreed upon notification process is aligned with the emergency classification and action level scheme as described in D.1.b; | Section II Part E I |
| E.1.iii | The process for when the initial notification originates from an entity other than the licensee; and | Section II Part E I |

V-3 REV. 37

| E.1.iv | The agreed upon process for disseminating subsequent notifications from the licensee and/or ORO to other offsite organizations. | Section II Part E III.D |
|-------------|--|---|
| E.1.a. i | Method for verifying the initial notification from the licensee to the 24-hour warning point, if applicable; | Section II Part E II. B |
| E.1.a. ii | Provisions for notifying all appropriate response organizations, including specific notifications made at each ECL; | Section II Part E III.D SOG 1 Annex 2 V. B |
| E.1.a.iii | The individual(s), by title/position, responsible for notifying emergency response personnel within their organization; and | Section I Part E 1. a |
| E.1.a. iv | Individual(s), by title/position, responsible for disseminating subsequent notifications. | Section II Part E III.D |
| E.2.i | A statement that the ANS is capable of meeting the 15-minute design objective; | Section II Part E IV. B |
| E.2.ii | A description of the physical means of alert and notification, including the system(s) used to alert and notify the general public, persons with disabilities and access/functional needs, and exception areas (if applicable), and their respective point(s) of activation; | Section II Part E IV SOG 1 Annex 4 SOG 5 V Section II Part N III.A.3 |
| E.2.iii | A description of the administrative means of alert and notification, including (:) | Section II Part E II-IV |
| E.2.iii (a) | Title of the organizations or individuals responsible for: (1) making the decision to activate the ANS and (2) activating the system; and | Section II Part E IV.H |
| E.2.iii (b) | ANS activation procedures and associated time needed to implement these procedures. | SOG 1 Annex 4 SOG 3a |
| E.2.iv | List of broadcast stations and/or other systems (e.g., Integrated Public Alert and Warning System [IPAWS], National Weather Service (NWS), tone alert radios, route alerting) used to provide emergency instructions to the public; | Section II Part E IV.F & G Section III Encl. 10 SOG 1 Annex 4 SOG 3a |
| E.2.v | Describe the broadcast stations or systems' capability to participate in the public notification process; | Section II Part E IV.B&C |
| E.2.vi | If broadcast stations are used to activate the system, a description of individual responsibilities from each broadcast station and system, and documentation agreed upon commitments (e.g., MOUs and/or LOAs) to honor their responsibilities in a radiological incident; | Section II Part E IV.B Section III Enc. 10 - LOA |
| E.2.vii | Identification of the broadcast station and system points of contact, by title/position, who are accessible 24 hours a day, 7 days a week and identification of an alternate station if the selected station does not have backup power supply: | Section II Part E IV.B&C |

V-4 REV. 37

| E.2.viii | Provisions for special news broadcasts to disseminate supplemental information to the emergency alert system (EAS) message; and | Section II Part E VI. E |
|-----------|--|--|
| E.2.ix | The interval for broadcasting official information statements. | Section II Part E IV.A-D Section II Part E Enc. 4 |
| E.3.i | Initial notification templates to capture the ECL, whether a release is taking place, any populations and areas that may potentially be affected, and whether protective measures may be necessary; and | Section II Part E Enc 1 |
| E.3.ii | Provisions as to what information is to be included in follow-up notifications from the NPP to offsite authorities. | Section II Part E Enc 2 |
| E.4.i | EAS message templates that would be modified as necessary and sent to the EAS station(s) for broadcast; | Section II Part E Enc 4 |
| E.4.ii | The process for selecting, modifying, approving, and releasing EAS messages; | Section II Part E IV.D SOG 1 Annex 4 |
| E.4.iii | The methodology for EAS message rebroadcast, along with the frequency (how many times and at what interval, such as every 15 minutes); | Section II Part E IV.A-D Section II Part E Enc. 4 |
| E.4.iv | Provisions for follow-up messages; and | Section II Part E IV.A-D |
| E.4.v | Provisions for foreign language translations of EAS messages and special news broadcasts, if required. | Section II Part E VI.E Note |
| E.5.i | A description of how supplemental information is provided periodically to inform the public throughout an incident; | Section II Part E VI. E |
| E.5.ii | A description of supplemental topics/messages that may be disseminated; and | Section II Part E VI. E |
| E.5.iii | A description of the method for disseminating supplemental information. | Section II Part E VI. E |
| F.1 | Each principal response organization establishes redundant means of communication and addresses the following responses: | See F.1.a, F.1.b, and F.1.c |
| F.1.a. i | A description of the system used to ensure continuous availability to receive and transmit notifications; and | Section II Part E III.D Section II Part F III & IV Section II Part F IV Enc. 1&2 |
| F.1.a. ii | A description of the equipment used for notifying and communicating with the organization's personnel and other response organizations. The equipment described must include at least two independent communication links. | Section II Part F II - IV |
| F.1.b. i | Provisions for a minimum of two independent communication methods between all applicable organizations requiring communications within the plume and ingestion exposure pathway EPZs; and | Section II Part F III and VI |
| F.1.b. ii | Organizational titles and alternates for both ends of the communication links. | Section II Part F XI. E |

V-5 REV. 37

| F.1.c. i | A general description of how emergency personnel are alerted and activated; and | Section II Part E II & III SOG 1 Annex 1 IV & V |
|-----------|--|--|
| F.1.c. ii | Lists of names and contact information of emergency personnel to alert or activate based on the ECL. | SOG 1 Annex 1 IV County Resource Manual |
| F.2.i | A description of at least two independent communication methods among the fixed and mobile medical support facilities, applicable EOCs, and the licensee. | Section II Part F XII |
| F.3.i | A description of the test method and periodicity (e.g., monthly, quarterly or annually) for each communication system used for the functions identified in evaluation criteria E.2, F.1, and F.2. | Section II Part F IX Section II Part F II.C.2 Section II Part N III.A Section II Part N Enc. 3 |
| G.1.i | A description of public information material(s) (e.g., brochure, utility bill inserts, current technology used for disseminating public information) distributed annually to the general public within the plume exposure pathway EPZ, including the dissemination method(s) used to reach all residences; | Section II Part G VI.C Section II Part G Enc. 1 & 2 |
| G.1.ii | Provisions for identifying individuals who need evacuation assistance and how personally identifiable information (PII) will be protected; | Section II Part G VI.C |
| G.1.iii | A description of public information material(s) (e.g., visitor brochure) targeted to transient populations, including dissemination method(s); | Section II Part G Enc. 2 |
| G.1.iv | Provisions for providing accessible public information for those with access and functional needs within the plume exposure pathway EPZ; and | Section II Part G VI.B & C |
| G.1.v | Mechanisms for translating public information for non- English speaking populations within plume exposure pathway EPZ. | Section II Part G VI.J |
| G.2.i | The physical location(s) for briefing and interacting with the media; | Section II Part G IV.B & C Section II Part G III.B |
| G.2.ii | A physical description of the media briefing facility(ies); | Section II Part G IV.B & C |
| G.2.iii | A description of the organization's ability to answer media telephone inquiries; and | Section II Part G VI.D SOG 2 III.A.3 SOG 2 IV.C.3 SOG 2 VI |
| G.2.iv | The mechanism for coordination between the team of personnel designated to answer media calls and the organization's spokesperson(s)/Public Information Officer(s) (PIO(s)), as well as POCs located at other facilities supporting the Joint Information Center (JIC). | Section II Part G VI.D SOG 2 III.A.3 SOG 2 III.B SOG 2 IV.C.3 SOG 2 VI |

V-6 REV. 37

| G.3.i | Identification of the individual(s), by title/position, to serve as news media point(s) of contact and spokesperson(s)/ PIO(s) at designated media briefing location(s); | Section II Part G II |
|----------|---|--|
| G.3.ii | If operating remotely from the EOC, a description of how the exchange of information between the EOC and other media briefing location(s) will be coordinated; | Section II Part G III.C Section II Part G IV.A Section II Part G V |
| G.3.iii | The process for identified individual(s) to obtain, verify, and coordinate approval in advance of disseminating information to the public and/or media; and | Section II Part G V SOG 2 V.A.2.c |
| G.3.iv | Procedures for control and authorization of releasing sensitive information. | Section II Part G V Section II Part G IV.C.2. b |
| G.3.a. i | Provisions for the timely exchange, discussion, and coordination of information among all designated spokespersons/PIOs, including those at different locations. | Section II Part G I Section II Part G III.A-D SOG 2 III, IV & V |
| G.4.i | A description of the capability to effectively receive and manage numerous, simultaneous responses to public inquiries, and address inaccurate information; | Section II Part G VI. D |
| G.4.ii | The method(s) for publicizing all the available communication channels, including dedicated telephone number(s) and other platforms, for public inquiries; | Section II Part G VI.D SOG 2 III.A.3 Section II Part E Enc. 4 |
| G.4.iii | Provisions for monitoring public inquiries and media messaging to identify incomplete, inaccurate, or ambiguous information related to the emergency in the public domain; and | Section II Part G VI. D |
| G.4.iv | If an ORO sends a delegate or relies on another organization to answer public inquiries, identify which organization provides or coordinates the public inquiries and the method for contacting that organization. | Section II Part G VI. D |
| G.5.i | Provisions for an annual media briefing or other information exchange means to acquaint news media with emergency plans, the media's role during an incident response, and other radiological incident response topics; | Section II Part G VI. I |
| G.5.ii | A description of each informational item provided in the media kits; and | Section II Part G VI. I |
| G.5.iii | Means of distributing media kits. | Section II Part G VI. I |
| H.6.i | A description of, or reference to, the location and layout of the EOC; | Section II Part H II Enc. 2 |
| H.6.ii | The organization and official, by title/position, responsible for maintaining the operational readiness of the EOC; | Section II Part A II.A.1.a Section II Part H II.B.1. b |
| H.6.iii | A list of facility equipment necessary to support EOC operations; | Section II Part H II Enc. 6 |
| H.6.iv | Access control details into the facility; | Section II Part H II.B.1.c |
| H.6.v | Backup power capability to the facility, if available; and | Section II Part H II Enc. 6 B.7 |

V-7 REV. 37

| H.6.vi | A description of, or reference to, the location and layout of the alternate EOC, if applicable. | Section II Part H II.B Section II Part H II Enc. 6 |
|------------|--|---|
| H.9.i | A description of radiological monitoring equipment, by type and amount, that is located at or stored near the NPP, or will be brought in by the ORO; and | Section II Part H III Section II Part H Enc. 3 |
| H.9.ii | A list of fixed radiological monitoring stations near the NPP. | Section II Part H III.C NA for County |
| H.11.i | Quantities of instruments, equipment, and supplies necessary to ensure that procedures in the plan can be performed; and | Section II Part H III.A & B |
| H.11.ii | Backup emergency equipment and supply reserves/replacements. | Section II Part H III.B Section II Part H Enc. 3 |
| H.11.a. i | The organization(s) responsible for testing and maintenance of all emergency equipment. | Section II Part H III.B |
| H.11.b. i | Specifics for maintaining and conducting calibration and operational checks of emergency equipment; | Section II Part H III.B |
| H.11.b. ii | Tests to be performed on each type of equipment and who will complete those tests; and | Section II Part H III.B |
| H.11.b.iii | Documentation methods for all testing and maintenance procedures performed. | Calibration records retained at State Calibration Lab Section II Part H III.B |
| H.12.i | The number and contents of emergency kits by location and general category; and | Section II Part H III Enc. 3 |
| H.12.ii | The quantity of each item per kit. | Section II Part H III Enc. 3 |
| H.13.i | Organization(s) responsible for assessing radiological data; | Section II Part A III.A.1 Section II Part A III.C Section II Part A III.D |
| H.13.ii | The location(s) for the receipt and analysis for compiling and analyzing all field monitoring data, including the means used by FMTs to relay information to the identified location(s); and | NA – State Function |
| H.13.iii | The coordination and analysis of sample media, including procedures for transporting samples and transferring the data from the laboratory to the identified location(s). | NA – State Function |
| I.2.i | Methods and locations for sampling drinking water; and | NA – State Function |
| I.2.ii | Supporting laboratory procedures that demonstrate the capability to detect radioisotopes at derived response levels (DRLs) for the most sensitive population. | NA - State Function |
| l.5.i | The organizations responsible for FMT activities; and | Section II Part A III.A.1 Section II Part H II.A.2 Section II Part I |
| I.5.ii | The capabilities and resources of FMTs. | NA – State Function |
| I.6.i | The process for activating and notifying FMTs; | NA – State Function |
| | · | I. |

V-8 REV. 37

| I.6.ii | The composition of FMTs (e.g., organizations involved, number of teams [two or more], number of members on each team); | NA – State Function |
|----------|---|--|
| I.6.iii | Means of transportation available for FMTs (e.g., four-wheel drive vehicles); | NA – State Function |
| I.6.iv | Estimated deployment times to reach monitoring or sampling locations, if applicable; | NA – State Function |
| I.6.v | Staging area location(s) that may be used as initial deployment points for FMTs; | Section II Part H II.A.1 State Function |
| I.6.vi | The individual, by title/position, responsible for directing FMTs to proper locations for monitoring and air sampling; | NA – State Function |
| I.6.vii | The process for obtaining centerline and plume-edge measurements; | NA – State Function |
| I.6.viii | Monitoring, sampling, and communications equipment used by FMTs; | NA – State Function |
| I.6.ix | Procedures for field monitoring, sample collection, and field sample analysis and the calculations to be used to characterize the plume, specifically those used to determine radioiodine concentrations; | NA – State Function |
| l.6.x | The laboratories designated to analyze specific samples (specific radioisotopes), including associated estimated delivery and analysis times, transportation and temporary storage arrangements, and procedures for chain-of-custody records; and | NA – State Function |
| I.6.xi | Requirements for FMT members' radiological exposure control. | NA – State Function |
| I.7.i | The capability to collect air samples within the plume exposure pathway EPZ and perform analysis that will detect radioiodine concentrations as low as 10-7µCi/cc under field conditions; | Section II Part I NA – State Function |
| 1.7.ii | The process used for collecting air samples, including location of sampling points, timing of sample collection, and techniques used to collect and count; and | NA – State Function |
| I.8.i | A description of personnel and equipment that will be involved in dose assessment; | Section II Part I III.B.3 & 4 State Function |
| I.8.ii | A description of dose assessment computer software, including documentation and data input procedures, that will be used; | NA – State Function |
| I.8.iii | Alternate calculation methods that may be used (e.g., hand calculations); | NA – State Function |
| I.8.iv | Information/variables to run the model, including proper units of measure; | NA – State/Licensee Function |
| I.8.v | Means for obtaining initial information (e.g., from licensee monitors or inventory estimates); | NA – State/Licensee Function |

V-9 REV. 37

| .8.vii Procedures for comparing dose results with those of other organizations that perform dose assessments. | Section II Part I III.B.3 & 4 |
|--|--|
| | State Function |
| Planned use of outside resources, to locate and track the plume, including taking measurements and collecting air samples from or near the plume's peak concentration, if applicable. | NA – State Function |
| Methods of integrating monitoring and analytical augmentation and support from other state, licensee, educational and research facilities, government and private organizations; and | NA – State Function |
| Procedures and responsibilities for integrating Federal agency monitoring, analysis, and data management support. | NA – State Function |
| A description of assistance provided to licensees during an onsite evacuation or a statement that no assistance is required; | Section II Part J III.K NA not a Columbiana County Function |
| J.2.ii The offsite location where onsite individuals will be transported; | Section II Part J III.K NA not a Columbiana County Function |
| J.2.iii Alternative offsite location(s) and evacuation route(s) for use during inclement weather, when there is high traffic density, and/or during potential radiological conditions; and | Section II Part J III.K NA not a Columbiana County Function |
| J.2.iv Provisions for coordinating arrangements with other OROs to expedite evacuation of onsite personnel. | Section II Part J III.K NA not a Columbiana County Function |
| The rationales used to make initial and subsequent PARs; | Section II Part J Enc. 7 A |
| The basis and methodology used in developing PARs, including references to applicable Federal guidance; and | Section II Part J Enc. 7 |
| The basis and methodology used in developing PARs involving radioprotective drugs, including references to applicable Federal guidance. | Section II Part J Enc. 7 A Section II Part J Enc. 7 E.2 Section II Part J Enc. 7 G |
| A site-specific protective action strategy or decision-making process that is coordinated between the licensee and OROs; | Section II Part J II & III Section II Part J Enc. 7 |
| References to current Federal guidance and methodologies used in developing the protective action strategy or decision-making process; and | Section II Part J II & III Section II Part J Enc. 7 |
| Specific information from the evacuation time estimate (ETE) study used to develop protective action strategies. | Section II Part J III.E Section II Part J III.S |
| J.8.i The latest ETE information to plan for an evacuation. | Section II Part J III.S |

V-10 REV. 37

| J.8.b. i | A reference or summary of the latest ETE analysis used for evacuation planning; | Section II Part J III.S |
|------------|--|--|
| J.8.b. ii | Time estimates for evacuation of various sectors or evacuation areas; | Section II Part J III.S |
| J.8.b.iii | Time estimates for movement of populations in specific areas, particularly for individuals with access and functional needs; | Section II Part J III.Q Section II Part J Enc. 13 & 14 |
| J.8.b. iv | Evacuation routes and traffic capacities of evacuation routes; and | Section II Part J Enc. 1 |
| J.8.b. v | Potential use of alternate evacuation routes. | Section II Part J III.U |
| J.9.i | Process for communicating PARs to designated OROs responsible for making PADs. | Section II Part J III.B.5 Section II Part E III.A&D |
| J.10.i | Clear and legible maps, charts, and other pertinent plume exposure pathway EPZ information necessary to support emergency response. | Section II Part J Enc. 1-3,5 |
| J.10.a. i | Clear, legible maps of all evacuation routes, evacuation areas, reception/relocation centers in host jurisdictions, and shelter areas/congregate care centers. | Section II Part J Enc. 1-3 |
| J.10.b. i | Clear, legible maps, charts, or other information showing population distribution around the NPP site by evacuation areas. | Section II Part J Enc. 5 |
| J.11.i | The process for considering PARs provided; | Section II Part J III.B Section II Part J Enc. 7 |
| J.11.ii | Procedures for making PADs and the rationale for initial and subsequent PADs; | Section II Part J III SOG 1 Annex 3 |
| J.11.iii | Procedures for implementing protective actions based upon PAGs that are consistent with EPA recommendations; and | Section II Part J Enc. 7 SOG 1 Annex 3 |
| J.11.iv | The process to ensure coordination of PADs with all appropriate jurisdictions. | Section II Part J II SOG Annex 3 III.C Section II Part F III.A |
| J.11.a. i | The means to protect those with impaired mobility because of institutionalization or other confinement (e.g., children in schools or licensed day cares and persons in nursing homes, hospitals, and correctional facilities); | Section II Part J III.F SOG 5 IV.A.2-5 |
| J.11.a. ii | Methods for determining the number and location, by evacuation area, of residents, in the plume exposure pathway EPZ who may need assistance, including the type of assistance required; | Section II Part G VI.C SOG 5 IV.A.4 SOG 5 IV.B.2&3 |
| J.11.a.iii | The means for notifying residents needing assistance; | Section II Part E IV SOG 5 IV.B.2.b SOG 5 IV.B.3.c |
| | | |

V-11 REV. 37

| J.11.a. iv | Reference lists of documented individuals requiring assistance in an evacuation of the plume exposure pathway EPZ and process for keeping the list(s) up to date; | Section II Part A II.H.1.c Section II Part G VI.C | |
|------------|--|---|--|
| J.11.a. v | Process for evacuating identified residents and for sheltering those who cannot be moved; and | Section II Part J IV.A.4 Section II Part J IV.B.3-6 | |
| J.11.a.vi | Transportation needs or resources for these groups, including types and quantities of vehicles. | Section II Part J Enc. 14 & 15 | |
| J.11.b. i | The individual(s), by title/position, with the authority to make decisions regarding the use of radioprotective drugs during an emergency; | Section II Part A III.C | |
| J.11.b. ii | The criteria and decision-making processes for recommending the use of radioprotective drugs; | NA – State Function SOG 1 V.B.4.i | |
| J.11.b.iii | Groups who may be advised to take radioprotective drugs; | Section II Part J Enc. 7 E.2 Section II Part J Enc. 7 G Section II Part J Enc. 19 | |
| J.11.b. iv | A description of the adequate supply of radioprotective drugs for each individual in the plume exposure pathway EPZ, including quantities, storage locations, and means of distribution; | Section II Part J Enc. 19 Section II Part K II.A | |
| J.11.b. v | A description of the adequate maintenance, shelf-life extensions, and timely replacement of radioprotective drugs; and | Section II Part J III.G Section II Part A III.C | |
| J.11.b.vi | Means for communicating a recommendation to take radioprotective drugs to emergency workers, institutionalized persons, and (if included as an option in the plans/procedures) the general public. | Section II Part E Enc. 4 Section II Part F VII & XI SOG 10 V.B.4.b | |
| J.11.c. i | A statement identifying which version of the ETE study the evacuation plan and procedures are based on; | Section II Part J III.N-O, S | |
| J.11.c. ii | Means for controlling traffic to assure a safe and efficient evacuation; and | Section II Part J IV.E Section II Part J Enc. 16 | |
| J.11.c.iii | The resources and equipment necessary to control traffic control. | Section II Part J Enc. 15&16 SOG 4 IV.F.2 SOG 6 III.E | |
| J.11.d. i | Locations of all reception centers and host schools for evacuees and students by name and address; | Section II Part J Enc. 1 & 2 | |
| J.11.d. ii | Organizations responsible for managing reception centers and staffing requirements for each center; | Section II Part A II.I.2 | |
| J.11.d.iii | Provisions and arrangements for the radiological monitoring of evacuees, service animals, pets, and evacuee vehicles; | Section II Part J IV.B.8 Section II Part J IV.B.10 Section II Part K V. F | |
| J.11.d. iv | Arrangements for managing students at reception centers and/or host schools; | Section II Part C.III.D SOG 7, 24-25, 27-30 | |

V-12 REV. 37

| J.11.d. v | Identified hospitals, correctional facilities, and nursing homes that will receive evacuees; and | Section II Part J Enc. 14 | |
|------------|---|---|--|
| J.11.d.vi | Arrangements for congregate care based on historical need. | Section II Part J IV.B.7 | |
| J.11.e. i | Means for initial and ongoing control of access to evacuated areas; | Section II Part J IV.E SOG 4, 4a, & 4b | |
| J.11.e. ii | Organization(s) responsible for providing access control and staffing TCPs and ACPs; | Section II Part J IV.E Section II Part A II.B.1.d Section II Part A III.A.2 | |
| J.11.e.iii | Maps identifying pre-selected TCPs/ACPs (may be incorporated by reference); | Section II Part J Enc. 12 & 16 | |
| J.11.e. iv | Equipment and resources needed (e.g., cones or barricades); | Section II Part A II.C SOG 4a Att 20 | |
| J.11.e. v | Procedures and responsibilities for controlling ingress and egress to other areas affected by an incident; and | Section II Part J III.J SOG 4 IV.a.3&4 | |
| J.11.e.vi | Procedures for providing TCP/ACP staff with the status of emergency response activities. | Section II Part A II.B.1.g.3 SOG 4b I.4, II.2, & III.3 | |
| J.11.f. i | Resources available (e.g., personnel and equipment) to clear impediments to use of evacuation routes and emergency response in areas affected by incidents; | Section II Part J IV.E SOG 4 V.2.e SOG 6 III.5 | |
| J.11.f. ii | The potential need to use alternate routes because of traffic impediments, including procedures for implementing alternate evacuation routes; and | Section II Part J IV.E SOG 4 V.2.e | |
| J.11.f.iii | The individual(s), by title/position, responsible for directing resources and rerouting traffic. | Section II Part J IV.E SOG 4 V.2.e | |
| J.11.g. i | Precautionary protective actions that may be taken; | SOG 1 Annex 3 V.B.2.f SOG 1 Annex 3 V.B.3.c & d | |
| J.11.g. ii | The ECLs at which a precautionary protective action may be taken; and | SOG 1 Annex 3 V.B.2.f SOG 1 Annex 3 V.B.3.c & d | |
| J.11.g.iii | Methods used to implement precautionary protective actions. | SOG 7 V SOG 24-25 & 27-30 | |
| J.12.i | The organization and individual(s), by title/position, with the authority to make decisions in the ingestion exposure pathway EPZ; | Section II Part J IV.G State Function | |
| J.12.ii | Planned ingestion protective actions and the rationale for the selection of actions; | NA - State Function | |
| J.12.iii | The methodology used to designate the areas of concern where monitoring and sampling will be implemented; | NA - State Function SOG 21 Appendix J | |
| J.12.iv | The methodology for collecting agricultural samples, including identifying field team members, providing necessary supplies, names and addresses of points of contact to obtain permission to collect samples, and chain of custody procedures; | NA - State Function | |

V-13 REV. 37

| J.12.v | The analytical laboratory capability to analyze various samples and the procedure for reporting analytical results to the appropriate organization; | NA - State Function | |
|-----------|--|--|--|
| J.12.vi | The location and means of obtaining up-to-date information on licensed agribusiness facilities within the ingestion exposure pathway EPZ | NA - State Function SOG 21 Appendix J | |
| J.12.vii | The ability to obtain information on facilities outside the ingestion exposure pathway EPZ at risk for receiving potentially contaminated products, including names and telephone numbers for points of contact; | NA - State Function | |
| J.12.viii | The location and means of obtaining up-to-date information on land use (i.e., which crops are being grown in which areas), including the status of harvesting; | NA - State Function SOG 21 Appendix J | |
| J.12.ix | The DILs that would warrant implementation of protective actions and the rationale and assumptions used to develop the DILs; | NA - State Function | |
| J.12.x | The availability of suitable maps, including GIS maps, for recording various data; and | NA - State Function | |
| J.12.xi | The means by which the agribusiness will be notified of a PAD that would affect the ability to sell or move foodstuffs or agricultural products. | NA - State Function | |
| J.13.i | The radiological capabilities to monitor evacuees, service animals, vehicles, and possessions; | Section II Part J IV.B.8 & 10 SOG 3b | |
| J.13.ii | Decontamination procedures, including the triggers/action levels that indicate the need for decontamination activities and procedures for medical attention referral; | Section II Part K IV.G Section II Part K Enc. 6 V SOG 3b | |
| J.13.iii | Contamination control measures, such as safety requirements, decontamination site layout, and decontamination protocol; | Section II Part K II.E Section II Part K V.C,D,& H Section II Part K III.A&G SOG 3b | |
| J.13.iv | The physical layout of the area, with diagrams that show the flow and layout of operations, including a description of the means for separating contaminated, uncontaminated, and unscreened individuals, vehicles, service animals, and pets; and | SOG 3b Att 7 Section II Part K Enc. 6 III Section II Part K Enc. 6 VII | |
| J.13.v | The processes for registering evacuees, service animals, and pets in host/support jurisdictions, including documentation of monitoring for referral to temporary care facilities. | Section II Part K Enc. 3 & 4 Section II Part A II.M.1.e SOG 3b V.B.4. f.6 | |
| J.14.i | General plans for the removal or continued exclusion of individuals from restricted areas; and | Section II Part M III.A SOG 21 II - Relocation | |
| J.14.ii | Relocation plans are developed when the decision for removal or continued exclusion of individuals from restricted areas. | Section II Part M III.A SOG 21 III.B | |

V-14 REV. 37

| J.14.a. i | Organization(s) with the responsibility for making decisions on relocation; | Section II Part M II.C & E SOG 21 I | |
|------------|--|---|--|
| J.14.a. ii | The rationale used to determine areas for relocation; and | Section II Part M III.A SOG 21 III.A | |
| J.14.a.iii | The process for notifying individuals who are being relocated. | Section II Part E IV SOG 21 III.B | |
| J.14.b. i | The process used to identify areas where the projected first-year dose will exceed the 2-rem relocation PAG; and | NA – State Function | |
| J.14.b. ii | The process for identifying the need for buffer zones, as well as their establishment when warranted. | Section II Part M III.A SOG 21 III.A | |
| J.14.c. i | Priorities for relocation; and | Section II Part M III.A SOG 21 III.B | |
| J.14.c. ii | Designation of intervals to continually assess projected doses from the relocation areas. | NA – State Function | |
| J.14.d. i | Establishment of access control/check points around the relocation area; | Section II Part M III.A SOG 21 III.A SOG 21 Appendix B | |
| J.14.d. ii | Processes for identifying those who are authorized to enter relocation areas; | Section II Part M III.A SOG 21 III.C SOG 21 Att 1 | |
| J.14.d.iii | Methods to provide exposure and contamination control to those authorized to enter relocation areas; and | Section II Part M III.A SOG 21 III.C SOG 21 Appendix H | |
| J.14.d. iv | Establishment of monitoring and decontamination stations at points of egress in the buffer zone around relocation areas. | Section II Part M III.A SOG 21 III.C SOG 21 Appendix H | |
| J.14.e. i | Methods for monitoring and decontamination of individuals who are being relocated from areas not previously evacuated. | Section II Part M III.A Section II Part K IV.G Section II Part K Enc. 6 V SOG 3b | |
| J.14.f. i | Physical and economic assistance for those who are relocated; and | Section II Part M II.F SOG 21 III.B SOG 21 Appendix I | |
| J.14.f. ii | Provisions for physical, economic, and financial assistance of individuals being relocated. | Section II Part M II.F SOG 21 III.B SOG 21 Appendix I | |
| K.2.i | (Or reference) The occupational dose limits in accordance with the regulation applicable to their organization; | Section II Part J Enc. 7 G | |

V-15 REV. 37

| K.2.ii | The individual(s), by title/position, who can authorize radiation doses in excess of occupational limits; and | Section II Part K IV.B Section II Part J IV.C Section II Part J Enc. 7 G Section II Part K V. B | |
|-----------|---|--|--|
| K.2.iii | Processes for authorizing and documenting personnel to exceed occupational dose limits. | Section II Part J IV.C | |
| K.2.b. i | Emergency worker dose limits; | Section II Part J Enc. 7 Table 2-2 | |
| K.2.b. ii | Process for when emergency worker dose limits are reached and subsequently exceeded; | Section II Part J Enc. 7 G | |
| K.2.b.iii | Authorization and documentation processes for authorizing emergency workers to exceed dose limits, including exceeding limits identified in current Federal guidance; | Section II Part J IV.C | |
| K.2.b. iv | Briefing and documentation processes for communicating risks involved for incurring excessive dose; and | Section II Part J Enc. 7 G | |
| K.2.b. v | Any special conditions requiring additional limitations. | Section II Part J Enc. 7 G | |
| K.3.i | Types and quantities of dosimeters (and dosimeter chargers, when applicable) available per location and the number of emergency workers requiring dosimetry devices; | Section II Part H Enc. 3 | |
| K.3.ii | Dosimetry storage locations; | Section II Part H Enc. 3 | |
| K.3.iii | Process for distributing dosimeters to all emergency workers; | Section II Part K III.A | |
| K.3.iv | Exposure control methods for emergency workers, including exposure from inhalation; | Section II Part K II.A Section II Part K II. D | |
| K.3.v | Process for reading DRDs and any early reading of PRDs; and | Section II Part K V.A Section II Part K Enc. 5 | |
| K.3.vi | Specific dosimetry instructions, including record keeping of dosimeter readings and return of dosimeters. | Section II Part K V.A Section II Part K Enc. 5 | |
| K.3.a. i | Designated time intervals for reading DRDs; | Section II Part K V.C | |
| K.3.a. ii | The method for emergency workers to record and report DRD readings; | Section II Part K V.C Section II Part K Enc. 1 | |
| K.3.a.iii | The methods for obtaining and recording dose readings from emergency workers; | Section II Part K V.C Section II Part K Enc. 1 | |
| K.3.a. iv | The method for maintaining dose records for emergency workers; and | Section II Part K V.A Section II Part K V.C | |
| K.3.a. v | Appropriate reporting if administrative limits have been reached or exceeded. | Section II Part K V.B SOGs – Dosimeter Briefings | |
| K.4.i | A description of facilities for monitoring and decontaminating emergency workers, equipment, and vehicles; | Section II Part K Enc. 6 SOG 3b Att. 7 | |

V-16 REV. 37

| K.4.ii | A description of facilities for monitoring and decontaminating general public, personal possessions, and vehicles; | Section II Part K Enc. 6 SOG 3b Att. 7 | |
|----------|--|--|--|
| K.4.iii | Locations of monitoring and decontamination facilities (facilities for the public should be located outside the plume EPZ); | Section II Part K Enc. 2 | |
| K.4.iv | Number of people needed to perform monitoring and decontamination operations; | SOG 3b | |
| K.4.v | Survey instruments (i.e., specific appropriate equipment and sensitivity, including radiation type) used to monitor emergency workers, equipment, and vehicles; | Section II Part K IV.A SOG 3b | |
| K.4.vi | Other supplies and equipment needed for monitoring and decontamination; | Section II Part H Enc. 7 | |
| K.4.vii | Methods for controlling the spread of contamination at the emergency worker and general public monitoring facilities; | Section II Part K II.E SOG 3b Att. 7 SOG 3b Att. 6 A.8 | |
| K.4.viii | The process for handling contaminated waste collection, handling, and storage; | Section II Part K II. E | |
| K.4.ix | Radioactive contamination levels that will trigger decontamination procedures, expressed in applicable units; | Section II Part K V. E | |
| K.4.x | The process for re-monitoring individuals, equipment, vehicles, and personal possessions, and recording the results; and | SOG 3b Att. 4 IV.I-N SOG 3b Att. 4 VII.O-R | |
| K.4.xi | Criteria for sending individuals with fixed contamination for medical attention. | SOG 3b Att. 4 III.E.4 SOG 3b Att. 4 IV. N | |
| L.1.i | A list of primary and backup hospitals/medical facilities to treat potentially contaminated, injured, and/or exposed individuals; | Section II Part L II.A & B | |
| L.1.ii | Individual facility capabilities to evaluate radiation exposure and uptake, including the number of radiologically trained medical personnel and support staff; | Section II Part L II.A, B, & D | |
| L.1.iii | A description of hospital/medical facility and support service capabilities to treat potentially contaminated, injured, and/or exposed individuals; and | Section II Part L II.A & B | |
| L.1.iv | A description of dosimetry procedures, including record-keeping and final receipt for processing. | Section II Part L III SOG 23 Appendix B, C & D | |
| L.3.i | Supplemental lists of additional hospitals/medical facilities capable of providing medical support for contaminated, injured individuals. The list includes any special radiological capabilities. | Section II Part L II.C | |
| L.4.i | The individual(s), by title/position, responsible for determining an appropriate hospital/medical facility and the determination process; | Section II Part A II.Q.2.b | |
| | | | |

V-17 REV. 37

| L.4.ii | Means of transporting individuals; | Section II Part L IV.A Section II Part A II.Q.1. b | |
|-----------|---|---|--|
| L.4.iii | How to request additional emergency medical transport services; | Section II Part L IV. B | |
| L.4.iv | Process for maintaining communications between the transport crew and hospital/medical facility staff; | Section II Part F VII | |
| L.4.v | Specifics of radiological monitoring and contamination control measures during transport; | Section II Part L IV.C | |
| L.4.vi | Decontamination techniques, including trigger/action levels; and | Section II Part L III SOG 23 Section III | |
| L.4.vii | Dosimetry for the transport crew. | Section II Part K III.A SOG 22a Att. 5 | |
| M.1.i | Planned recovery efforts, including a list of recovery- specific actions and organizations responsible for carrying them out; | Section II Part M III.C | |
| M.1.ii | The process for public reentry into restricted areas; ¹⁸ | Section II Part M III.A SOG 21 III.C | |
| M.1.iii | The process for establishing restricted areas; and | Section II Part M III.A SOG 21 III.A | |
| M.1.iv | The process for establishing re-occupancy decisions. | Section II Part M III.A SOG 21 III.D | |
| M.1.b. i | The process for authorizing reentry, including the individual(s), by title/position, authorized to grant access into a restricted area; | Section II Part M III.A SOG 21 III.C | |
| M.1.b. ii | The evaluation criteria/method for approving reentry requests; | Section II Part M III.A SOG 21 III.C | |
| M.1.b.iii | The access control process for reentry, including the authorization verification method by access control/check point officials; | SOG 21 III.C SOG 21 App. B, C, & D | |
| M.1.b. iv | Provisions for exposure control of those authorized reentry; | Section II Part M III.A SOG 21 III.C SOG 21 App. C SOG 21 Att. 1 | |
| M.1.b. v | Contamination control practices within a restricted area; and | Section II Part M III.A SOG 21 III.C SOG 21 App. C SOG 21 Att. 1 | |
| M.1.b.vi | Methods and resources for monitoring and decontamination of individuals exiting a restricted area. | Section II Part M III.A SOG 21 III.C SOG 3b | |
| M.4.i | The process for initiating recovery actions; | Section II Part M II | |
| M.4.ii | Provisions for continuity during transfer of responsibility from the emergency phase to the recovery phase; | Section II Part M II | |

V-18 REV. 37

| M.4.iii | Changes that may take place in the organizational structure, to include the chain of command; and | Section II Part M II | |
|-----------|---|---|--|
| M.4.iv | The means to keep all involved response organizations informed of the recovery efforts. | Section II Part M II.E.5 | |
| M.5.i | Criteria for relaxing protective actions and allowing for public return; | Section II Part M II.B.4 Section II Part M III.B | |
| M.5.ii | The process for allowing public return into a previously restricted area; and | Section II Part M III.A SOG 21 III.D | |
| M.5.iii | A process for establishing priorities in restoring vital services and facilities to areas where return is permitted. | Section II Part M III.A SOG 21 III.D | |
| M.6.i | The appropriate local, state, tribal or Federal organization(s) responsible for cleanup operations; and | Section II Part M III.C.1 State determination Licensee responsibility in OH | |
| M.6.ii | Resources that may be needed to conduct cleanup efforts. | Section II Part M III.C.1 Licensee responsibility in OH | |
| M.7.i | The process for developing and modifying sampling plans; | NA – State Function | |
| M.7.ii | Identification of laboratories to process samples; and | NA – State Function | |
| M.7.iii | A description of each identified laboratory's sampling capability and capacity. | NA – State Function | |
| M.8.i | The agencies responsible for, and involved in, long-term dose assessment activities post-incident; and | Section II Part M II.B.4 State Responsibility | |
| M.8.ii | The method for periodically conducting radiological assessments of public exposure, including estimation of the health impacts. | NA – State Function | |
| N.1.i | Exercises are conducted in accordance with NRC and FEMA regulations and guidance. | Section II Part N II. F | |
| N.1.a. i | The process to critique and evaluate exercises and drills utilizes FEMA REP's assessment methodology. | Section II Part N II.E Section II Part N IV. A | |
| N.1.b. i | A description of the process for tracking identified findings and any associated corrective actions from identification through resolution. | Section II Part N IV. B | |
| N.2.i | All major elements of plans/procedures are tested at the minimum frequency specified. | Section II Part N II. G | |
| N.2.a. i | Capabilities are exercised at least biennially in response to a plume exposure pathway scenario; and | Section II Part N Enc. 3 | |
| N.2.a. ii | Exercise scenarios include a radioactive release of such a magnitude that it drives accomplishment of the exercise objectives. | Section II Part N II. D | |
| N.2.b. i | Capabilities are exercised at least once every eight years in response to an ingestion exposure pathway scenario; | Section II Part N II.D & G Section II Part N Enc. 3 | |

V-19 REV. 37

| N.2.b. ii | The numbers and types of personnel participating in an ingestion exposure pathway exercise will be sufficient for demonstrating capabilities required by the plans/procedures; and | Section II Part N II. F | |
|----------------|---|---|--|
| N.2.b.iii | OROs within the 50-mile ingestion exposure pathway EPZ that are not part of the full participation ingestion exercise with the state, participate in an ingestion TTX or other ingestion pathway training activity at least once during each eight-year exercise cycle. | NA – State Function | |
| N.3.i | Scenarios for exercises are varied from exercise to exercise to provide opportunity for appropriate capabilities to be demonstrated; and | Section II Part N II. D | |
| N.3.ii | All exercise scenario elements are utilized during each eight-year exercise cycle. | Section II Part N II.D & G | |
| N.3.a. i | The HAB scenario element is utilized at least once during each eight-year exercise cycle; and | Section II Part N II.D & G | |
| N.3.a. ii | The HAB scenario element is not combined with the no/minimal radiological release scenario in consecutive exercises at a single site. | Section II Part N II.D & G | |
| N.3.b. i | A rapid escalation scenario element is utilized at least once during each eight-year exercise cycle. | Section II Part N II.D & G | |
| N.3.c. i | A no/minimal radioactive material release scenario element is utilized only once every eight-year exercise cycle and is optional for state, local, and tribal governments. | Section II Part N II.D & G | |
| N.3. c.1.i | ORO participation is optional for a no/minimal release scenario. | NA – County will support the Licensee on all drills | |
| N.3. c.2.i | The planning process will account for capabilities and activities that may not have the opportunity to be evaluated under the no/minimal radiological release scenario elements; and | Section II Part N II. D | |
| N.3. c.2.ii | Consideration is given to alternative demonstration and evaluation venues. | Section II Part N III.E | |
| N.3.d. i | A resource integration element is utilized once during each eight-year exercise cycle; and | Section II Part N III.B | |
| N.3.d. ii | This scenario element may be combined with other scenario elements. | Section II Part N III.B | |
| N.4.i | All major elements of plans/procedures are tested at the minimum frequency specified. | Section II Part N II. G | |
| N.4.b. i | Annual medical services drills are conducted annually at each medical facility identified in the emergency plan. | Section II Part N III.B | |
| N.4.c. i | Laboratory drills are conducted biennially. | NA – State Function | |
| N.4.d. i | Environmental monitoring drills are conducted annually. | Section II Part N III.C State Function | |

V-20 REV. 37

| N.4.e. i | Ingestion pathway drills are conducted biennially; and | Section II Part N II.G Section II Part N III.D | |
|-----------|--|--|--|
| N.4.e. ii | Participants include any OROs that have roles/responsibilities for the ingestion pathway and/or post-plume phase activities. | Section II Part N III.D | |
| N.4.f. i | Communications drills between all applicable emergency response organizations within the plume and ingestion exposure pathway EPZs are conducted at the frequencies determined in evaluation criterion F.3; and | Section II Part N III.A | |
| N.4.f. ii | A message content check is included in all communications drills. | Section II Part N III.A.4 | |
| O.1.i | The organization(s) or individual(s) responsible for ensuring training requirements are met, including a description of their responsibilities; | Section II Part A II.A Section II Part O II.A Section II Part O IV | |
| O.1.ii | Provisions to ensure personnel with an operational role receive appropriate training; | Section II Part O II. A | |
| O.1.iii | A description of training programs, including scope, time intervals at which training will be offered, and organization(s) that will provide training assistance; | Section II Part O VI Section II Part O Enc. 1 | |
| O.1.iv | Identification of mutual aid organizations and applicable arrangements for offering or receiving training; | Section II Part O V.C | |
| O.1.v | Provisions for initial training; | Section II Part O VI. G | |
| O.1.vi | Provisions for at least annual retraining; | Section II Part O VI. G | |
| O.1.vii | Provisions for just-in-time training; and | Section II Part O VI.G.4 | |
| O.1.viii | Documentation of attendance for training. | Section II Part O VI. G2 | |
| P.1.i | The individual(s), by title/position, that require training because of their planning responsibilities; and | Section II Part P IV.A Section II Part P VI. A | |
| P.1.ii | A description of the initial and recurrent training program for the identified individuals. | Section II Part P VI. A | |
| P.2.i | The individual(s), by title/position, with the overall authority and responsibility for radiological emergency response planning. | Section II Part P IV.A Section II Part A II.A.1.c | |
| P.3.i | The individual(s), by title/position, responsible for developing, maintaining, reviewing, updating, and distributing emergency plans/procedures, as well as coordinating plans/procedures with other response organizations. | Section II Part P V.A.1 Section II Part A II.A.1.c | |
| P.4.i | A description of the process for reviewing annually, and updating as necessary, the emergency plan, implementing procedures, maps, charts, and agreements; | Section II Part P V.A.1 Section II Part A II.A.1.c | |
| P.4.ii | A method to indicate where and when the most recent plans/procedures changes were made; | Section II Part P V.A.4 Detailed Record of Changes | |
| P.4.iii | A method to indicate how plan/procedure changes are retained and historical context preserved; | Record of Changes | |
| | | | |

V-21 REV. 37

| P.4.iv | The process for correcting identified findings and plan issues; and | Section II Part P V.A.1 |
|---------|---|--|
| P.4.v | Acknowledgment/documentation that plans/procedures and agreements have been reviewed for accuracy and completeness of information, and when appropriate, changes have been made within the last year. | Section II Part P V.A.4 Detailed Record of Changes Certification |
| P.5.i | A list of the organizations and individuals, by title/position, who are to receive the updated plans/procedures; | Section II Part P Enc. 1 |
| P.5.ii | The process for distributing the latest plans/procedures to appropriate organizations and individuals; and | Section II Part P V.A.1 & 2 |
| P.5.iii | A process to verify that updated plan/procedures have been received. | Section II Part P V.A.2 |
| P.6.i | A list of annexes, appendices, and supporting plans; and | Section VI Table of Contents |
| P.6.ii | Originating agency for each listed annex, appendix, and support plan. | Section VI |
| P.7.i | A list of all implementing procedures associated with the emergency plan; and | Section VI |
| P.7.ii | Identification of which section(s) of the plan are implemented by each procedure. | Section VI |
| P.8.i | A table of contents; and | Table of Contents |
| P.8.ii | A cross-reference between the plans/procedures and the NUREG-0654/FEMA-REP-1, Rev. 2 evaluation criteria. | Section V |
| P.10.i | The process for reviewing and updating contact information. | Section II Part F II.B Section II Part P V.A.3 |

V-22 REV. 37

SECTION VI - SUPPORTING DOCUMENTS

I. SUPPORTING PROCEDURES – All from CCEMA

| Sta | andard Operating Guideline | SOG related to this Section of RERP | Planning Standard Cross Reference NOT detailed in RERP |
|----------------------------|------------------------------|--|--|
| SOG-1. County EOC | | II-A, II-C, II-D, II-E, II-F, II-G, II-H, II-J, II-K, II-L, II-M | A.3.i; C.3.iv; J.11.b.ii; |
| | Annex 1 - Notification | II-A, II-E, II-F, II-H | F.1. c. i; F.1.c. ii |
| | Annex 2 - EOC Activation | II-A, II-C, II-E, II-F, II-H | E.1.a. ii |
| | Annex 3 - Decision-Making | II-A, II-G, II-J, II-K | J.11.i; J.11.iii; J.11. g. i; J.11.g.ii; |
| | Annex 4 - Public Alert | II-A, II-C, II-D, II-F, II-G, II-J | E.2.ii; E.2.iii(b); E.2.iv; E.4.ii |
| SOG-2. P | ublic Information EOC | II-A, II-G, II-J | G.2.iii; G.2.iv; G.3.iii; G.3. a. i; G.4.ii |
| SOG-3. F | ire Services/ESF-4 | II-A, II-C, II-E, II-F, II-H, II-K | NA |
| | a. Route Alerting | II-A, II-C, II-E, II-F, II-J, II-K, II-M | E.2.iv |
| | b. Monitoring and Decon | II-A, II-C, II-F, II-H, II-J, II-K, II-G | J.13.i-v; J.14.ei; K.4; M.1.b.vi |
| SOG-4. L | aw Enforcement TCP/ACP | II-A, II-C, II-E, II-F, II-J, II-K | J.11.c.iii; J.11.e.i; J.11.f.i-iii |
| | a. TACP Officer Checklist | II-A, II-C, II-E, II-F, II-J, II-K | J.11.e.i; J.11.e.iv; J.11.e.v |
| | b. TACP Supervisor | II-A, II-C, II-E, II-F, II-J, II-K | J.11.e. i; J.11.e.vi |
| SOG-5. H | lealth/Medical EOC | II-A, II-C, II-H, II-J, II-K, II-L | E.2.ii; J.11.i-iii |
| SOG-6. H | lighway Services EOC | II-A, II-C, II-H, II-J, II-K | J.11.c.iii; J.11.f. i |
| SOG-7. S | chool Services EOC | II-A, II-C, II-E, II-F, II-G, II-H, II- J, II-K | J.11.d.iv; J.11.g.iii |
| SOG-8. Jo | ob and Family Services EOC | II-A, II-H, II-J, II-K | NA |
| SOG-9. R | ted Cross Care Center | II-A, II-H, II-J, II-K | NA |
| | a. Red Cross Shelter | II-A, II-H, II-J, II-K | NA |
| | b.ARC / HD Reception. Center | II-A, II-H, II-J, II-K | NA |
| | Radiological Officer EOC | II-A, II-H, II-I, II-J, II-K, II-M, II-O | J.11.b.iv |
| SOG-11. | Agricultural Services EOC | II-A, II-J, II-E | NA |
| SOG-12. | Communications | II-A, II-F | NA |
| SOG-13. Message Center EOC | | II-A, II-C, II-H, II-J, II-M | NA |
| SOG-14. Security EOC | | II-A, II-H | NA |
| SOG-15. | | | |
| | a. Bus Drivers | II-A, II-C, II-E, II-F, II-H, II-J, II-K | NA |
| | b. Transportation Supervisor | II-A, II-C, II-E, II-F, II-H, II-J, II-K | NA |
| SOG-16. | Special Facility Operations | II-A, II-C, II-E, II-F, II-H, II-J, II-K | NA |

VI-1 REV. 37

SECTION VI - SUPPORTING DOCUMENTS

| a. Special Facility Worksheet | II-A, II-C, II-E, II-F, II-H, II-J, II- | NA |
|---|--|--------------------------------|
| | K | |
| chcc. Calcutta Health Care Center | II-A, II-C, II-E, II-F, II-H, II-J, II- | NA |
| | K | |
| orch. The Orchards | II-A, II-C, II-E, II-F, II-H, II-J, II- | NA |
| | K | |
| vlyok. Valley Oaks | II-A, II-C, II-E, II-F, II-H, II-J, II- | NA |
| | K | |
| SOG-17. Support Radiological Functions | II-A, II-C, II-E, II-F, II-H, II-J, II- | NA |
| | K | |
| SOG-18. Operations Officer EOC | II-A, II-C, II-E, II-F, II-H, II-J, II- | NA |
| | M | |
| SOG-19. Emergency Alert System EOC | II-A, II-D, II-E, II-H, II-J, II-M | NA |
| SOG-20. Transportation Staging Officer | II-A, II-C, II-E, II-F, II-H, II-J, II- | NA |
| | K | |
| SOG-21. Recovery Reentry Return | II-L | J.12.iii, vi,viii; J.14.a-d,f; |
| Reoccupancy EOC | | M.1.ii,iii,iv; M.1.b all; |
| | | M.5.ii,iii |
| SOG-22. Emergency Medical Services EOC | II-A, II-C, II-E, II-H, II-J, II-K, II- | NA |
| | L, II-M | |
| a. Emergency Medical Services | II-A, II-C, II-E, II-H, II-J, II-K, II- | L.4.vii |
| Field | L, II-M | |
| SOG-23. Hospital MS-1 | II-C, II-E, II-F, II-H, II-J, II-L, II-O | L.1.iv; L.4.vi |
| SOG-24 to 30 (schools) there is no SOG 26 | II-C, II-D, II-H, II-J, II-K, II-O | J.11.g.iii |
| SOG-31 CERT | II-A, II-C, II-E, II-F, II-H, II-J, II- | NA |
| | K | |

I. SUPPORTING DOCUMENTS

- A. U.S. Nuclear Regulatory Commission and Federal Emergency Management Agency. <u>Criteria for Preparation and Evaluation of Radiological Emergency Response Plans and Preparedness in Support of Nuclear Power Plants</u>, <u>NUREG-0654/FEMA-REP-1</u>, <u>Revision 2</u>, <u>December 2019</u>.
- B. <u>U.S. Code of Federal Regulations</u> Title 10, Part 50, Appendix E; Title 44, Part 350, Appendix E.
- C. <u>Emergency Action Level Guidelines for Nuclear Power Plants</u> (NUREG-0610)
- D. FEMA Program Manual December 2023.
- E. Ohio Revised Code; State of Ohio.
- F. The Ohio Radiological Emergency Preparedness Plan or equivalent.
- G. Beaver Valley Power Station Emergency Preparedness Plan, Volumes I and II.
- H. West Virginia Emergency Response Plan.
- I. Hancock County Emergency Response Plan.
- J. Pennsylvania Emergency Response Plan.
- K. Beaver County Emergency Response Plan.
- L. State of Ohio Emergency Operations Plan.
- M. Columbiana County Emergency Operations Plan.
- N. American Red Cross Emergency Response Plan.
- O. Salem Regional Medical Center Procedure
- P. East Liverpool City Hospital Procedure

VI-2 REV. 37

SECTION VI - SUPPORTING DOCUMENTS

- Q. Nursing Home Procedures
- R. EPA-400R-92-001and EPA-400/R-17/001, PAGs
- S. Weirton Medical Center

VI-3 REV. 37